Committee and Public Meeting Notes



### **MEETING NOTES**

**East Fallowfield Township** 

Project: Open Space, Recreation & Project Environmental Resources Plan No.: 23002.10

Update

**East Fallowfield Township** 

.. Building

Location: 2264 Strasburg Rd,

East Fallowfield, PA 19320

Meeting Date/

05/22/2023 7:30-9:30 PM

Time:

Re: Committee Meeting #1

Issue Date:

07/28/2023

### ATTENDEES:

Scott Swichar, East Fallowfield Township

Peter Simone, Simone Collins (SC)

Pankaj Jobanputra, SC

Michelle Armour, SC

Kate Clark, Chester County Planning Commission

(Please see attached sign-in sheet)

### **MEETING SUMMARY:**

### **PRESENTATION**

Pete Simone (PS), Michelle Armour (MA) and Pankaj Jobanputra of Simone Collins (SC) led the group through a brief presentation which included the following elements:

- Introductions of Project Team and Experience
- The Importance of Planning for Current Needs and Future Growth
- Project Schedule and Scope
- Public Participation

- Committee Meetings, Public Meetings, Focus Group Meetings, Key Person Interviews, Web-Based Public Opinion Survey, WikiMap
- Existing Data and Plans
- Site Photo Tour

### **NOTES:**

- Nina Pietro resident to be added to Steering Committee.
- Brainstorming
  - Committee Member (CM): Fact The existing master plan for the other half of East Fallowfield Township (EFT) Park includes fields. I like this plan. Someone suggested that we need a tot lot.
  - CM: Fact/Question On the Comprehensive Plan, there were proposed connections to the Chester Valley Trail (CVT). I thought CVT was in Exton?
    - Peter Simone (PS): It's planned to go into town; into Coatesville.
    - Kate Clark (KC): Plans are to connect to existing terminus of the CVT all the way across the County, we have plans on website, individual municipalities are listed.
    - PS: If we connect to the train station, we will connect to the CVT as well.
  - CM: Comment When I attended this month's Township meeting, my understanding that this plan is about trails. What you (SC) presented was a very broad plan, quite overwhelming; went from something narrow to something broad. Narrow down concepts, goals. My understanding was something very narrow, now something very broad.
  - PS: SC will help you figure out where you're going, maybe we will send out scope to everyone; it is very broad. SC will be very efficient. This plan is to be a blueprint for the future.
  - CM: Comment In the Flats in Coatesville, there has been discussion for years about the Velodrome (bicycle destination).
    - PS: I have read that it is moving forward; seemed like it was almost definite.
    - CM: Will it be open to the public?
    - PS: We are working on a plan in Upper Macungie where the Trexler Velodrome is located. If it happens, will it be good?
    - Kate Collar (KC): At the County level, we received a land development plan for it.

- PS: Seems like a real project. The one in Trexlertown can be used by the public at certain times.
- CM: Goal Would like to see all open space in the Township clearly labeled, regardless of use.
- CM: Comment Concerned about passive improvements; do not have a large budget for maintenance
  - PS: We try to be conscious of maintenance money; there is a balance. Passive Open Space costs less to maintain. For example, the Beagle Club site likely has many invasive plants which are not of high value.
- CM: Thinking about preserves, like White Clay Creek.
- CM (Park and Rec Chair): Goal Would like to see improvements to EFT Park – pond dredging, ADA access, trails improvements (steep trails).
  - PS: We specifically ask about the park on survey.
- CM: Question Do we have an idea of how many people use the park?
   Should that be looked into?
  - PS: We could get volunteers to do counts; depending upon weather, there will be different numbers.
  - Scott Swichar (SS): We look at the parking lot to do counts. When we see the lot is full, the question comes up; do we need more parking?
  - PS: Other thing that will affect this is if you create additional facilities, like a dog park, which can increase usage. Let's use existing resources well. We will benchmark other communities with comparable populations and socioeconomic data; we will compare EFT to these other communities' parks and open space systems. There are also published standards for active recreation. These will give you a "temperature" as to how EFT is doing. There are no standards for passive recreation. We will work with the Committee and the Township to see what other people are doing.
- PS noted that in Solebury Township, Bucks County, 39% of the land is preserved from development.
- CM: Question Solebury has preserved their land as is?
  - PS: Yes, this requires having money, because you're getting tax break and not developing land. West Bradford floated a bond issue for \$26 million to purchase the old hospital site for open space.

- CM: Question Do police have clickers that tell you how many people drive on road? Maybe have that?
  - CM: Question Years ago, they did road surveys; do they still do that?
  - PS: Nowadays they will do a traffic impact study. Traffic grows a little bit every year, and the pandemic changed many things; if you have an office-type job you are likely working from home. My guess is that nothing we propose will radically increase traffic. Let's say you have some active sports fields; you may have a peak on a Saturday.
- o CM: Fact Downingtown dog park is often packed.
- CM: Fact/Question You (SC) mentioned "maintain". Caln Township has an open space management plan. Will you give recommendations to maintain what we will do? Can the Township adopt what Caln has and tailor it for use here?
  - PS: Depending on the facility, maintenance varies. Many communities, like Kenneth Square, have a recreation authority; they've taken over maintenance. Every community does it differently.
  - SS: Fact Public Works maintains parks.
  - PS: The Township will probably need to bring in seasonal labor. SC can give you ballparks for maintenance costs. Maybe you want to separate numbers. Many communities go to a percentage of Earned Income Tax (EIT) to help fund parks and rec. Not a perfect formula. We will come up with a list of priorities and how to fund it moving forward.
- CM: Comment I do not think you have the police property on the list of Township properties.
  - PS: Yes, we will add that; it might make sense to consolidate.
- CM: Question Does the Township maintain the open space that it has now?
  - PS: Not much is happening on the Goosetown Road property.
     There likely are invasive plants, spotted lantern flies, deer, etc.
- CM: Fact Deer are a problem in this Township. If you want natural areas to have high ecological health, you need to do management.
  - CM: Concept At some point, maybe culling them is a strategy.
- o PS: Does the Committee have ideas as to where connections might be?

- CM: Fact We are poorly connected. We designed a connector from the east to the west side of the park, with a bridge and paved trails. It was very expensive.
- CM: Question Understanding park paths better what about bike paths? Is there a cost to the Township?
  - PS: Yes, there is a trade-off. Do you want a connection and want it to be maintained, or keep a natural trail? The number one issue is safety; trails need to be designed to standards so they are safe.
- CM: Question How do you make a bike trail on Route 82?
  - PS: We will give you examples; a "Trails 101." Depending on how much right-of-way is available, you can have an improved shoulder, then bike lane, then protected bike lane. Cyclists are permitted on all roads except limited access highways and motorists need to give them 4 feet of clearance.
- CM: Fact We have a train station on the border of EFT and Caln;
   Thorndale Station. What was the rationale of creating a trail connection to Coatesville?
  - PS: Whoever did the master plan probably saw Route 82 as a direct route, but we will look at Thorndale.
  - CM: Comment Think Ott chose Coatesville maybe because it is an Amtrak station.
  - PS: You have residential neighborhoods where some may go to Caln and others use Amtrak.
- CM: Question Will people have facilities to charge e-bikes?
  - PS: We are planning for the future, and things will change. Our office is in Norristown, and the connection from the Schuylkill River Trail to the Chester Valley Trail was recently completed across the street from our office. We see continuous growth on the trail. The trail from Valley Forge National Historic Park to Philadelphia took 25 years. We (the U.S.) are in the infancy of bike trail planning; Europe is decades ahead.
  - CM: Comment In Europe, the cities and towns are much more accommodating to bicycles.
  - PS: We are bike trail advocates. The points you brought up about safety are important now.

- CM: Partners Modena and Caln should be partners. The West Chester Road open space site butts up to Caln. There is a development there, and the road ends going toward the junction with us at Eagleston Blvd.
  - PS: We did the transportation plan for Caln.
  - CM: Partners Put in all neighbors as partners.
- PS: The Comprehensive Plan is a big document; in that goes this Recreation Plan, this is part of the Comprehensive Plan.
- CM: Fact Being consistent with Landscapes3 is important. The Brandywine Greenway followed the trail shown on the Official Map.
  - KC: The Brandywine Conservancy did a plan.
  - PS: Brandywine Greenway Plan is a visionary plan. The "rub" comes in when you have to acquire hundreds of easements. If we can make something safe on the Creek along the brownfield site, it would be a great recreational addition.
- CM: Fact The proposed Misty Loop Trail goes near an exceptional value stream; there are some areas of high value.
  - PS: Trails come in all types. If an area has high ecological value, not every trail will be paved; some can be earthen paths. Not every trail can be made ADA accessible. The facility needs to be designed to fit the environment.
- CM: Partners PECO, DCNR, Chester County Natural Lands Trust should be partners.
- PS: If the Beagle Club property were preserved as open space, a conservation easement could be placed on it. Natural Lands Trust is an expert at this.
- CM: Fact There's a 99-year lease on Equivine Farm, on Strasburg.
  - PS: We will look at it.
- CM: Fact Goosetown Rd property has restrictions on use: (gazebo/parking only).
- Brainstorming Cards
  - Goals
    - Master Plan
  - Facts
    - West Chester Road is a short-cut
    - Existing Master Plan for EFT Park
    - Future Velodrome destination

- Police Property
- Deer hits on West Chester Road

### o Concepts

- Comprehensive Plan proposed connection to Chester Valley Trail
- All open space clearly labeled
- Passive recreation/low maintenance
- Preserves
- EFT Park: ADA-accessible playground
- EFT Park: Pond renovation
- EFT Park: Walkway improvements
- EFT Park: More parking
- EFT Park: Police car/traffic counter
- Take traffic impacts into consideration
- Open Space Management Plan
- Deer culling
- Connectors needed
- EFT Park: DCNR grant bridge and paved trails
- Trail improvements cost \$
- Safe bike routes (ex. Route 82)
- Thorndale train station on border w/ Caln
- E-Bike facilities (and security)
- Coatesville train station (Amtrak)
- Brandywine Conservancy Trail Plan
- Misty Loop Trail as low-impact foot path
- Misty Loop Trail runs along high value stream
- Equivine Farm

### Partners

- Caln Township
- Modena Borough
- All neighbors
- DCNR

- Natural Lands Trust
- PECO (partnership grant)
- Next Steps:
  - Upcoming Meetings
    - Committee Meeting #2: Wednesday, June 14, 2023 @ 7:00-9:00PM
    - Public Meeting #1: Monday, June 26, 2023 @ 7:00-9:00PM
  - Committee (to-do)
    - Review draft survey and provide additional feedback via email by Monday, June 5. (Survey will go "live" on June 26)
  - Simone Collins (to-do)

muleu Amor

- Continue project mapping
- Continue to review existing plans and reports
- Refine Web-Based Opinion Survey
- Finalize WikiMapping site

This report represents the Professional's summation of the proceedings and is not a transcript. Unless written notice of any correction or clarification is received by the Professional within ten days of issue, the report shall be considered factually correct and shall become part of the official project record.

Sincerely,

Michelle Armour SIMONE COLLINS, INC.

LANDSCAPE ARCHITECTURE

# Open Space, Recreation & Environmental Resources Plan Update Committee Meeting #1 - May 22, 2023, 7:30 p.m. East Fallowfield Township

	0		
Committee		Role	Email
Wilson T. Lambert	nbert	Chairman Board of Supervisors	wlambert@eastfallowfield.org
Mike Domboski	ıski	Chairman Planning Commission	mike.domboski@comcast.net
Dickin Son Teri Dickerson	N Sen	Chairman Park & Recreation Committee	tad411@comcast.net
Tanner Burns		Member of Environmental Advisory Committee	tannerburns1011@gmail.com
Jeanne Berlin	_	Member of Environmental Advisory Committee	berlinx5@gmail.com; berlinx5@comcast.net
X Brian Carling			brian.carling@jacobs.com
☐ Jen Hewczuk		Office Assistant	jen.hewczuk@gmail.com
John Hewczuk	¥	Police Officer	jhewczuk@eastfallowfield.org
X Joe Mento			mjm67bd@aol.com
John Welson	Nelson	Supriver	inielson & costellatidhon

Simone Collins Landscape Architecture • 119 East Lafayette Street • Norristown, Pennsylvania 19401 • 610 239 7601



### MEETING NOTES

East Fallowfield Township

Open Space, Recreation & Project Project: 23002.10 **Environmental Resources Plan** No.:

**Update** 

**East Fallowfield Township** 

Building

Location: 2264 Strasburg Rd,

East Fallowfield, PA 19320

Meeting

Date/ Time:

06/14/2023

7:00-9:00 PM

**Committee Meeting #2** Re:

Issue

07/28/2023 Date:

### ATTENDEES:

Scott Swichar, East Fallowfield Township

Peter Simone, Simone Collins (SC)

Pankaj Jobanputra, SC

Michelle Armour, SC

Kate Clark, Chester County Planning Commission

(Please see attached sign-in sheet)

### **MEETING SUMMARY:**

### **PRESENTATION**

Pete Simone (PS), Michelle Armour (MA) and Pankaj Jobanputra (PJ) of Simone Collins (SC) led the group through a brief presentation which included the following elements:

- Introduction
- Project Scope & Schedule
- Mission Statement, Goals & Objectives
- Review of Committee Meeting 1 Brainstorming

- Demographics
- Relevant Planning Documents
- Zoning & SALDO
- Connectivity 101
- Inventory & Analysis
- Analysis Next Steps
- Next Steps

### **NOTES:**

- Nina: Is the proposed Misty Loop Trail part of an existing home development?
  - o SC: Portions of the proposed trail run through existing HOA lands.
- Nina: What are the plans for the elementary school site?
  - o PJ: We will talk with the school district about their future plans.
  - o Nina: Can we attend?
  - PS: No; it will be an informal meeting. Also, we do not want to overwhelm them with a large group at the meeting. We will share notes from the meeting with the Committee.

### Mission Statement

- o PS: This draft mission statement is a suggestion a starting point.
- O Committee Member (CM): The statement does not say anything about acquiring more open space.
- PS: It also does not exclude acquisition. Usually, a mission statement is very broad so that it can include many things, and the goals and objectives are more specific as to how to accomplish the broader mission.
- Joe: Are cultural/historic resources within the scope of this study?
  - o PJ: Yes.
  - PS: It is included in the mapping of Township inventory. These resources are important in retaining the culture and character of the Township. The inventory from the County was very complete.
  - o Joe: Trailheads could be located at the sites of historic resources.
  - o PJ: And there could be an historic marker placed at the trailheads.

### Newlinville Village

- o Nina: Where is Newlinville Village?
  - Comment: The north of the Township, at Rte. 82 and Newlinville Rd.
- Comment: The existing Master Plan for Newlinville Village makes recommendations which include speed controls and buffers.
- Mike: The goal of the Newlinville Master Plan was walkability. A major restriction is that Rte. 82 is a state road. We are putting in traffic calming measures and stormwater management in the area.
- o Nina: Do residents want more walkability in Newlinville?
  - Mike: Yes; it is not currently safe. There are row homes on Rte. 82. A bus stop is at Rte. 82 and Madison St./Charles St. north of Newlinville. Technically, there is no street parking allowed, but people do. Community comments have been that they want improvements but do not want anyone to come there for example, we suggested a food establishment to attract visitors, and the community said no. They expressed a desire for sidewalks, traffic calming, and maybe a flagpole.
- Nina: That area has a very steep hill; I do not know how they will navigate there.
- Scott: The official map asks for a trail along Rte. 82, but there is challenging topography. There is a paper street there - did you (SC) see the paper street? It is easy to miss.
- o PS: Yes, it is very steep, and the topography is difficult to navigate.

### Brandywine Greenway (Brandywine Conservancy)

- PS: The plan is very aspirational, and I imagine many paths developed will likely be footpaths; is that how the County views this plan?
- Kate: Yes, it is a high-level plan. Improvements need to go into engineering/feasibility and will be based on context.
- PS: The Conservancy looked at simple trails along creeks these will require multiple easements. This will take many years if it goes forward.
- Wilson: After looking at the mission statement, thinking about acquiring access to open space, and then considering what SC presented the Brandywine Conservancy has said that the public should have access to the lands that are deeded as open space. There is a lot of open space in East Fallowfield, but it is in land trusts. The Conservancy says public should have access, which can provide opportunity for economic benefits these things need to be in line with the mission statement. So, it needs to be written into the deeds that land be provided as an easement for public access. Otherwise, what is the purpose?

- O PS: Sometimes land is put into conservancy, typically with public access. Another type is an access where the property owner gets a tax benefit in exchange for not developing the land. These lands with no public access can provide other benefits: stormwater management, habitat, etc. There are different types of protection. The Township's governing body needs to decide what might happen. For example, a property owner may not want public access in the south of the Township, maybe this makes sense, in other locations, maybe not.
  - We have worked with access easements written by attorneys that have no relationship to what is happening on the land. If you have an easement come before you, I suggest you have an engineer, planner, or landscape architect make sure the easement makes sense in relationship to the land. Wilson's point is a good one. The situation can vary based on the easement and who is holding it.
- Nina: What is the definition of stormwater management? Is it topography? Or is
  it the municipality making sure that areas where stormwater collects on
  roadways because of clogged grates are addressed, which will have an impact of
  safety on County roads?
  - O PS: In the context of this study —When the Township goes through the land development process, it is mandated that no more water should leave the developed site than did before the development. In this case, the municipality needs a 5-year plan to improve stormwater quality. In the past, stormwater basins were typically used. Now, we need to infiltrate stormwater into the ground.

    SC can help the Township meet EPA-mandated Municipal Separate Storm Sewer System (MS4) requirements by suggesting locations for best management practices (BMPs). The Township cannot get grant money for meeting MS4 alone, but you can get funds for park improvements. When developing a park and the required stormwater management BMPs for the site, the BMPs can be oversized to meet the greater stormwater management needs in the Township. In other words, you can get funding for parks and simultaneously save money on meeting MS4 requirements.
- Nina: What is SALDO?
  - PJ: SALDO stands for Subdivision and Land Development Ordinance.
- Nina: Regarding sharrows what is the marking on the road on the right side of the presentation slide? When on the road, I would like to see a symbol that indicates bicycles clearly.
  - PS: The road marking on the slide is a symbol indicating a bicycle. The symbol can vary. A clear symbol can be chosen by the Township.
- Question: Who sets speed limits?

- PS: It varies, depending on ownership.
- o Route 82 is a state route, so in this case the state sets the speed limit.
- Mike: The Township has an historic register, which may be more up to date. One of the properties shown on the map in the presentation is new.
  - PS: Thank you for pointing this out. SC will find the Township's historic register.
  - Kate: Yes, the Chester County Historic Atlas is an ongoing project, which was started decades ago, and continues to be updated. The Township information is likely more current.
- Comment: The proposed trail along the powerline property is out.
  - o PS: Yes, it seems so, per PECO's new restrictions.

### Advertising the Plan and Public Participation

- Question: Are you relying on the Committee to disseminate flyers (vs. the Township)?
  - Scott: The Township has posted to the Township's website and in local businesses.
- O Question: How about sending out mailers?
  - PS: Mailers are a good idea.
  - Nina: I received a mailed ad for concerts at the park. It would be good to send mailed ads for this plan – it would reach more people. Primarily, this Township is residents 60 years and older, so having something tangible to put on the fridge would be helpful. Would the Township consider doing this?
  - Scott: The challenge is the cost of sending out mailers.
- Comment: How about bringing handouts to the concert in the park tomorrow?
  - Comment: I have some printed and ready.
- Comment: Making announcements at the concert before the bands go on would be a great way to spread info.
  - Comment: The Township could offer a door prize free raffle ticket for filling out survey.
- Comment: Advertise on the bulletin board on the roadway it gets a lot of attention.
- Question: Does the Township have a list of HOA contacts?

- Scott: It has been difficult because they change frequently. When we do contact them, it is hit or miss on whether we receive a response. We have posted in Facebook groups as well.
- Question: Public Opinion Survey Is it legitimate to pre-print and hand it out at concerts?
  - PS: We can do both hand out a postcard with the QR code for people to fill out the survey online or, if more comfortable, have a paper survey to be input manually into the survey website to be compared alongside online submissions.

### • Public Meeting 1 Preparation

- Comment: I suggest you have a microphone because, while the Committee is a small group, the acoustics may not be as good with more people. Attendees will need to be able to hear. Also, visibility – can you use a pointer?
  - PS: We cannot use a pointer with the TV screen projector only.
  - Scott: We were talking about having the meeting outdoors, in the parking lot here.
  - PS: We can do that, or we could make it work indoors.

### **Next Steps:**

- Upcoming Meetings
  - Public Meeting #1: Monday, June 26, 2023 @ 7:00-9:00PM
  - Committee Meeting #3: Thursday, September 7, 2023 @ 7:00-9:00PM

### Committee

- Public Meetings Schedule Flyer distribute digital and printed copies
- Online Public Participation Postcard distribute digital and printed copies (Public Opinion Survey and Wikimap QR codes)
- Share and collect printed copies/submissions for the Public Opinion Survey.

### Simone Collins

- Continue analysis
  - Preliminary connections
  - Walking radius mapping
  - Community and industry (NRPA) benchmarking
  - Administration/maintenance policies review

- Recreational programming review
- o Finalize and make Survey and WikiMap live (6/26/23)

This report represents the Professional's summation of the proceedings and is not a transcript. Unless written notice of any correction or clarification is received by the Professional within ten days of issue, the report shall be considered factually correct and shall become part of the official project record.

Sincerely,

Michelle Armour

SIMONE COLLINS, INC.

LANDSCAPE ARCHITECTURE

mufen Amor

East Fallowfield Township Open Space, Recreation &	East Fallowfield Township Open Space, Recreation & Environmental Resources Plan Update	ss Plan Update
Committee Meeting #2	Committee Meeting #2 - June 14, 2023, 7:00 p.m.	
Committee	Role	Email
Wilson T. Lambert	Chairman Board of Supervisors	wlambert@eastfallowfield.org
Mike Domboski	Chairman Planning Commission	mike.domboski@comcast.net
Teri Dickinson	Chairman Park & Recreation Committee	tad411@comcast.net
Tanner Burns	Member of Environmental Advisory Committee	tannerburns1011@gmail.com
🖊 Jeanne Berlin	Member of Environmental Advisory Committee	berlinx5@comcast.net
Brian Carling	Township Resident	brian.carling@jacobs.com
☐ Jen Hewczuk	Office Assistant	jen.hewczuk@gmail.com
John Hewczuk	Police Officer	jhewczuk@eastfallowfield.org
Joe Mento	Township Resident	mjm67bd@aol.com
Katja "Kat" DiRado	Township Supervisor	kdirado@eastfallowfield.org
John Nielsen	Township Supervisor	jnielsen@eastfallowfield.org
☑ Nina Petro	Township Resident	npetro07@comcast.net
🖄 Kate Clark	Senior Community Planner, CCPC	kclark@chesco.org



### **MEETING NOTES**

**East Fallowfield Township** 

Project: Open Space, Recreation & Project Environmental Resources Plan No.: 23002.10

**Update** 

**East Fallowfield Township** 

Location: Building

2264 Strasburg Rd,

East Fallowfield, PA 19320

Meeting

Date/

06/26/2023 7:00-9:00 PM

Time:

Re: Public Meeting #1

Issue

Date: **07/28/2023** 

### ATTENDEES:

Scott Swichar, East Fallowfield Township

Denise Verderosa, East Fallowfield Township

Peter Simone, Simone Collins (SC)

Pankaj Jobanputra, SC

Michelle Armour, SC

Pat Stasio, CPRP (Certified Park and Recreation Professional) (subconsultant)

Kate Clark, Chester County Planning Commission

(Please see attached sign-in sheet)

### **MEETING SUMMARY:**

### **PRESENTATION**

Pete Simone (PS), Michelle Armour (MA) and Pankaj Jobanputra of Simone Collins (SC) and Pat Stasio, CPRP, led the group through a brief presentation which included the following elements:

- Open Space Committee
- Project Team & Experience

- Why Plan?
- Project Schedule and Scope
- Township Demographics
- Existing Data
- Return on Environment
- Township Tour
- Parks and Open Space Map
- Brainstorming
- Next Steps

### **NOTES:**

- Comment: The population projection shows 28% is that accurate?
  - Peter Simone (PS): That is data from DVRPC, not by SC, from the Delaware Valley Regional Planning Commission (DVRPC). We find that it is pretty close.
- Comment: The Return on Environment (ROE) study mentioned increased property values from walking trails I think a walking trail through my property would decrease its value.
  - O PS: What about walking trails near or outside of your property? We find that trails are the most controversial topic; I can think of only one project that we have done where there was no controversy. There are all kinds of trails: walking trails, trails on rights-of-way, sidewalks. This Township is not in a regional location, so you will get local people walking the trails here; it is not going to be regional.
- Comment: Regarding East Fallowfield Community Park: I have traveled a lot, I
  like the concept where there are a lot of trees, also colonnades (lines of trees).
  Strasburg has long areas of long grass; there could be trees here. I also would
  like fountains or a water feature; a few in different areas might be liked by
  people.
  - PS: Trees also have environmental benefits; you can add trees back to the landscape. They also reduce the effects of heat.
- Comment: Wo would pay for all this?
  - O PS: Funding can come from several places. As we get into the plan, we will document sources there is Township money, as well as sources for grants: DCNR, DCED, Federal and State sources. Our firm writes grants for clients; we got Chadds Ford \$3.5 million to build a trail. The funds are available for public recreation, and if your Township does not apply for

them, they will go somewhere else. We suggest to the Township that, if you are going to spend money, get it matched with a grant and double your money. Someone once paid for East Fallowfield Community Park – was that a good decision? Not for our firm to decide – this is up to the community.

- Comment: One main concern: I came down to the park and first saw the pond, I thought, "This is nice. Kids can enjoy fishing." But over the years, this pond has gone from 6 feet of water to 2 feet it needs to be dredged. I contacted a company to provide a proposal. It is of utmost importance to have this pond available for youth. As far as funding, there's federal and state grants, and private grants like AFTCO (American Fishing Tackle Company), BASS (Bass Anglers Sportsman Society), sporting organizations that like to contribute as well.
- Comment: Can you do anything with easements?
  - PS: Our understanding is that when owners have an easement, they get a tax benefit in exchange for a promise not to develop the land. I do not believe any in the Township have granted public access, but we will ask.
- Comment: The brownfield site is very nice. Can anything be done with it?
  - PS: We think you can do something with it. We think it is covered and could have recreational use on top; we are investigating. We think it has great potential because it is a beautiful spot.
- Comment: I would prefer wood or mulch or gravel trails.
  - PS: Sometimes this approach is right; but to make them ADA accessible, as we propose trails, we have to balance those needs.
- Comment: Think it would be great if we put in more bike trails and coordinate with other municipalities to create longer trails.
  - PS: We will look at what your neighbors are doing. The challenges here are that, generally, cyclists who use Strava are experienced, and we want to accommodate inexperienced users, as well.
- Comment: What impact does designating a road as a trail have on the road?
  - o PS: Generally, if there is a biker on road, it is the motorists' responsibility to give them 4 feet of clearance when passing. The first method would be "Sharrows" (share the road). Then, if the road is wide enough, you may have an improved shoulder. The next step up would be a bike lane with a painted line. This is the progression and, if we design trails, they need to be based on safety standards.
  - Comment: My road (Misty Patch Rd) is used as a bike route I see 10-20 bikers at a time. If this proposed Misty Patch Loop trail is put in, how would that impact this road?

- O PS: I think the Misty Patch Loop trail was meant to be walking trail; we will look at it. The proposed trail loop has HOA lands around it, and it can be difficult to get HOAs to allow use of their land. A lot of this area is beautiful and heavily wooded, so it probably would not change anything; maybe some signage would be added to alert motorists to be careful.
- Comment: Youth organizations as partners, like AAU (Amateur Athletic Union). We do not have little league or other leagues kids go everywhere but here.
  - PS: We will talk to local sports groups.
- Comment: As far as concepts are concerned, one park put in exercise equipment, checkerboard; could something like this be put into Community Park? Also, disc golf.
  - o PS: Disc golf players are very dedicated.
- Comment: It would be great if we had pickleball courts.
  - PS: A major concern with pickleball is noise; we would have to locate courts away from residences.
- Comment: Designated places for bird watching some spots could be more private for just that. We have 2 parcels that are not being used, so maybe they could be for that.
  - Comment: On that comment about bird watching, I was involved with the construction of Poole Wildlife Sanctuary. There are bird blinds set up, and they are very effective.
- Comment: As far as partners, there are a lot of breweries. They do nature stuff; maybe we could have a beer named for East Fallowfield, and the money could go to the park.
  - PS: Breweries and other local businesses could be listed as potential partners.
- Comment: More expansion of facilities in Community Park, working from the master plan.
  - PS: The master plan was never fully implemented; we will see what could be added. The Township has been trying to improve access across the bridges in the park.
- Comment: A small, natural amphitheater with a stage; we have slopes where people could sit.
  - o SS: Concerts are currently held on the silo base.
- Comment: Would like to focus on Dennis Run waterways. It originates at the pond north of the police station, travels through East Fallowfield Park, then onto the east side of Buck Run Road Farm, crosses under Strasburg Rd, then

goes east under Youngsburg Rd, travels north of Beck Rd, then goes onto Beagle property, then goes into Modena, then into West Branch. I would like for the Township to own easements or land all along the creek. I also would like Township ordinance for protection of riparian buffer zones along Dennis Run. I would like to have ordinance for preservation of old pristine forest. At the Beagle Club, a year or two back, they timbered out pristine forest; that property also borders Modena. I would also like for the Township to acquire the Beagle Club and old Beck Farm to create a nature center.

- o PS: We will look at Township ordinances to see if they can be improved.
- Comment: I think one challenge for the committee and public is that we have isolated possibilities; how can we interconnect these in some fashion? Anything that makes modular sense, and which takes advantage of ROWs?
  - PS: Connecting the new Township building and school site to the park should be easy. What about the Beagle Club? Along Dennis Run could make sense, but easements would have to be purchased. There is always negotiation for easements.
- Comment: HOAs clustered in the eastern quadrant there is already opportunity here, with a mass of people that need to be served. On West Chester Rd, the latest development is Ridge Crest; you interconnect to Brinton Station development and get people opportunities to get to Thorndale train station.
  - PS: This is a possibility, if you can make easements public and connect from one HOA to another – there is a process of education that needs to happen.
- Comment: W. Chester Rd Caln has Hills of Thorndale Woods in the land development (LD) process.
- Comment: There is an access road between Brook Crossing and Branford Village. Also, there are flat areas in the park that could be used for pickleball or tennis courts and a pool, also walking paths. The access road ends before you get to walking path retaining wall there.
  - Comment: You can hike around there.
  - o PS: Maybe part of phase 2 of the park master plan.
- Comment: The East Fallowfield website needs to be updated.
  - o PS: We will get the maps and presentation up on the website.
- Comment: I would like someone to look into how Sadsbury acquired Sadsbury Preserve. Maybe Natural Lands owns it. For parking, off of Old Wilmington Rd is an area where you can park your car. Also, I do not like mechanical or motorized trails, want to maintain the rural character of the Township as much as possible.

- PS: Conservancies can also be partners.
- Comment: I know there is an equestrian community, and we have talked about the non-motorized biking community; what about ATVs? Some are enthusiastic about it.
  - PS: The ATV community is unique; you probably do not have areas that are appropriate, unless it is private land.
- Comment: The piece of land we own above Modena, on Goosetown Rd There
  is a house for sale there, and 2 houses in front on Mortonville Rd. Also, if we
  can get access to Mortonville, we can access the brownfield site along the
  Creek. If you can connect the forested area to the brownfield, you can get
  canoe access.
- Comment: Regarding the Goosetown Rd. property In steep areas, you see mountain bikes.
  - PS: The site is probably not big enough for mountain bikes; you need parking. This might be a place for bird watching. It will be difficult to use this site without making any changes.
- Comment: Parkesburg Train Station is close right off Strasburg Rd. The line goes to NYC (same line as Coatesville Station).
- Comment: It might be beneficial to advertise that the opinion survey is open until February
  - o Comment: We should post the link on Facebook as well.
  - Scott Swichar: To SC please send the link and QR codes.

### **Brainstorming:**

- Facts:
  - O Who pays for this?
  - Bicyclists ride Misty Patch Rd.
  - No Little League/sports leagues in EFT
  - o Concerts at Community Park are held on the silo base by the upper field.
  - W. Chester Rd. property Caln Twp has the Hills of Thorndale Woods land development in process
  - Parkesburg train station is close (connection to NYC)
  - Area breweries do nature-related events
  - Trees have been removed from pristine forest
  - Existing access in-between Brook Crossing and Bradford Village
- Concepts:

- Trails do not add value
- More trees (colonnades)
- o Fountains in Community Park
- Meditative, peaceful park
- Maintenance of pond
  - Pond funding:
    - Federal
    - State PFBC (PA Fish and Boat Commission)
    - Private BASS, AFTCO
    - Various fishing equipment manufacturers and tourney sponsors
- Mulch/woodchip trails
- Use of the brownfield site
- Public access to land easements
- Bike trails coordinate with other Townships
- Recreation for seniors
- Exercise equipment at park
- Checkerboards
- o Disc golf
- Pickleball
- Bird watching designated space
- Bird blinds
- Area breweries beer named after East Fallowfield proceeds to Community Park
- o Expansion of facilities from the East Fallowfield Park Master Plan
- Natural amphitheater
- Dennis Run acquire land/easements
- Improve ordinance for buffer/riparian zone protections along Dennis Run
- Improved protections for pristine forest
- o Acquire Beagle Club and Old Beck Farm to create a nature center
- HOA land as an opportunity to connect between communities (and to train station in Thorndale)

- Make connections between destinations
- PickleballI/tennis/pool at Community Park
- Mountain biking facilities in steep topography? (Re: Goosetown Rd parcel)
- Provide Park access through access road between Brook Crossing and Bradford Village (to discourage people from cutting through residents' back yards)
- Sadsbury Preserve how was it acquired?
- Maintain the passive/rural atmosphere of the Township
- ATV facilities (is there a desire for them?)
- Acquire the three properties currently for sale adjacent to the Goosetown Rd property to provide access into the site
- Connect the Goosetown Rd property to the Brownfield canoe trail opportunity

### Partners:

- Sports organizations
- Youth organizations
- o Conservancies
- o Federal
- State
- Private
- Fishing equipment manufacturers / tourney sponsors

### **Next Steps:**

- Upcoming Meetings
  - o Public Meeting #2: Thursday, September 28th, 2023 @ 7:00-9:00PM
  - o Public Meeting #3: Thursday, February 29th, 2024 @ 7:00-9:00PM
  - o Public Meeting #4: Thursday, May 30<sup>th</sup>, 2024 @ 7:00-9:00PM

### Attendees

 Please take and share the **Opinion Survey** with friends and organizations:



https://grco.de/EastFallowfieldRecPlan-Survey

 Please provide feedback on the WikiMap and share with friends and organizations:



### https://grco.de/EastFallowfieldRecPlan-Wikimap

- Simone Collins
  - Continue analysis
    - Preliminary connections
    - Walking radius mapping
    - Community and industry (NRPA) benchmarking
    - Administration/maintenance policies review
    - Recreational programming review

This report represents the Professional's summation of the proceedings and is not a transcript. Unless written notice of any correction or clarification is received by the Professional within ten days of issue, the report shall be considered factually correct and shall become part of the official project record.

Sincerely,

Michelle Armour SIMONE COLLINS, INC. LANDSCAPE ARCHITECTURE

East Fallowfield Township Open Space, Recreation & Environmental Resources Plan Update Public Meeting #1 - June 26, 2023, 7:00 p.m.	Email	END SIM	Scott		(CR)	9 Dickinson	Mc Every	_/			1/2/ x	000	1101	Joski				ins Landscape Architecture • 119 East Lafayette Street • Norristown, Pennsylvania 19401 • 610 239 7601
East Fallowfield Township Open Space, Recreation & Envir Public Meeting #1 - June 26, 20	Name	PS =	Sharon Seott	MIKE CAHIO	Kate Cloud (CCPC)	Teni & Jerry Dickinson	Clare Small Mc Evoy	Top McCosmick	Mina Petro	Jan Moss	1) Brien Verling	Stroa Coseabiog	Wicholas Taylor	Miles Dombeski				Simone Collins Landscape Architecture • 1



# SIMONE COLLINS ANDSCAPE

119 EAST LAFAYETTE STREET NORRISTOWN, PA 19401 PHONE: 610.239.7601 FAX: 610.239.7606 W W W . S I M O N E C O L I N S . C O M

# **MEETING NOTES**

East Fallowfield Township Open

Space, Recreation & Project:

Environmental Resources Plan

Update

Project

23002.10

No.:

East Fallowfield Township

Building

2264 Strasburg Rd,

East Fallowfield, PA 19320

Meeting Date/

09/07/2023 7:00-9:00 PM

Time:

Committee Meeting #3 Re:

Issue Date:

10/30/2023

### ATTENDEES:

Location:

Scott Swichar, East Fallowfield Township

Peter Simone, Simone Collins (SC)

Pankaj Jobanputra, SC

Michelle Armour, SC

Kate Clark, Chester County Planning Commission

(Please see attached sign-in sheet)

### MEETING SUMMARY:

### **PRESENTATION**

Pete Simone (PS), Michelle Armour (MA) and Pankaj Jobanputra (PJ) of Simone Collins (SC) led the group through a brief presentation which included the following elements:

- Introduction
- Mission Statement, Goals & Objectives Draft
- Public Participation Update
- Benchmarking
- Park Service Areas / Gaps

- Potential Open Space & Rec Expansion / Acquisition
- Conceptual Trail Connections
- Review of Master Plan for Community Park
- Next Steps

### **NOTES:**

### Public Participation; Public Opinion Survey Results; Community Benchmarking

- Committee Member (CM): The parcels adjacent to the Goosetown Rd. parcel have been sold.
- CM: Where is Old Beck Farm?
  - o Simone Collins (SC): Adjacent to the Beagle Club? SC to confirm.
- CM: It is surprising to see that such a large portion of survey respondents are residents of 0-5 years.
- CM: Kerr Park has active recreation sports fields, etc.
- CM: HOA trails vs. public trails do people (the public) use trails on HOA land? Are they policed? Are HOAs amenable to trail connections?
  - o SC: Typically, not amenable, but it is our due diligence to ask.
- CM: Are the people moving into the Township younger?
  - o SC: SC to analyze the survey results to break down the demographics.
- CM: Are we, as the committee, along with township officials, to be careful planners to provide for the needs for the future population of the township?
  - SC: Yes. SC will provide information and recommendations, but the committee will make recommendations to the Board of Supervisors who make the final decisions.
- CM: Do you have unit pricing on sports fields and courts?
  - SC: We can provide that information but would advise not considering costs at this point.
     The reason for creating this plan is to use it as a basis for applying for grants.
- CM: Did you look at the Ray Ott plans for Community Park?
  - o SC: Yes, we will get to that (in presentation).

### Park Service Areas/Gaps; Potential Open Space & Rec Expansion/Acquisition

- CM: Why is the bottom half of the Township considered "low need" (per the DCNR 10-minute Walk Access map)?
  - SC: The DCNR tool takes into account factors other than literal distance from parks and recreation facilities, such as population density and distance via walkable routes.
- CM: Regarding the park service gaps the one in the northeast along West Chester Rd is so small, it seems almost pointless.
  - SC: Possible for SC to remove that one.
- CM: On the map indicating possible open space parcels for acquisition/conservation, if there are duplicate open space properties from official map, it may take wind out of the sails.
  - o SC: SC to mark which parcels came from the official map.
- CM: What criteria do you use to determine suitability for possible acquisition?
  - We will go over that shortly (in presentation).
- CM: The open space criteria does not take into account the fact that the brownfield is a brownfield.

- SC: This is true. However, many parks have been placed over capped brownfields. SC to continue attempts to obtain more information on the brownfield site.
- CM: Are most of the criteria based on topography?
  - SC: Not just topography size, proximity to communities, etc.
- CM: There was not much controversy over parcels marked on the official map; more so on proposed locations for pumping stations.
- CM: Doesn't the presence of prime agricultural soil preclude development of a site?
  - PS: Not necessarily. For example, in the process of park development, DCNR will ask if there
    are prime agricultural soils present on site; this does not exclude the ability to develop. Also,
    if there is a situation in the future where the soil is needed for agricultural use, park
    improvements are often relatively easily reverted to this use.

### **Conceptual Trail Connections**

- CM: Do e-bikes need to be registered?
  - SC: e-bikes do not need to be registered
- CM: Is it worth talking to PECO about trails no?
  - SC: Correct, they have reversed policies (and are not allowing trail development under their lines). (UPDATE: There is a new process for applicants to follow to develop trails along PECO rights-of-way.)
- SC: Regarding bike/pedestrian improvements along Strasburg Rd. likely, the best we can hope for is that the Township can work with PennDOT to widen the shoulders. PennDOT can do this through its "betterment program". Road condition would likely not be appropriate for children or inexperienced cyclists to ride bicycles.
- SC: For Route 82, a side path would be the ideal solution, parallel to the road. This would require acquisition of additional right-of-way.
- CM: For on-road bike trails, is there a required speed limit?
  - SC: Not necessarily; if the Township wanted to pursue this on Strasburg Rd., it may be possible to have signs – "Bikes may use full lane"
- CM: Can roads be closed at certain times for bicycling?
  - SC: Sometimes they can be; for example, MLK Drive in Philadelphia is closed to vehicular traffic on the weekends.
- SC: For the rail trail concept, there may be 30 property owners who would need to provide an easement.
- CM: If sharrows are used, does there have to be painted lanes?
  - o SC: Not a dedicated lane; it is a symbol painted in the lane of traffic.
- SC: Some of the trail routes on this map will likely be eliminated as we go along in this process.
- CM: Do HOAs have to take care of sidewalks?
  - o CM: Homeowners must maintain them. Sometimes, when there are sidewalks in common areas, the HOA will just hire a company to do all sidewalks in the development.
- SC: For on-road routes, we will be within existing easements; it is a complex process that takes time.
- CM: When you improve the shoulder, you will have to do both sides.
  - PS: In a perfect world, yes, you would do both sides. If there is a situation where there is only room to widen the road on one side, the roadway may be realigned to create a wider shoulder on both sides.

- CM: Is it a law that bicyclists must travel in the direction of traffic?
  - o SC: Yes.
- CM: There is a housing development in Caln near W. Chester Pike; that would be a great connection.
  - PS: It is much easier to put trails in during development vs. after. The Township, or SC (as the consultant) can talk to the Township Manager in Caln about it. SC to follow up with East Fallowfield Township regarding this matter.
- SC: We also show a bike route along Youngsburg Rd. Also, we will also extend a green off-road trail line on the trail map along 82 into Coatesville (to indicate an off-road route). **SC to make edits to the plan.**

### East Fallowfield Township Community Park Master Plan

- CM: (In Community Park) there is an overflow parking lot currently a gravel lot.
- CM: Regarding the large stones between the open play field walking loop and Buck Run Rd. those rocks are pretty recent; is that for stormwater management (SWM)?
  - SC/Scott Swichar: Unsure. SC to follow up.
- CM: People take grass clippings and branches and throw them down by the paved ditch (along the gravel access road between Brook Crossing and Branford Village). Also, the path gets pretty wet.
- CM: I do not know what our consensus would be for clearing trees along western edge of Community Park (to develop park facilities in that location per the Park Master Plan).
  - SC: Remember that this plan was done 20 years ago. There is probably more forest there now than at the time, but we should focus on other facilities. If you want to pursue facilities (such as a tennis court, pickleball, playground, etc.), this is the best place to do it since the Township controls it. You might lose trees, but you can also plant them. Also, stormwater regulations are more stringent than they were at the time of the Park Master Plan.
  - CM: In a previous Township meeting, someone was questioned on the development of their property, regarding how many trees they were taking down and planning to replace, and whether these would be indigenous species.
  - o SC: The Township can decide to follow these standards or waive them.
  - o CM: That area of the woods is relatively new growth and consists mostly of scrub trees.
  - SC: If you are not going to put in additional facilities that the community desires here, where will you put them? Keep an open mind as to what you want to see implemented.
- SC: Frisbee golf could be a possible recreational activity in the meadow; it is very popular and low maintenance. This could go along the meadow and into the woods. Another possibility for this area is a dog park.
- Scott Swichar: The bridge to connect the 2 parts of Community Park needs to be handicapped accessible.
  - CM: The previous Park and Rec Board got a grant for the bridge, however, the high construction costs has stalled the project.
- SC: This park can be more developed with facilities that can serve the community.
- CM: The police building could become a pub or meeting house.
- CM: The building used to be a Pen and Ink Club (there is a book of pen and ink drawings that illustrates historic pubs in the area they ran all along Strasburg Road).
- SC: At the police station, there is a parking lot; you are accessing an existing space. This is a sustainable way to introduce something new; maybe you have some other type of activity there.

- SC: At public meeting, SC will just propose these as ideas to develop the plan and get some reactions from the public.
- SC: In the meadow, maybe we incorporate a pollinator garden with a great mix of natives. We can also show a trail along the road near the meadow on the trails plan; this would be a paved side path that parallels the road. **SC to incorporate suggestions.**
- CM: Is a rugby field smaller than football? There (used to be) a rugby team in the Township.
  - o SC: Believe it is larger than a football field. **SC to confirm.**
- SC: **SC to send the committee this presentation**; please give us your comments. We will present something similar at the public meeting. These are suggestions, food for thought. SC will show the plan and how it can be adapted to accommodate desired facilities. **SC to draw the master plan more succinctly**.

### General Comments/Questions

- CM: Regarding the presentation/mapping graphics from where we are sitting, I cannot see any landmarks. Maybe make the maps larger. Also, may I suggest using a laser pointer?
  - SC: SC to use "zoomed in" plans and images and call out landmarks on the map with labels to orient participants for the public meeting presentation.
- CM: Project your voices please.
  - o SC: SC to bring a speaker and microphones to the public meeting.

### Next Steps:

- Upcoming Meetings
  - o Public Meeting #2: Thursday, September 28, 2023 @ 7:00-9:00PM
  - o Committee Meeting #4: Thursday, October 26, 2023 @ 7:00-9:00PM
- Committee
  - o Provide feedback to SC on items in the Committee Meeting #3 presentation.
  - o Public Meetings Schedule Flyer distribute digital and printed copies
  - o Online Public Participation Postcard distribute digital and printed copies (Public Opinion Survey and Wikimap QR codes)
  - o Share and collect printed copies/submissions for the Public Opinion Survey.
- Simone Collins
  - o Continue analysis
    - Administration/maintenance policies review
    - Recreational programming review
    - Refine Trails Plan
    - Prepare for next Public Meeting
    - Conduct Focus Group Meetings

This report represents the Professional's summation of the proceedings and is not a transcript. Unless written notice of any correction or clarification is received by the Professional within ten days of issue, the report shall be considered factually correct and shall become part of the official project record.

Sincerely,

Michelle Armour

SIMONE COLLINS, INC.

LANDSCAPE ARCHITECTURE

## wlambert@eastfallowfield.org jhewczuk@eastfallowfield.org tannerburns1011@gmail.com mike.domboski@comcast.net kdirado@eastfallowfield.org j.mccormick318@verizon.ne inielsen@eastfallowfield.org brian.carling@jacobs.com jen.hewczuk@gmail.com npetro07@comcast.net Open Space, Recreation & Environmental Resources Plan Update berlinx5@comcast.net tad411@comcast.net mjm67bd@aol.com kclark@chesco.org Email Member of Environmental Advisory Committee Member of Environmental Advisory Committee Committee Meeting #3 - September 7, 2023, 7:00 p.m. Chairman Park & Recreation Committee Senior Community Planner, CCPC Chairman Planning Commission Chairman Board of Supervisors Historical Commission **Township Supervisor Township Supervisor Township Resident Township Resident Township Resident** Office Assistant Police Officer East Fallowfield Township Role Katja "Kat" DiRado Wilson T. Lambert Mike Domboski Joe McCormick John Hewczuk Teri Dickinson Jeanne Berlin **Tanner Burns** Jen Hewczuk John Nielsen Brian Carling Nina Petro Joe Mento Kate Clark Committee $\geq$ X 7



# SIMONE COLLINS LANDSCAPE ARCHITECTURE

119 EAST LAFAYETTE STREET NORRISTOWN, PA 19401 PHONE: 610.239.7601 FAX: 610.239.7606 W W W . S I M O N E C O L I N S . C O M

# **MEETING NOTES**

East Fallowfield Township Open

Project: Space, Recreation & Project Environmental Resources Plan No.: 23002.10

Environmental Resources Plan Nupdate

East Fallowfield Township

Location:

Building

2264 Strasburg Rd,

Meeting
Date/
Time:

09/28/2023
7:00-9:00 PM

East Fallowfield, PA 19320

Re: Public Meeting #2 Issue Date: 10/30/2023

ATTENDEES:

Scott Swichar, East Fallowfield Township (EFT)

Denise Verderosa, EFT

Peter Simone, Simone Collins (SC)

Pankaj Jobanputra, SC

Michelle Armour, SC

Kate Clark, Chester County Planning Commission

(Please see attached sign-in sheet)

MEETING SUMMARY:

### **PRESENTATION**

Pete Simone (PS), Michelle Armour (MA) and Pankaj Jobanputra (PJ) of Simone Collins (SC) led the group through a brief presentation which included the following elements:

- Introduction
- Mission Statement, Goals & Objectives Draft
- Public Participation Update
- Benchmarking

- Parks, Open Space, Township & School District Map
- Park Service Areas / Gaps
- Potential Open Space & Rec Expansion / Acquisition
- Trails & Connectivity 101
- Conceptual Trail Connections
- Review of Township Community Park Master Plan
- Discussion
- Next Steps

#### **NOTES:**

- Comment: I like all the ideas. My concern is about bike trails; undesirables coming in from outside, security issues.
  - PS: That is often a concern. Crimes do happen on trails, but we don't find it to be higher than in the general community. Also, these connections are local trails – not regional.
  - o Comment: I was on bike trails everyday in Colorado when I was younger I loved them
  - o PS: We will explore more of the off-road trails.
- Question: Is this information posted online?
  - o PS: This presentation will be on website. Also feel free to call or email us at SC.
- Question: How many people have taken the survey?
  - o PS: About 270 that is pretty good for a community of this size. We find the web survey is a pretty good barometer.
- Question: Does the survey ask if people actually own property?
  - o PS: It asks if they live in the Township. There are not many apartments here, so my guess is that the majority of survey respondents are homeowners likely to reflect overall renters/homeowners ratio in census. Also, we want to give everyone an equal voice. Renters are not necessarily "transients". Also of note, DCNR funds are generated by property sales taxes.
  - o Comment: It sounds like easements are part of the long-term plan, and those are relevant to property owners, so I'm curious about the weight being given to people whose properties may be subject to an easement.
  - o PS: Easements involve a long and complicated process. Ex.: The Beagle Club property has been on the Township's official map as proposed open space since 2018, and nothing has happened yet. The Goosetown Road parcel was on the official map and the Township did buy that. It is a negotiated and long process. As years pass, different boards of supervisors may or may not have interest in pursuing recommendations of this plan.
- Question: What is your (SC's) role?

- o PS: We were hired by the Township to plan for things looking at the future of parks and open space. We will give our best advice based on experience and, frankly, sometimes governing bodies take our advice, sometimes not. It is a recommendation. This document will have no legal teeth; it will be a planning guide.
- Question: Is "greenway" a generic term, or is that specific to the Brandywine Conservancy?
  - o PS: It is a generic term. We need to look at your ordinances. For example, tree replacement ordinance we might look at that and make recommendations. These ordinances are especially important along waterways. Township residents have well water, yes? These ordinances protect water quality trees and other riparian vegetation help to clean and cool water. The Brandywine Greenway plan is a generational plan. Our recommendations may be more specifically about ordinances.
  - o Comment: I think our entire township is in the Conservancy's Greenway.
  - o PS: That is a broader plan; I am talking more specifics with protections.
- Question: Can you address acquiring of land?
  - o PS: People get concerned about eminent domain. It happens, but it is rare. No official wants to do it. But without it, you would not have schools, roads, etc., for the public good. Realistically, there are all kinds of scenarios. A municipality does not necessarily need an official map. A township can address a landowner and ask if they want to sell. What we are doing with the open space parcel map of potential expansion / acquisition is to address the deficiencies in the Township. By having parks near where people live, there can be close connections. If we identify 5-7 parcels, the Township might acquire one or two; it may be too expensive, or the property owner is not willing, etc. Here's an example of negotiations with parcels on the official map: if a parcel marked on the official map for future open space is proposed to become residential development by a developer, the Township can negotiate with the developer for more compact units and more open space, etc. There are cases where residential developers create trails/open space that are not taxpayer funded but are open to the public.
- Question: Will the plan have a priority of recommendations? For example, in the park service gaps map, the one to the south of Mortonville Road is not densely populated so would not seem to be a high priority.
  - o PS: There may not be priorities for specific parcels for acquisition; there will be more general recommendations in this regard. Other categories will have more specific priorities park amenities, etc. However, in terms of sites the brownfield site on Mortonville Road could be considered a high priority because of its high potential for use as open space/recreation (the only permitted use after remediation and monitoring is recreational).

- Question: Regarding bike trails and the Township's challenging topography, winding narrow roads, etc.; can we safely accommodate use for a growing population?
  - PS: E-bikes are starting to change things making topography easier to travel by bicycle.
  - o Question: What about all bicyclists?
  - o PS: PA state law requires a 4' passing distance. There may not be many options in much of the Township. For example, on Strasburg Road, there may be opportunities to increase the shoulder by a few feet to make it safer to ride, but there may be no room along other areas on Strasburg and other roads.
  - o Comment: Yes, the bridge on Strasburg is scary to ride.
  - o PS: We will winnow down the routes before the next round.
- Question: Is identifying funding mechanisms in your (SC's) scope?
  - o PS: We will make recommendations. Dept. of Conservation and Natural Resources (DCNR) gave over \$70 million in grant funding last year (more than a typical year). Dept. of Community and Economic Development (DCED), Chester County, and the National Fish and Wildlife Foundation (NFWF) are other sources of funding.
  - o Comment: Thinking less about grants and more about revenue stream. What are other municipalities doing? Tax for open space, transfer of deeds, etc.?
  - o PS: Here's an example. We're working in Upper Mount Bethel Township, they have a nature preserve and trail. They're small, but they have a fund for acquisition, development, and maintenance. They can match this money to grant funding.
  - PS: In another example, Upper Saucon had an earned income tax referendum failed at first, but was passed a few years later. The money goes into an open space fund.
  - o PS: Another good example is from where I live, in Westtown Township, where residents overwhelmingly voted in favor of a referendum to float a \$22 million bond to help purchase Crebilly Farm.

#### Next Steps:

- Upcoming Meetings
  - o Public Meeting #3: Thursday, February 29th, 2024 @ 7:00-9:00PM
  - o Public Meeting #4: Thursday, May  $30^{th}$ , 2024 @ 7:00-9:00PM
- Attendees
  - Please take and share the Opinion Survey with friends and organizations:



https://grco.de/EastFallowfieldRecPlan-Survey

o Please provide feedback on the **WikiMap** and share with friends and organizations:



#### https://grco.de/EastFallowfieldRecPlan-Wikimap

- Simone Collins
  - o Continue analysis
    - Continue analysis
    - Continue administration/maintenance/programming review
    - Refine Trails Plan
    - Conduct Focus Groups
    - Continue Key Person Interviews
    - Conduct upcoming Committee Meetings
    - Prepare for next Public Meeting

This report represents the Professional's summation of the proceedings and is not a transcript. Unless written notice of any correction or clarification is received by the Professional within ten days of issue, the report shall be considered factually correct and shall become part of the official project record.

Sincerely,

Michelle Armour SIMONE COLLINS, INC.



# SIMONE COLLINS LANDSCAPE ARCHITECTURE

119 EAST LAFAYETTE STREET NORRISTOWN, PA 19401 PHONE: 610.239.7601 FAX: 610.239.7606 W W W . S I M O N E C O L I N S . C O M

#### **MEETING NOTES**

East Fallowfield Township Open

Project: Space, Recreation & Project 23002.10

Environmental Resources Plan No.:

Update

East Fallowfield Township

Location:

Building

Date

Township

Meeting

Date

7.00 9.00 PM

2264 Strasburg Rd, Time: 7:00-9:00 PM
East Fallowfield, PA 19320

Re: Committee Meeting #4 Issue 04/30/2024

Re: 04/30/2022 Date:

#### ATTENDEES:

Scott Swichar, East Fallowfield Township

Peter Simone, Simone Collins (SC)

Pankaj Jobanputra, SC

Michelle Armour, SC

Kate Clark, Chester County Planning Commission

(Please see attached sign-in sheet)

#### MEETING SUMMARY:

#### **PRESENTATION**

Pete Simone (PS), Michelle Armour (MA) and Pankaj Jobanputra (PJ) of Simone Collins (SC) led the group through a brief presentation which included the following elements:

- Public Participation Update
- Potential Open Space & Recreation Expansion / Acquisition
- Revised Proposed Trail Connections
- Preliminary Administrative Analysis
- Preliminary Recommendations

- Discussion
- Next Steps

#### **NOTES:**

#### General Comments/Questions

- The team and committee discussed the preliminary recommendations.
- Committee members suggested edits for park improvements and facilities.

#### **Next Steps:**

- Upcoming Meetings
  - o Committee Meeting #5: Thursday, December 7, 2023 @ 7:00-9:00PM
  - o Public Meeting #3: Thursday, February 29, 2024 @ 7:00-9:00PM
- Committee
  - o Provide feedback to SC on items in the Committee Meeting #4 presentation.
  - o Public Meetings Schedule Flyer distribute digital copies
- Simone Collins
  - Refine preliminary recommendations

This report represents the Professional's summation of the proceedings and is not a transcript. Unless written notice of any correction or clarification is received by the Professional within ten days of issue, the report shall be considered factually correct and shall become part of the official project record.

Sincerely,

Michelle Armour

SIMONE COLLINS, INC.

# Open Space, Recreation & Environmental Resources Plan Update **East Fallowfield Township**

	•
2	3
	3
- 2	2
7.00	ı
-	4
C	)
	•
	k
~	7
-	
-	A
C	)
2002	1
23	•
a	2
90	I
200	ū
200	
Q	,
_	2
-	7
	1
No a	d
7	?
č	5
č	,
- October	,
4 - 0	י ר
#4 - Or	ב ב
T#	1
Meeting #4	THE GITTLE 11
T#	THE GITTLE 11

Committee	Role	Email
Wilson T. Lambert	Chairman Board of Supervisors	wlambert@eastfallowfield.org
Mike Domboski	Chairman Planning Commission	mike.domboski@comcast.net
Teri Dickinson	Chairman Park & Recreation Committee	tad411@comcast.net
☐ Tanner Burns	Member of Environmental Advisory Committee	tannerburns1011@gmail.com
X Jeanne Berlin	Member of Environmental Advisory Committee	berlinx5@comcast.net
X Brian Carling	Township Resident	brian.carling@jacobs.com
Jen Hewczuk	Office Assistant	jen.hewczuk@gmail.com
☐ John Hewczuk	Police Officer	jhewczuk@eastfallowfield.org
Joe Mento	Township Resident	mjm67bd@aol.com
Katja "Kat" DiRado	Township Supervisor	kdirado@eastfallowfield.org
U John Nielsen	Township Supervisor	jnielsen@eastfallowfield.org
☑ Nina Petro	Township Resident	npetro07@comcast.net
Kate Clark	Senior Community Planner, CCPC	kclark@chesco.org
Joe McCormick	Historical Commission	j.mccormick318@verizon.ne



#### **MEETING NOTES**

East Fallowfield Township Open

Space, Recreation & Project:

Environmental Resources Plan

Update

Project

No.:

23002.10

East Fallowfield Township

Building

2264 Strasburg Rd,

East Fallowfield, PA 19320

Meeting Date/

12/07/2023 7:00-9:00 PM

Time:

Re:

Committee Meeting #5

Issue Date:

12/14/2023

#### ATTENDEES:

Location:

Scott Swichar, East Fallowfield Township

Peter Simone, Simone Collins (SC)

Pankaj Jobanputra, SC

Michelle Armour, SC

(Please see attached sign-in sheet)

#### MEETING SUMMARY:

Pete Simone opened the meeting with an update on developments with the Connell site on Mortonville Road.

- The Township has applied for an LSA grant to conduct a Master Plan study for the property. Matching funds are **not** required for this grant.
- The consultant (SC) and the Township have reviewed the Site Control Plan and have been in communication with the property owner, who also inspects and maintains the site, to gather information on the conditions of the site, required maintenance and monitoring.
- Discussion:
  - o Committee Member (CM): Are there specific environmental due diligence reports available?
    - PS: Yes. Scott Swichar to share with the Committee.

- Needs to be maintained in perpetuity, inspected 1x/year (Connell's inspector currently goes out 2x/year.)
- CM: There is a report out on brownfields in the Delaware Valley. It shows that the majority of these sites have very little instance of harm. Some of these sites are being selected for mixed use. What is the reason for selecting the Connell site for recreation uses?
  - PS: This site is restricted to recreational uses, as mandated by the EPA. Also, with site constraints required to protect the integrity of the site "cap", building foundations would not be feasible on this site. In addition, residential uses must comply with a higher standard. Other factors include the site's location within the floodway/floodplain and the presence of wetlands.
- PS: One question to consider If the Township does not acquire this site, who could? For example, what if the Brandywine Conservancy took this site and created a place for bird watching site.
  - SS: As of our most recent conversations, the Brandywine Conservancy is not interested in acquiring the site – it is not in their plan.
- o CM: Would the woodlands on the site be in jeopardy if the Township gets this grant?
  - PS: No, due to the high presence of floodplain and wetlands; we are not sure that trails could even be put in on the wooded portion of the site.
- CM: Would the fencing have to be ugly? The current chain link fence is not appealing.
  - PS: No, there are options. For example, at Wissahickon Park in Whitpain Township, on the former Bo-Rit superfund site, we are specifying a black estatestyle fence. The purpose of the fence is to allow the site to be secured in instances such as post-storm inspections.
- o CM: This is a conversation for all stakeholders involved in this site.
  - PS: Conducting a Master Plan study would give the opportunity for that conversation.
- CM: Regarding the parcel in Modena does Modena need to be consulted?
  - PS: No, Connell does not have to consult with Modena. Also, it is not uncommon for a Township to own parkland physically located within another municipality.
- CM: How much would the wear and tear of traffic (parking lot, kids running around) affect maintenance needs? How much maintenance would be required for active sports fields? How expensive would this be?
  - PS: We do not have a number; but yes, maintenance would be involved.
  - CM: I do not think that is good.
  - PS: We respect that opinion. Consider, however, that the Township currently has no sports fields.
  - CM: There are other sites to consider (which are not contaminated).
- CM: Have there been any P.R. issues with the site in Modena?
  - PS: We are not sure. However, with a site such as this, there is likely to be community concern. For example, at the site in Whitpain Township, "capping" the contaminated material was the only feasible solution. Some in the community wanted the contaminated material trucked out of the site, but this was not feasible. Due to the volume of material and the nature of the

contaminant, this would have created more disruption and increased risk of exposure. Any contaminated site will cause concern. On the other hand, there are hundreds of brownfield and superfund sites that have been repurposed safely.

- CM: I see both sides the community does not want to bring kids there, and this Committee is hesitant to support this.
- PS: Education is key. People are afraid because they do not know the facts.
- C: How much effort will be required to make the site viable to the public (and ultimately make maintenance worthwhile)?
- o CM: When was the last time EPA was involved in the site?
  - PS: We do not know off-hand.
- CM: It looks to me like taxpayers will be hit with the costs of maintenance. Even if we get the grant, the people will be saddled with the maintenance. Maybe in the future we could take this on, but perhaps Connell should sit with the site for now. We are trying to find positive things about this site, which has a volatile history but at what cost? Is there other land to look at? I think we jumped the gun on this grant application. We said at the last meeting that people are not interested in this site.
  - PS: Submission of the application was approved by the Township.
- PS: Whitpain Township received a large grant for their site because the government is very interested in getting these lands back into use. Maintenance will be required for any new site, whether contaminated or not. We need to consider this community's needs for recreational facilities and open space. We (SC) advocate for open space and its benefits, but this does not mean that you will follow through on all recommendations. SC and Chester County believe open space is valuable to the community, but someone will have to pay for it.
- CM: Considering the fact that stormwater issues continue to increase on Brandywine Creek; if we buy this property, and it erodes and washes contaminants downstream, then the Township would be responsible for that.
  - PS: Ida was the worst storm that we have had, and even then, the damage was minimal. It is true that there could be a more catastrophic storm event in the future.
  - CM: The Township should engage an environmental attorney to weigh in on this.
- o CM: If DCNR is so eager to fund these projects, why do they not purchase these sites?
  - PS: DCNR does not deal with small sites. They work on the scale of State Parks.
  - CM: The Brandywine Conservancy is not interested and the County is not interested; I find it interesting that no one else wants to purchase the site.
  - PS: I doubt that a private entity would purchase this site.
  - PS: A question to consider Years down the road, will the successor to Connell be as responsible a landowner/steward? I would personally trust the government more with this responsibility.
- O CM: What are the contaminants on site?
  - PS: PCBs (and lead), which are common in rail yards.

 PS: We can include in the plan that we held this discussion. If you decide not to move forward with this site, we might recommend removing it from the Township Official Map (as proposed open space).

Peter Simone (PS), Pankaj Jobanputra (PJ), and Michelle Armour (MA) led the group through a presentation which included the following elements:

- Public Participation Update
- Benchmarking Review
- Projected Facility Needs
- Potential Open Space & Rec Expansion / Acquisition
- Revised Proposed Trail Connections
- Discussion
- Next Steps

Note: This meeting's purpose is to come to a consensus agreement on what to include in the draft plan regarding park improvements, acquisitions, and the overall trails plan.

#### **NOTES:**

#### Public Opinion Survey Update

- CM: Why is the pond "unfishable"? There used to be a chainsaw manufacturer in that area, which was deemed a hazard. Could something have infiltrated and poisoned the pond?
  - CM: The pond has not been poisoned, from what I have seen. We have been monitoring the pond; it is shallow and has low oxygen levels due to sedimentation. There has been no money to maintain the pond, and it needs to be dredged.

#### **Community Benchmarking**

- CM: Are these communities comparable to East Fallowfield? We are a bedroom community many of these benchmarking communities have businesses.
  - o PS: These are all communities from Pennsylvania and nearby. They were chosen based on their comparable populations, geographical size, population density, and income. While some of them are more developed than East Fallowfield, they serve as a comparison for what facilities other like-municipalities have provided their communities. It is not an exact science but is a point of consideration if the Township wants to be competitive in attracting and retaining residents.
- CM: Do we want to compete with these communities, or is there something else that sets this community apart and attracts residents?
- PS: A question to consider when looking at the population projections for the Township do you want to provide facilities for the growing future population?

#### **Projected Facility Needs**

- Former Middle School / New Elementary School (K-5)
  - o CM: The School District (SD) did put the easement for a side path on their plans for the new Elementary School.

- o CM: A sidewalk is proposed on the site plan along Route 82 only.
- o CM: Does anything prevent the community from using SD fields?
  - PS: Maybe. Their plans currently show one football field and one baseball field. We suggested that they could have more than one of each. This could be a partnership between the SD and the Township.
  - CM: If someone is injured on SD property after school hours, who is liable?
  - PS: The SD would not be liable per the PA Recreation Act, as long as property is reasonably maintained.

#### • Community Park

- CM: The original master plan showed the driveway to the secondary parking lot (current gravel overflow lot) turning toward the lot closer to the park entrance. This would help to prevent pedestrian/vehicular conflicts within the park.
  - PS: The topography here may make this infeasible. This is something that would require a closer study.
- CM: There is a stormwater management (SWM) facility at the corner of Strasburg and Route
   82 near the pickleball location on this image. We would have to manage around that.
  - PS: These images are diagrammatic only and would change in actual design. We would need to factor in SWM in any case.
- o CM: Can swales be shown down by the pickleball/volleyball courts?
- CM: Could a sports field be placed in the open field at the east side of the park? We have discussed placing a ballfield there and using the existing hill as spectator seating.
  - MA: Solar orientation is a consideration. A little league ball field could likely be
    placed here in the proper solar orientation and with minimal grading. A soccer field
    would be a tighter fit if oriented per recommendations and would require more
    grading.

#### Potential Township Building Site

- CM: I think the plan is for this site to be ½ municipal complex and ½ preserved as open space. Do ballfields qualify as open space?
- Scott Swichar: Did you account for SWM in this concept?
- Ps: No, not at this stage. There are different ways to address SWM, such as subsurface facilities under the parking lot, which would economize space.
- C: Do ballfields require SWM?
  - PS: Yes. This site's pre-development state would likely be counted as meadow, and going from a meadow condition to lawn would require SWM.
- PS: We will add dedicated parking for the park portion of the site.
  - CM: Could the parking be shared by both the municipal complex and the open space portions of the site?
  - PS: Yes. We would likely need more than what is shown here (approximately 40 spaces).
  - CM: That seems like a lot of parking would that much be necessary?
  - PS: There are parking requirements for buildings, with number of spaces based upon building square footage. However, the number of spaces provided for parks/open space is at the discretion of the designer/planner. We prefer to be conservative in

our estimates, erring on the side of providing "placeholders" for more, which can be reduced if deemed unnecessary.

- West Chester Road parcel
  - PS: We will show the disc golf with an outline only for the next presentation, to demonstrate to the public that disc golf has minimal impact and can be done within woodlands.
  - CM: Are there restrictions on this property? I believe it was deeded by the HOA to the Township with restrictions on use.
    - Scott Swichar to check in to deed restrictions and inform SC.
  - o CM: There is no parking shown on this diagram should there be parking here?
    - PS: Perhaps the best place would be on the curve of Brinton Drive 10-15 spaces?
  - PS: Consider adding a single unit restroom here. There are many options automatic locking, etc.

#### Potential Open Space & Rec Expansion / Acquisition

- Parcel 1 Strasburg Rd. behind Weaver Mulch
  - CM: This site does not smell great (mulch operation)
  - CM: There is a shallow pond (not in great condition)
- Sisk farm
  - o CM: Do you know the topography of this site? It is hilly in places.
    - PS: This can be worked around through grading and creating "benches" to provide level areas for facilities.
- Pond/Barn property Buck run
  - One owner here cut down trees along Dennis Run where someone had planted riparian corridors
- Elem school site
  - Meadow area to west (clearing) was used by children at school for field day. Fox hunts come through here.
  - Conserved property around the site is privately owned and is up for sale.

#### **General Comments/Questions**

- PS: Going forward, the Committee will need to discuss recommendations for sidewalks.
- PS: SC to send the Chester County Return on Environment (ROE) report to the Committee.
- Committee Meeting 6 In the case of inclement weather, SC will notify Scott who will notify the Committee. The Committee is open to holding the meeting virtually, if necessary.

#### Next Steps:

- Upcoming Meetings
  - Committee Meeting #6: Thursday, January 25, 2024 @ 7:00-9:00PM\*
     \*In case of inclement weather, meeting to be held virtually.
  - Public Meeting #3: Thursday, February 29, 2024 @ 7:00-9:00PM
  - o Committee Meeting #7: Thursday, April 25, 2024 @ 7:00-9:00PM
  - Public Meeting #4: Thursday, May 30, 2024 @ 7:00-9:00PM

#### Committee

- o Provide feedback to SC on items in the Committee Meeting #5 presentation.
- o Public Meetings Schedule Flyer distribute digital and printed copies.
- Online Public Participation Postcard distribute digital and printed copies
   (Public Opinion Survey and Wikimap QR codes)
- o Share and collect printed copies/submissions for the Public Opinion Survey.

#### Simone Collins

- o Finalize Draft Plan
- o Finalize Trails Plan
- o Draft Report and Recommendations
- o Conduct upcoming Committee Meetings
- o Prepare for next Public Meeting

mufen In

This report represents the Professional's summation of the proceedings and is not a transcript. Unless written notice of any correction or clarification is received by the Professional within ten days of issue, the report shall be considered factually correct and shall become part of the official project record.

Sincerely,

Michelle Armour

SIMONE COLLINS, INC.

#### wlambert@eastfallowfield.org tannerburns1011@gmail.com jhewczuk@eastfallowfield.org mike.domboski@comcast.net kdirado@eastfallowfield.org jnielsen@eastfallowfield.org brian.carling@jacobs.com jen.hewczuk@gmail.com npetro07@comcast.net Open Space, Recreation & Environmental Resources Plan Update berlinx5@comcast.net tad411@comcast.net mjm67bd@aol.com Email Member of Environmental Advisory Committee Member of Environmental Advisory Committee Committee Meeting #5 - December 7, 2023, 7:00 p.m. Chairman Park & Recreation Committee Chairman Planning Commission Chairman Board of Supervisors Township Supervisor **Township Supervisor Township Resident Township Resident Township Resident** Office Assistant Police Officer East Fallowfield Township Role Katja "Kat" DiRado Wilson T. Lambert Mike Domboski John Hewczuk Teri Dickinson Jeanne Berlin Jen Hewczuk **Tanner Burns** John Nielsen Brian Carling Joe Mento Nina Petro Committee 口 $\mathbb{Z}$ 5 Sp.

Simone Collins Landscape Architecture • 119 East Lafayette Street • Norristown, Pennsylvania 19401 • 610 239 7601

j.mccormick318@verizon.ne

kclark@chesco.org

Senior Community Planner, CCPC

Historical Commission

Joe McCormick

Kate Clark



# SIMONE COLLINS I ANDSCAPE ARCHITECTURE

119 EAST LAFAYETTE STREET NORRISTOWN, PA 19401 PHONE: 610.239.7601 FAX: 610.239.7606 W W W . . . S I M O N E C O L L I N S . C O M

#### **MEETING NOTES**

East Fallowfield Township Open

Project: Space, Recreation & Project Environmental Resources Plan No.: 23002.10

Update

East Fallowfield Township

Location:

Building

2264 Strasburg Rd,

Meeting
Date/
Time:

Meeting
Date/
7:00-9:00 PM

East Fallowfield, PA 19320

Re: Public Meeting #3 Issue 04/30/2024

Date:

#### ATTENDEES:

Scott Swichar, East Fallowfield Township (EFT)

Denise Verderosa, EFT

Peter Simone, Simone Collins Landscape Architecture (SC)

Pankaj Jobanputra, SC

Michelle Armour, SC

Kate Clark, Chester County Planning Commission

(Please see attached sign-in sheet)

#### MEETING SUMMARY:

#### **PRESENTATION**

Peter Simone (PS), Pankaj Jobanputra (PJ), and Michelle Armour (MA) of Simone Collins (SC) led the group through a brief presentation which included the following elements:

- Introduction
- Project Schedule
- Mission, Goals and Objectives
- Public Participation Review

- Projected Community Park Facility Needs
- Potential Open Space & Recreation Expansion / Acquisition
- Historic Preservation
- Proposed Trail Connections
- Administrative, Recreation and Maintenance Analysis and Recommendations
- Funding Sources
- Discussion
- Next Steps

#### **NOTES:**

- Question: Does having this report help us when we apply for grants?
  - PS: Yes. DCNR and other agencies want to make sure your community has the big picture in mind. This plan can be used for 10-15 years+.
- Question: Regarding the potential for open space acquisition what is the impact on homeowners of properties marked in green (potential open space & recreation acquisition)?
  - PS: This map highlights sites that may work for active or passive recreation or open space protection. People worry about eminent domain, but this very rarely happens. If interested in your property, the Township would approach you, the landowner, to open the conversation. There are several possibilities in this case: If you were interested in a conservation easement just to conserve the land, you would receive a tax break for that. In another scenario, maybe it would make more sense, from a tax standpoint, to conserve 50 acres and use the other 50 acres to build 20 houses. Or maybe you would be interested in selling the land to the Township.
    - We recognize that the Township will never acquire all of the parcels on this map; but if marked on the official map, then the Township has expressed an official desire to potentially acquire a portion or all of that parcel for public use. Let's use the Sisk Farm property as an example if this property is shown on the official map as potential active recreation, if and when the Sisk Farm owners express interest in selling, the Township has one year to work out a plan and negotiate with the owners. Another example this can be used to negotiate with developers to put in public trails when developing new developments.
- Comment: We have not talked about the South Brandywine Middle School building it would make a great space for a variety of community needs: programming for seniors, Township offices, baseball fields, etc.
  - PS: This site is the planned location for the new elementary school. We had a meeting
    with the School District (SD) regarding their plans. They have one soccer field planned,
    and we asked if they would accommodate another sports field and walking trails for the
    community.
  - Comment: The SD did come to a Supervisors meeting and presented a plan with walking paths and ADA accessible fields.
  - Comment: The SD is starting construction soon (next year).

- Comment: Regarding trails Along the old railroad, off Timacula Rd, there is an historic bridge. A lot of people own properties down there. Some great trails would be: Timacula Rd and the railroad bed; Hephizabah Hill down to Modena and then make a right onto Mortonville Rd; King Ranch, Strump's property, the brownfield site, and Penndot parcels.
- Comment: Bicyclists ride 5 abreast and take up the road they need designated areas.
   They check in with the Police department, but they only have 2 cars on at a time.
- Comment: Even if getting grants to pay for improvements up front, maintenance costs will go on forever. I think it is telling that wildflower meadows got the most votes on the public opinion survey; we don't want to be Delaware County. Consider buying parcels and donating them to the Natural Lands Trust so that we don't have to be responsible for their maintenance.
- Comment: Grants aren't free they come out of tax dollars. I grew up in the country, and I lived
  in Santa Cruz, and they don't utilize their greenways. People use natural areas, and don't want
  ugly drainage ways.
  - PS: Regarding grants some of the money that is put away is to be used for parks and recreation only – for example, DCNR funds come from real estate transfer tax. If that money doesn't go to your community, it will go somewhere else. Another example money from oil leases can only be used for parks and recreation.
  - Comment: We are getting into a habit of tax, tax, tax. Also, it's not free: there's maintenance.
  - PS: Consider that some feedback from the community was "please provide anything that
    my kids can play on." Also, you mentioned natural areas and open space many of these
    parcels could be conserved at no cost to taxpayers (ChesLen preserve is an example of
    this).
  - Comment: My preservation was my neighbors' land I would ride my motorcycle and make friends with my neighbors, and they would let me ride through their land. The survey seems contradictory people say that they want nature, but then I'm seeing all these paved paths. Let's let nature be nature. Also, allow the developments to carry the costs of these trails.
  - PS: That is a good idea and consider that someone needs to maintain the trails if they
    are open for public use.
- Comment: We need sports fields is there a shortage of organized sports opportunities?
  - o PS: Yes, the analysis showed a shortage.
  - Comment: I want to distinguish between organized and pickup games you will never see teenagers playing pickup games.
- Comment: I am in Modena. Regarding the brownfield site we have no desire to be a part of
  this. As soon as you take it on you take responsibility. The current owner gets tax dollars, and
  Modena needs every tax dollar. Consider the upkeep and testing on the site, and the insurance
  costs. Right now, the private company that owns the site is taking care of it as they should. The
  site cannot be used for anything.
  - PS: The site could be used for recreation. We are currently working on a former brownfield/ Superfund site in Whitpain Township for a community park.
- Comment: The Goosetown road parcel was donated to the Township. It would be nice for a nature park no big parking lot. The left side was part of Strunk's property there are some

buildings, a field, wetlands. The other side was owned by the paper mill. Most people are looking for biking/walking trails, and this site would be good for that.

- PS: And the emergence of e-bikes has made places that were previously inaccessible more accessible.
- Comment: I have seen it work well in California where a city or county closed off a road on the weekend it creates a peaceful area.
  - PS: We have discussed this for Mortonville Rd.
- Comment: Regarding the brownfield site Mortonville Rd I would suggest that we do not consider it our Environmental Advisory Council (EAC) does not want to take it on.
  - Comment: I agree. I have worked on hazmat jobs. I have been opposed to the brownfield site for years. It would need to be a collaboration with Modena Borough. We have other areas to use.
- Comment: South Coatesville has approved a subdivision of 117 townhouses and 80-some single-family homes at Buck Run and Upper Gap Rd.
- Question: Regarding the Township's West Chester Rd parcel how close does that come to the new development planned in Caln Township?
  - o PS: The new development will be directly north of the parcel.
- Comment: People have complained that pickleball courts have noise associated with them.
  - PS: They do. Where we've shown them in the conceptual layout for the Wilmington Rd parcel, and we believe they are far enough from homes; and in Community Park, we are proposing berms to shield the noise.
- Question: The Township Park is open from dawn to dust how many improvements would require lighting?
  - o PS: None requires it that would be a Township decision.
- Question: This is an Open Space, Recreation, and Environmental Resources plan; you mentioned historic and cultural resources in the presentation – can you work that into the mission statement?
  - PS: Yes, several of the parcels we are looking at touch on the historic and cultural landscape. We can work historic and cultural resources into the mission statement.
- PS: There are no standards for how much preserved open space a community should have. One
  way to mitigate development is to preserve land. A bond issue was approved by residents of
  Westtown Township for Crebilly Farm they found the open space to be valuable enough; so
  open space preservation is not free, but there are options. It was a ballot initiative. Another
  example is the West Bradford Embreeville site. An attendee mentioned earned income tax this
  is another possible source of funding.

#### **Next Steps:**

- Upcoming Meetings
  - Public Meeting #4: Thursday, May 30<sup>th</sup>, 2024 @ 7:00-9:00PM
- Attendees

o Please review and provide feedback on the Draft Plan for the *East Fallowfield Township Open Space, Recreation & Environmental Resources Plan Update* 

#### Simone Collins

- o Release the Draft Report for the East Fallowfield Township Open Space, Recreation & Environmental Resources Plan Update for public comment.
- o Conduct upcoming Committee Meeting
- o Prepare for next Public Meeting

muleu Om

This report represents the Professional's summation of the proceedings and is not a transcript. Unless written notice of any correction or clarification is received by the Professional within ten days of issue, the report shall be considered factually correct and shall become part of the official project record.

Sincerely,

Michelle Armour

SIMONE COLLINS, INC.

Denise Verderosa

Simone Collins Landscape Architecture • 119 East Lafayette Street • Norristown, Pennsylvania 19401 • 610 239 7601

# Open Space, Recreation & Environmental Resources Plan Update Public Meeting #3 - February 29, 2024, 7:00 p.m. Email East Fallowfield Township Jennifer McGilley College McGirley Mila Downoski Kate Clark Name

Simone Collins Landscape Architecture • 119 East Lafayette Street • Norristown, Pennsylvania 19401 • 610 239 7601

### Key Person Interview Notes



#### **MEETING NOTES**

Location: Virtual

East Fallowfield Township Open

Project: Space, Recreation &

Environmental Resources Plan

Update

Project

ું. 230

No.:

23002.10

Meeting

Date/ 08/14/2023

11:00-12:00 PM

Time:

Key Person Interview – Chester

County Parks and Preservation

Issue

Date: 04/30/2024

#### ATTFNDFFS:

Re:

Judy Thomas, Preservation Programs Coordinator

Monica Mullaji, Stewardship Coordinator

Peter Simone, Simone Collins Landscape Architecture (SC)

Pankaj Jobanputra, SC

#### MEETING SUMMARY:

- JT: I think you're looking at the right stuff for trails and parcels, having a plan will set Twp up for successful grant apps. With the way you're documenting need for things, don't know any parcels that County has set sites on to preserve.
- JT: Brandywine Conservancy might be working with landowners on easements we're not aware of.
- JT: Think the establishment of need and identification where you might need more facilities and areas of acquisition and improvements is the Wilmington Road parcel. With County Open Space grant funding, when we do provide funding for park development, we require land to be preserved in perpetuity as parks and open space. If the Township applies for funding and proposes a municipal facility at this site, the part that is not occupied by this facility will have to be open space or park areas.

- JT: Another group to contact would be Chester County Water Resources Authority – their website has beautiful maps in terms of flooding, looking at land acquisition. They can also help with stormwater management.
- JT: Can't speak to safety on road users, this is a good question for the community planner. There should be an open space planner to speak to for more local level information on flooding.
- JT: Good to contact Brandywine Conservancy for information on allowing public access corridors on easements.
- JT: County is looking to help with the recreational needs of growing populations and changing demographics. If Twp is looking to acquire sites outright, like the Beagle Club, what is its purpose going to be? We have a climate action plan that County adopted last year, there's lot of actions for County or for individuals and municipalities like woodland preservation.
- JT: Think you're covering everything. I think water access is important, think it's okay to have trails, with DCNR funding. In terms of accessibility, when you have natural trails on steeper slopes, it doesn't lend itself to accessibility.
- JT: County will fund stuff Twp owns or has interest in, we wouldn't fund roads or trails on private property, could be other avenues through PennDOT, for example.
- JT: Some municipalities are seeing a desire for cricket facilities.
- JT: You talked about maybe closing Mortonville Road on weekends. People are willing to bike on roads with heavy traffic when they're closed in places like West Chester and Phoenixville. Closing Mortonville on Sundays in the summer could be a possibility.

This report represents the Professional's summation of the proceedings and is not a transcript. Unless written notice of any correction or clarification is received by the Professional within ten days of issue, the report shall be considered factually correct and shall become part of the official project record.

Sincerely,

Pankaj Jobanputra, AICP SIMONE COLLINS, INC. LANDSCAPE ARCHITECTURE

19/1



#### **MEETING NOTES**

Location: Virtual

East Fallowfield Township Open

Project: Space, Recreation &

Environmental Resources Plan

Update

Project

No.:

23002.10

Meeting

Date/ 08/16/2023 2:00-3:00 PM

Time:

Key Person Interview – East

Fallowfield Parks & Recreation

Committee

Issue Date:

04/30/2023

#### ATTENDEES:

Re:

Teri Dickinson

Clare Small-McEvoy

Jeanne Berlin

Pankaj Jobanputra, Simone Collins (SC)

Michelle Armour, SC

#### MEETING SUMMARY:

#### General Comments/Questions

- Someone at the previous concert filled out a paper survey and turned it in to Denise *SC to put in manually for results.*
- Clare Small-McEvoy (CSM): Fan of getting a ballfield, courts, pickleball, but worry about putting these in the current East Fallowfield Township (EFT) Park; too residential. Do not want disturbance for residents at Bradford Village. Maybe place at new EF Elementary. Residents do go elsewhere to enjoy these things and they shouldn't have to (including the little league in Coatesville).
  - Pankaj Jobanputra (PJ): **Behind the school building could be a good location for active** recreation facilities.
- CSM: Concerns about the pond at EFT Park. Fred Weiss is a board member who was going to be on this call; he will be on the pond volunteers call tomorrow.

- Teri Dickinson (TD): Concern Why aren't we focusing more on improvement of our existing park –
   ADA playgrounds, shade covering, revitalize pond for catch & release, improve trails inside park, western side bridges, sign markers.
  - CSM: I agree with Teri; the initial phase should focus more on what we have and can improve vs. new. There are opportunities to make improvements within the park.
- PJ: What do you think of the access road connecting into the trail system regarding ADA accessibility?
  - TD: The loop trail is great dog walkers and runners come from the neighborhood. Would not want biking through park. Don't really want pro bikers cutting through the park.
- CSM: Parking lot needs to be evaluated.
  - TD: Unpaved parking exists below the lot. People park all the way down past kiosks and the grass gets torn up. Could be improved easily.
- TD: The board has been reformed in the last 2-3 years. I've been chair for 3 years. Trying to add additional events. Good turnout at concerts: 4<sup>th</sup> of July, Easter egg hunt, trunk or treat; exploring more ideas for events.
- TD: Have we approached the School District for use of future fields?
  - PJ: SC can put that in the report recommendations.
  - TD: If there are fields in the Township, we can become part of the regional tournaments run by United Sports. We can charge a fee for renting out fields. We need to get fields somewhere in the Park.
  - o PJ Possibility also at the Wilmington Road site.
- Jeanne Berlin (JB): The park Master Plan has fields not in good location.
  - o TD: There may be pushback for facilities like that in the Community Park.
  - JB: A lot of money was put into that engineering because that was what the Township wanted. There are also plans for a bridge over the stream. Maybe include a discussion about this at the next committee meeting.
- TD: Survey answers depend on who is answering older people at the meetings want passive recreation and younger people want more active recreation. We don't have anything for teenagers.
   There has been more graffiti in the last couple of weeks on benches from bored teens. We need a basketball court or other active outlet for the kids.
  - CSM: I was speaking more to concerns about pickleball in EFT Park because of noise concerns for Bradford Village, but I think they would like facilities like a basketball court, etc.
- Other parcels:
  - West Chester Road
    - TD: West Chester Road is very busy *if there is a tot-lot there, it will need heavy protection and safe road crossings along West Chester Road.*
  - Parcel at Strasburg & Buck Run Rd (w/ pond, across from EFT Park)
    - TD: The parcel across from the park was purchased by a young couple who wanted to start a nursery/daycare this fell through during Covid. They fixed up the pond.
  - East Fallowfield Elementary
    - TD: Knock down building and use the whole site.
    - School was built by residents.
    - Has bomb shelter in basement.
    - Discussion regarding preserving building façade.

- Probably wouldn't repurpose school building for new Township building as it needs too much work.
- Historic Cemetery Site (AME Church)
  - TD: Reach out to John Neilson.
  - Would be great to acquire this site as a historic site.
- Misty Loop Trail
  - JB: Would need to be a combination of on- and off-road trails.
- JB: Do you prioritize things?
  - o PJ: Yes, in terms of time, costs, and partners; low hanging fruit vs. pie in sky.
  - o JB: Something along the Brandywine that is already in Chester County's plans might be easier to implement; someone has already looked at it vs. starting from scratch.
- Athletic organizations/groups that EFT residents participate in:
  - District 28 Little League
  - EBYA (East Brandywine)
  - Coatesville Area
  - WBYA (West Brandywine) soccer, softball
  - Southern Chester County Babe Ruth League (does this still exist?)
  - Private providers
    - Striders, Speed City West, Brandywine
- Other groups to reach out to
  - Disc golf group plays at Kerr Park
- Thoughts on a dog park
  - o TD: Not in EFT Community Park
- TD: We have not done fundraising in the last 3 years. All events at the park are currently free; would like more events that charge a fee to raise funds for maintenance.
  - o JB: Pavilion rental
  - \$250 deposit, \$100 for day use. Only busy at graduation, and sometimes in the fall, etc. –
     but not a booming business.
- Safety concerns
  - Lighting
    - CSM: Lighting at the park/park access/roads there is none currently.
    - JB: That was in original park rules no lighting had to fight for light on the flag.
    - CSM: Challenging for night concerts/trunk or treat.
    - TD: Have to ask Fire Dept. to bring mobile lights when needed; but electrical facilities are locked up. Need more electricity for outside events.
  - Cameras
    - Have cameras around bathrooms.
    - Supposed to put cameras in at the parking lot, but there's no light there. Also, not sure how much crime there is to warrant that.
- TD: The rain garden with the sign is showing signs of erosion. It is no longer functioning because the road crew mowed it shortly after it was put in. Need to be revitalized and properly maintained.
- TD: We need additional trees along paved paths. We put 26 trees in 2 ½ years ago.

This report represents the Professional's summation of the proceedings and is not a transcript. Unless written notice of any correction or clarification is received by the Professional within ten days of issue, the report shall be considered factually correct and shall become part of the official project record.

Sincerely,

Michelle Armour

SIMONE COLLINS, INC.



# SIMONE COLLINS LANDSCAPE ARCHITECTURE

119 EAST LAFAYETTE STREET NORRISTOWN, PA 19401 PHONE: 610.239.7601 FAX: 610.239.7606 W W W . S I M O N E C O L I N S . C O M

#### **MEETING NOTES**

Location: Virtual

East Fallowfield Township Open

Project: Space, Recreation &

Environmental Resources Plan

Update

Project

23002.10

No.:

Meeting

Date/ 08/17/2023

Time:

11:00-12:00 PM

Key Person Interview –

Re: Community Park Pond Volunteer

Group

Issue Date:

04/30/2024

#### **ATTENDEES:**

Brian Carling, Volunteer

Wes Stanczyk, Volunteer

Pankaj Jobanputra, Simone Collins (SC)

#### MEETING SUMMARY:

- Pond has been fished out, doesn't support much of a fish population right now.
- We have seen a decrease in fish, also water quality, parameter that drives us is dissolved oxygen, we have seen lowest dissolved oxygen, down to .1. The pond is sedimented in, maybe 5 feet. Pond weed grows, and close to surface, you can barely walk in. The oxygen is so low, plants must be using it up or evapotranspiration is taking place (this refers to the process which moves water from the surface to the atmosphere). Conditions are poor, even weeds have gotten worse, and because of buffer planting, access for fishing is limited.
- We've intentionally planted a lot to get trees growing and protect the pond from the Sun. Reality is we will need to dredge pond or get in aerator in, not sure aerator will get us there, heart of matter is pond. The Chainsaw factory was there before, and this was the water source for any fires. Trees were dropped and you get sedimentation. The inflow and outflow are not steady enough.
- There's an outflow toward Buck Run Road, there's a green pipe, it's an overflow pipe, fed by groundwater discharges, once it was connected to Dennis Run.

- Sediment has probably closed off groundwater. Chester County Water Resources Authority seemed to think inflow was on opposite side of Buck Run, at wetlands.
- We built boardwalk as pond started gaining users, we were trampling wetlands, we then built a bridge to prevent people trampling. Meadow does a good job of managing runoff. Also, there's not much movement in the pond.
- One thing we have to watch out for with dredging is geotechnical stability. If you draw down, it changes the geotechnical capability of soils, so it has to be environmentally compatible.
- Largely, pond weed is the main flora. You have submerged vegetation and floating vegetation, it's a mixture of scum and pollen. We've had a terrific increase in the physical increase of the pond, something has changed, it's well vegetated. There's not much erosion, and access is limited. We monitor phosphorus, we do not have phosphate or a nitrate problem, so it must be something atmospheric. We had a discussion with the Township about pollen scum, and we are pushing for a professional to come. Folks see it as a resource and are bothered by the floating vegetation.
- In terms of fish. I've seen quite a few bass, two huge carp and sunfish and they looked vibrant. Carp have disappeared, and a few sunfish have formed a gravel nest. Can't say whether the pond was fished off or fish were dying off, it is catch and release.
- Access is limited. Other than the fishing pier, there are a couple little paths, otherwise most of the perimeter is protected and 75% is engulfed in vegetation. Vegetation should be cut back where the handicap accessible feature is.
   Maintenance does a good job cutting, they go out there and do their job. They mulch and trim but it's a tough environment.
- As far as additional features or facilities in the Park, the meadow is sloped, so something like baseball wouldn't work. There's a grove of trees that protects the surrounding neighborhood from sound. There's also no connection on the right side of the pond, there's a fibar trail underneath but it's overgrown, and there's no real return trail so we need a feature that returns people to the trail proper.
- There's a handicap accessible entry at the circle on the south side. Piers could be built for additional access.
- We need new bridges; all are in rough shape. We had a project in place to build a new bridge over Dennis Run but the cost was too high. This was going to be at the trail on the west side.

This report represents the Professional's summation of the proceedings and is not a transcript. Unless written notice of any correction or clarification is received by the Professional within ten days of issue, the report shall be considered factually correct and shall become part of the official project record.

Sincerely,

Pankaj Jobanputra, AICP SIMONE COLLINS, INC.



#### **MEETING NOTES**

Location: Virtual

East Fallowfield Township Open

Space, Recreation & Project:

Environmental Resources Plan

Update

Project

No.:

23002.10

Meeting

Date/

08/24/2023

Time:

11:00-12:00 PM

Key Person Interview – East

Fallowfield Planning Commission

Issue

04/30/2024 Date:

#### ATTFNDFFS:

Re:

Michael Domboski, Chair of Planning Commission Pankaj Jobanputra, Simone Collins (SC)

#### MFFTING SUMMARY:

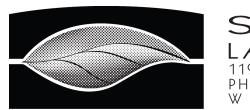
- I know there's a call for more fields, but do we really need little league because our population is relatively small? There are leagues in adjoining municipalities that we can and do participate in.
- The western side of Community Park is an unofficial walking area, maybe more parking could be placed here.
- The Goosetown Road parcel was gifted. The Township's Newlinville lots have well water, and they are restricted to open space. We don't want to make a parking lot there. The Goosetown lot is deed restricted for no improvements, it's limited to gravel improvements and parking, maybe you could have some rustic camping here. Newlinville might have been gifted as well. The biggest issues in Newlinville are stormwater management and traffic calming.
- The biggest issue with the Misty Loop Trail is with connections. Ideal goal would be to connect neighborhood trails and the planned Chester Valley Trail extension in Coatesville.
- The brownfield site could be preserved as natural lands.

- In terms of trails, you show a trail along Route 82, which we discussed in the committee meetings. Note that when you go up Youngsburg Road, there're developing 60 housing units on one side and 60 on the other side in South Coatesville.
- One goal is to connect to the Chester Valley Trail and HOAs along West Chester Road, which is relatively flat and straight.
- Consider what can and can't be done on Frog Hollow Road, it connects to covered bridges.
- There are no new land development plans right now. Ridge Crest and Pelham Place are the newest subdivisions. They are along the Misty Loop Trail.
- Look at something in the northwest part of the Township to bridge the gap between Newlinville and the rest of the Township. The wooded lot opposite the Park next to the storage facility might be an opportunity.
- Experienced cyclists use the hilly roads throughout the Township.
- A dog park could be an option, the question would be where to put it and how to manage parking.
- I also like the idea of a ball field in the open field between the loop trail in Community Park.
- Maybe a parking lot for the Park could be located at Doe Run and Strasburg.
   Maybe the area around Strasburg and Route 82 could become a village commercial area, so things like a dog park, parking, trailheads, a fixed bridge could lend to the character.

This report represents the Professional's summation of the proceedings and is not a transcript. Unless written notice of any correction or clarification is received by the Professional within ten days of issue, the report shall be considered factually correct and shall become part of the official project record.

Sincerely,

Pankaj Jobanputra, AICP SIMONE COLLINS, INC. LANDSCAPE ARCHITECTURE



#### SIMONE COLLINS ANDSCAPE

119 EAST LAFAYETTE STREET NORRISTOWN, PA 19401 PHONE: 610.239.7601 FAX: 610.239.7606 W W W . S I M O N E C O L I N S . C O M

#### **MEETING NOTES**

Location: Virtual

East Fallowfield Township Open

Space, Recreation & Project:

Environmental Resources Plan

Update

Project

No.:

23002.10

Meeting

08/29/2023 Date/

1:00-2:00 PM

Time:

Key Person Interview - Caln

Athletic Association

Issue

Date:

04/30/2024

#### ATTFNDFFS:

Re:

Jim Mason, Chairman, CAA Steve Santillo, President, Caln Little League Brian Milito, VP, Junior and Senior Baseball Pankaj Jobanputra, Simone Collins (SC) Pat Stasio, CPRP

#### MFFTING SUMMARY:

- Caln Township Little League started in the late 50s, it merged with Coatesville Little League. We have a far-reaching group of members, there are 11 townships that we cover, south and west of Coatesville. We have about 700-800 participants each spring; in the fall we have 300-400. It's a large league.
- We primarily play at Caln Municipal Park, it's ages 4-18, also use Scott Field in Coatesville, there's 2 fields there. We will use Coatesville High School, we use the JV fields more for practice, also 4 fields at Caln Elementary, next to Municipal Park. We are self-maintained and are dependent on volunteers. We have relationships with Caln Township to maintain all the grass, the School District also maintains their grass for properties we use. We also maintain the dirt infield.
- Pat Stasio (PS) Do have ballfield draggers?
- We have an aged groomer, our work horse, also have flat drags and rakes. Fields get weeded between July-August.

- PS Do you transport dragger field to the field?
- Groomer is based at Caln Municipal Building, and we can drag it, we have flat drags at every field, there's also a workhorse tracker, both are old. Fields at Caln Municipal Building are lit fields, they are used from September to November, then March to July.
- PS Are you responsible for field lining?
- Yes, also field usage, we have 2 snack bars.
- We have sponsors that do fertilizing and weeding. We have just 3 fields at Caln Municipal Building, they cut grass, we do everything else.
- PS What about ballfield mix?
- We have an agreement with the School District that we will maintain part of their fields, we take care of the dirt.
- PS- Are there agreements with the School District and other townships?
- We have contracted agreements, long standing relationship, we also help with fences.
- PS Are there any other leagues that have started up?
- All travel kids play inside our recreation organization. We get contacted by travel programs for adult leagues, we lose control of maintenance, so we stopped with other leagues. We'll get calls from travel organizations, try to incentivize kids to stay, nothing has popped up that has forced our hand.
- PS Are you guys responsible if games are played or not played?
- On us and coaches, we put it in the hands of coaches. Coaches are also responsible for keeping the field clean.
- We don't have synthetic fields, but we'd like them. The School District uses them, we can use them if we need to.
- PS How are you situated with game day and practice fields?
- In the fall we're good, in spring, we're doubling up teams on the same field. In the spring it's a juggling match for 60-, 75- and 90-foot fields.
- PS In the fall, is it specifically for baseball and football or do you have to share?
- All for baseball and softball. If we go to Scott Field, the Kid Raiders are there.
- PS Are your fees in line with other communities?
- They're average if not lower, we took samples of other leagues, and we're in line with everyone.
- We start practice in middle of March, usually done by early July; In the fall we kick off in late August and go to the first week in November.

- PS Do you handle all registration, or do the townships help advertise?
- Yes, it comes through us, we are responsible for umpires and training.
- PS If you have a list of equipment that you use, could you send that?
- We have more aggressively researched trying to replace our lights, our primary field lights are ancient, at least 60 years old. We've talked to local installers. Fields will also need to be replaced.
- PS Any issue getting coaches?
- It's a never-ending challenge, we have over 150 coaches, we have to start to train coaches a little better. We have a good core group of umpires; it's always work in progress.
- We have 100-150 kids from East Fallowfield, all children that attend Coatesville Area School District can play at Caln LL. East Fallowfield came to us when we merged with Coatesville, brought in the entire School District.
- If there's space for us in the eastern part of the Township, we would definitely use fields.
- If you look at other leagues, soccer is all private, there's FC Delco and EBYA. West Bradford also has lacrosse and soccer.
- Access to trails would be great, The Pelham Place HOA lands are a common area and are tied into Township space.
- Sometimes we get very heavy rain at the School District property and there's some flooding back in the fields.

This report represents the Professional's summation of the proceedings and is not a transcript. Unless written notice of any correction or clarification is received by the Professional within ten days of issue, the report shall be considered factually correct and shall become part of the official project record.

Sincerely,

Pankaj Jobanputra, AICP SIMONE COLLINS, INC. LANDSCAPE ARCHITECTURE



## **MEETING NOTES**

East Fallowfield Township Open

Project: Space, Recreation &

Environmental Resources Plan

Update

Project

No.:

23002.10

Meeting

Meeting Date/ 08/29/2023

Time:

2:00-3:00 PM

Key Person Interview – East

Fallowfield Police Department

Issue

Date: 04/30/2024

#### ATTFNDFFS:

Re:

John Hewczuk, Officer

Location: Virtual

Pankaj Jobanputra, Simone Collins (SC)

#### MFFTING SUMMARY:

- There's some crime here and there in the Park, like vehicular break-ins, which we are hoping to alleviate with cameras. There's also domestic crime here and there, but it's generally one of the nicer, safer areas in the Township.
- In terms of roads, dangerous areas are Mortonville Rd, Strasburg Rd. We see bicyclists there. Hephzibah Hill is also dangerous. On West Chester Pike, people come off of South Caln, then go to Misty Patch, it's still potentially dangerous. East Fallowfield is pretty much all back roads, and it's hard for cars to pass bicycles.
- Accidents aren't bicycle related, there are 2 regular accidents a week, and bike accidents are not always reported. Can't recall any pedestrian accidents.
- For the school, there are no safety issues I can think of, would have to monitor Megan's Law people, officers would have to monitor that, we know who's registered.
- There's vandalism to cars in the Park, since we put cameras up, crime has declined. Cameras went up at around same time as bathrooms.

- For community events, we have a few officers with tents set up. We will do interactions with community members. People are in good behavior, we had one incident with a little scuffle, but safety wise, it's been pretty good.
- Lighting would be good, there's adequate lighting on the flagpole, until the Park closes at dusk, then police are in.
- The Police Department has 7 full-time employees, including sergeant and chief, and 4-5 part-time employees. We have newer vehicles, and we have the latest equipment. We can light up the Park with 2 vehicles. Cameras are set up in the parking lot, bathroom, playground and woods.
- For the Goosetown Road parcel, if you set up mountain biking, you could do a great loop and alleviate bike riding on back roads.
- There is a lot of open space in East Fallowfield.
- There's a flat space in the Park, would be nice to see something there. There were plans for a baseball field, have something like that and maybe courts.
- Haven't heard any issue with trails near homes. Whenever there's construction, we get noise complaints.
- I don't think a noise complaint with pickleball would happen where the school is. There's already a playground there, surrounded by trees, on Strasburg Rd. I don't know if they will keep the building, but this could be a good site for a dog park.
- In terms of EMS, we just put in an AED at the Park. I don't recall incidents at the Park. There's easy access for EMS, we've driven to the pond. There's always issues in wooded areas to get a stair chair or gurney back there. EMS is provided by Westwood and Modena Fire Companies; they have a fire truck and ambulance. They are CPR certified, and everyone knows AEDs.
- In terms of flooding, Hephzibah Hill Rd gets big rocks, washes out, it's probably the worst area. South Caln used to flood, but a developer fixed it. It would freeze during winter.

This report represents the Professional's summation of the proceedings and is not a transcript. Unless written notice of any correction or clarification is received by the Professional within ten days of issue, the report shall be considered factually correct and shall become part of the official project record.

Sincerely,

Pankaj Jobanputra, AICP SIMONE COLLINS, INC.

LANDSCAPE ARCHITECTURE



## **MEETING NOTES**

Project:

Location:

East Fallowfield Township Open

Space, Recreation &

**Environmental Resources Plan** 

Update

Project

No.:

23002.10

East Fallowfield Township

Building

2264 Strasburg Rd,

East Fallowfield, PA 19320

Meeting Date/

09/13/2023 3:00-4:00 PM

Time:

Key Person Interview -Re:

Brandywine Conservancy

Issue Date:

04/30/2024

## ATTENDEES:

Pankaj Jobanputra, Simone Collins

Rob Daniels, Manager of Community Services, Brandywine Conservancy John Goodall, Senior Outreach Associate, Director of Laurels Preserve

## MEETING SUMMARY:

#### General Comments/Questions

- John Goodall (JG): The Beagle Club is owned by 15 people. They had beagles. The Township changed the zoning to MH to give that right, but it was never exercised. Became 4 owners, who liquidated and sold to others. The site is gorgeous, exercise with Modena for acquisition. If this is a high priority, I agree with you. It is a beautiful property.
- JG: There is a deed restriction on the East Fallowfield Elementary School property; we might want to do a title search.
- JG: We were involved with the acquisition of the Goosetown Rd parcel. Brandywine Conservancy (BC) was contacted 15 years ago, they did not want it, BC went to the Township, and they said yes. They placed an easement on the property for open space, then transferred over to the Township. There is evidence of camps, deer hunting. Mountain laurel grows here. There is a challenge; maybe have small development that could have access in and a loop trail of some kind. It is big enough to be something. If you could do first right of refusal with the owner next door, might be open, you have lot and house that could be used for something like a community center.

- JG: If there was an open space component to Caln Twp, and if it was contiguous to the wooded area, you're looking at a larger continuous area of the wooded area.
- Rob Daniels (RD): HOAs my experience is that they are generally fine with internal trails, but not
  external trails, especially if there is cost associated with maintenance. I do know that a big goal of
  Chester County is to do outreach to HOAs, looking for opportunities for trail connections and green
  stormwater infrastructure. The County is interested in increasing dialogue. Generally, HOAs are
  opposed to connections to outside of the development. My neighboring development has trails.
- JG: The Misty Patch Trail is a loop trail that gives access to the greater trail network. With the HOAs, you might find someone who champions it.
- JG: The brownfield site it is an underutilized opportunity, just for planting trees, flood mitigation, or a passive park. All industrial uses upstream, I am not sure what the hazardous material on site is.
- RD: It needs to be constantly mowed because of the clay liner; we do not want to have woody species to compromise the clay liner.
- JG: The site has come before me a few times. I've been working for the Conservancy for 25 years, live near East Fallowfield. I have never really seen hard documentation. Every 5-10 years, someone reaches out for partnership.
- RD: Given the proximity to Modena, which is resource strapped, this is a huge opportunity. What are the constraints here?
- JG: You can reach out to DEP; someone gave it a brownfield designation. Someone has done prescriptive work or management plan due to the fencing and stonework.
- JG: I would do a title search to start; this would show any litigation. Call DEP/EPA and maybe the Conservation District if nothing pops up. There was some manmade damage in the past, but we do not know what it is.
- RD: When you go to Chesco Views, you can see there were rail lines on the property.
- RD: I know they closed the bank side of Mortonville Rd., maybe we keep this one way. If 2 vehicles were coming, maybe wait for one to pass. It is not really a road that gets you anywhere; there are so few residential neighborhoods there.
- JG: If you close Mortonville Road on weekends, gently introduce the idea. Maybe the beer garden wants to have events, you close the road for easier access to the beer garden. It can slowly build into something.
- JG: Easements are agriculture-focused and resource protection. In the southern portion of the Township, you have 20-acre zoning and really complements it here, it's a 20-acre site of first order streams, there's also protection of water bodies for the Brandywine, they are resource centric. At Rte. 82 and Buck Run, it is pretty much open.
- JG: If the Beagle Club becomes an open space, that would be great. If there are trails, access can come from the side road, we did a study for it a few years ago.
- RD: If there were funding requirements, it is not difficult to get funding. This would serve a wider population than just East Fallowfield; it would be joint application with Modena, and the landowner would have to be open to dialogue. There is a need for active and passive recreation, and I would be concerned if East Fallowfield got taken over by active recreation this would leave little space for passive recreation. It would be beneficial to get more property for passive recreation, like the brownfield site.
- JG: We have 15,000 visitors annually at the Laurels. You have to be a member of the Conservancy to use it. Parking is limited to 12 spots we keep it that way to enhance the serenity of the preserve.

• RD: East Fallowfield is in the Brandywine Creek Greenway initiative, hopefully something that will continue. This is a resource assisting with open space, recreational projects, and access to intelligent people like John.

This report represents the Professional's summation of the proceedings and is not a transcript. Unless written notice of any correction or clarification is received by the Professional within ten days of issue, the report shall be considered factually correct and shall become part of the official project record.

Sincerely,

Michelle Armour

SIMONE COLLINS, INC.

LANDSCAPE ARCHITECTURE

Focus Group Notes



## **MEETING NOTES**

East Fallowfield Township Open

Space, Recreation & Project:

Environmental Resources Plan

Update

Project

No.:

23002.10

Meeting

Date/

10/05/2023

Time:

11:00AM-12:00 PM

Focus Group #1

Issue Date:

04/30/2024

## ATTENDEES:

Re:

Peter Simone, Simone Collins (SC)

Pankaj Jobanputra, SC

Location: Virtual

Jeanne Berline, East Fallowfield Parks and Recreation Committee

Teri Dickinson, East Fallowfield Parks and Recreation Committee

## MEETING SUMMARY:

## **PRESENTATION**

Pankaj Jobanputra (PJ) of Simone Collins (SC) led the group through a brief presentation which included the following elements:

- Introduction
- Mission Statement, Goals & Objectives Draft
- Public Participation Update
- Benchmarking
- Parks, Open Space, Township & School District Map
- Park Service Areas / Gaps
- Potential Open Space & Rec Expansion / Acquisition
- Conceptual Trail Connections

- Review of Township Community Park Master Plan
- Discussion
- Next Steps

## **NOTES:**

#### General Comments/Questions

- Peter Simone (PS): You have one field at the top of Community Park; this may be something that needs to be addressed. At the last public meeting, we did not hear many "nos'"; maybe we interpret this as a "yes" for fields. Our inclination would be to try to move forward with adding facilities at Community Park.
- Jeanne Berline (JB): Except for dog park, I am all in.
- Terri Dickinson (TD): Concept a dog park at the W. Chester Rd. parcel.
- TD: I'm seeing an influx of affordable housing. If we are to have an influx of seniors, now is the time to address their needs by having more senior amenities close by for them to enjoy, fitness circuits, ADA accessible trails, more shade, good lighting, benches, etc.
- PS: As more people come into the Twp, there really is no opportunity to do active sports in Community Park outside of courts. These things are in the original master plan; it would be good to proceed in that direction.
- TD: A possibility would be to use half of the Wilmington Road site for open space, we support grants
  for this. The site could be used for fields, and that might be possible if we have half of the ground –
  we could put at least 1-2 pickleball courts there which would not be affecting Brooks Crossing and
  Branford Village.
- PS: We may want to look at other locations for sports fields to meet deficiencies.
- TD: The Middle School will become a K-4 school.
- TD: On any given Saturday in the summer, there were 1-2 parties in the Park pavilion. We applied for a grant for electricity and lighting on the gazebo, which would make it a better rental space.
- PS: My recollection is that the trail around the pavilion is handicap accessible, and then the trail that
  comes down from there is not handicap accessible. If you went around the pavilion, I think the curvy
  path is handicap accessible.
- TD: Have you done studies in neighboring parks to see how often courts are used?
- PS: Tennis is probably not used as often. The local government is better positioned to take care of the Mortonville site. It has a good possibility of being acquired by the Township if the supervisors approve it. The next step would be a site master plan. You could raise the elevation of the soil and plant small trees to get shade. It could be a nice, passive site or boat launch; a place to informally throw frisbee; maybe most of it could be meadow.
- PS: As Teri said, another location besides Community Park would be better for a dog park; maybe it is up at W. Chester Rd.
- JB: Disc golf would be good at the W. Chester Rd. site.
- TB: The Fieldcrest Village HOA was talking about donating land for a trail.
- PS: They seemed engaged; we talked about this. This would be good.

- TB: The Township got a grant for Newlinville traffic calming. Triple Fresh BBQ will also be moving to their new location at Sisk Farm.
- PS: We will look at the information for the Newlinville site again; maybe it could be preserved as open space.

This report represents the Professional's summation of the proceedings and is not a transcript. Unless written notice of any correction or clarification is received by the Professional within ten days of issue, the report shall be considered factually correct and shall become part of the official project record.

Sincerely,

Michelle Armour

SIMONE COLLINS, INC.

LANDSCAPE ARCHITECTURE



## **MEETING NOTES**

East Fallowfield Township Open

Project: Space, Recreation &

Focus Group #2

Environmental Resources Plan

Update

Project

No.:

23002.10

Meeting

Date/

10/05/2023 2:00-3:00 PM

Time:

Issue Date:

04/30/2024

## ATTENDEES:

Re:

Peter Simone, Simone Collins (SC)

Pankaj Jobanputra, SC

Location: Virtual

Jeanne Berline, East Fallowfield Parks and Recreation Committee

John Nielsen, Vice Chairman – East Fallowfield Board of Supervisors, East Fallowfield Environmental Advisory Committee

Rob Daniels, Manager of Community Services, Brandywine Conservancy

## MEETING SUMMARY:

#### **PRESENTATION**

Pankaj Jobanputra (PJ) of Simone Collins (SC) led the group through a brief presentation which included the following elements:

- Introduction
- Mission Statement, Goals & Objectives Draft
- Public Participation Update
- Benchmarking
- Parks, Open Space, Township & School District Map
- Park Service Areas / Gaps

- Potential Open Space & Rec Expansion / Acquisition
- Conceptual Trail Connections
- Review of Township Community Park Master Plan
- Discussion
- Next Steps

## **NOTES:**

#### General Comments/Questions

- John Nielsen (JN): Older developments do not have sidewalks.
- Peter Simone (PS): A lot of younger folks younger married couples who have moved from places like West Chester, Manayunk, or other places with sidewalks probably responded to wanting more sidewalks on the survey.
- Rob Daniels (RD): Not sure that Strasburg Rd. warrants on-road facilities because of traffic, sight lines. I think off-road is impossible because of development. If there was a desire for an east/west bike route, once you get into the park, in terms of priorities, it is very difficult. I think 98% of the cycling population is a no-go for Strasburg east of the park.
- JN: I always notice bicyclists in the early mornings.
- RD: I used to bike the Brandywine, Misty Patch is nice to ride, and I think Mortonville is primed for some kind of trail. I use Frog Hollow a lot it was a little busier when bridges were out.
- JN: We have an opportunity for connection with Caln Township; of all the ways to get to Rte. 30, the W. Chester Rd. site would be safest, key is making sure there is a sidewalk connection.
- JN: For the 30 acres that are there, DCNR can send a forester to identify what invasives are there.
- PS: They may provide some kind of service like that.
- RD: The forester of the region can send someone out to look at the trees and do a simple woodland assessment.
- JN: There is an abandoned property there which has been vacant for 3 years. Also, there's a road called Rhoda Lane, which could provide access to the site. Of all the parcels we have, this W. Chester Rd. site is a decent size for a preserve, or walking trail, try to improve to its most sustainable and highest use.
- PS: Think additional trails could be warranted. The W. Chester Rd. site has also been mentioned as a possible location for a dog park.
- RD: Could there be meadows or pollinator gardens here?
- JN: You would be getting rid of mowing 5-15 acres, plus you have the added benefits of meadows it would be a win-win.
- RD: This site has a lot of opportunities. If the site adjacent to the Goosetown Rd site becomes
  available, maybe it could be used for something. Regarding passive and active recreation, we are
  looking at how Community Park can fulfill active recreation needs. We will look at other sites and
  see whether these sites can fulfill active and passive recreation needs. If farmland along Rte. 82
  could be acquired, it could be used for fields.

- PS: I think we have to see the willingness for acquisition of new ground. If the farm was marked on the Township's Official Map as open space, you would have more of a say as to how this gets developed. We are exploring a side trail along Rte. 82. There is a lot of topography at the Goosetown Rd parcel. We also have the school district site where a new school will be built can they develop fields? Also, could 5 of the 10 acres of the Wilmington Rd. site be used as sports fields? How do you pay for all this? It is great to get grants, and some communities also pass an Earned Income Tax (EIT) for open space and maintenance.
- JN: From the surveys we did, the number #1 thing we needed, other than a food store, was a car dealership; the survey asked about types of businesses that would do well.
- PS: You could add the parcel as a piece of open space on the Official Map, which might give you a little more leverage; if we want to develop an off-road trail here, this becomes part of the land development plan.
- PS: If you want to have leverage with developers, putting a site on the Official Map is a way to give yourself more options
- Jeanne Berline (JB): Are easements guaranteed by property owners?
- RD: Yes, easements on the map are preserved in perpetuity.
- PS: Thinking about conserved lands, do you know the process of trying to negotiate trail easements along the perimeter?
- RD: I cannot think of an example of us doing that, that might be an issue with agricultural easement, will not allow them unless they already exist. You will not put a trail on an agricultural easement. An agricultural easement is not the same as Agricultural Security Area (ASA). It is similar to a conservation easement and permanently protects the land and requires it to be farmed. ASA is just protection that enables farmers to do their business without nuisances.
- PS: If Connell is getting rid of (the brownfield) property, you have to maintain it in perpetuity.
- JN: Mill Trail is it still active?
- RD: It could be reignited. Modena has limited resources and think it would be a huge benefit to them. If Connell wants to get rid of one property, maybe they want to get rid of the other. This would be an opportunity for a great municipal partnership.
- PS: The hurdle is maintenance. Maybe someone like the William Penn Foundation will fund reuse of the site. Maintenance is a long-term responsibility. Maintenance should be relatively minimal. I do not know what funding might be available for emergency repairs I think you would want to get Redevelopment Assistance Capital Program (RACP) money.
- RD: Partnership with Modena would be beneficial: it is an underserved community.
- JN: For most trails you want to have something like a destination.
- PS: If you can have a trail with a destination that would be great; there could also be trail loops –
   sometimes they do not connect anywhere, or eventually they connect.
- JB: I walk trails to walk trails.
- RD: The Outfitters have a summer beer garden.
- JN: To me, I like "sustainable" rather than "passive.". With things like activities in the park, like bocce, I'm leaning towards baby steps. If people want something a little more like pickleball, that is step 2.

This report represents the Professional's summation of the proceedings and is not a transcript. Unless written notice of any correction or clarification is received by the Professional within ten days of issue, the report shall be considered factually correct and shall become part of the official project record.

Sincerely,

Michelle Armour

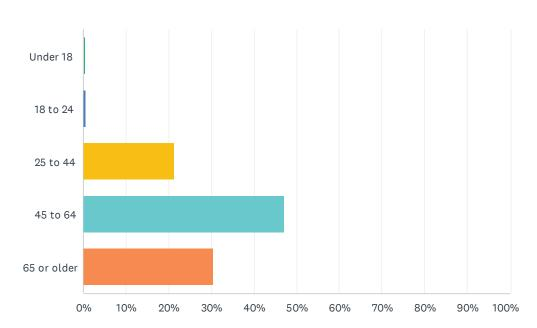
SIMONE COLLINS, INC.

LANDSCAPE ARCHITECTURE

Online
Public
Participation
Survey Results

## Q1 What is your age?

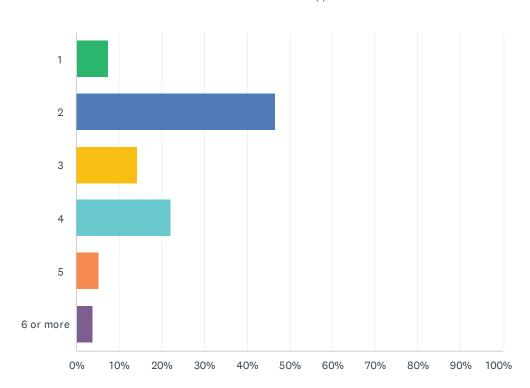
Answered: 424 Skipped: 7



ANSWER CHOICES	RESPONSES	
Under 18	0.47%	2
18 to 24	0.71%	3
25 to 44	21.23%	90
45 to 64	47.17%	200
65 or older	30.42%	129
TOTAL		424

## Q2 How many people currently live in your household?

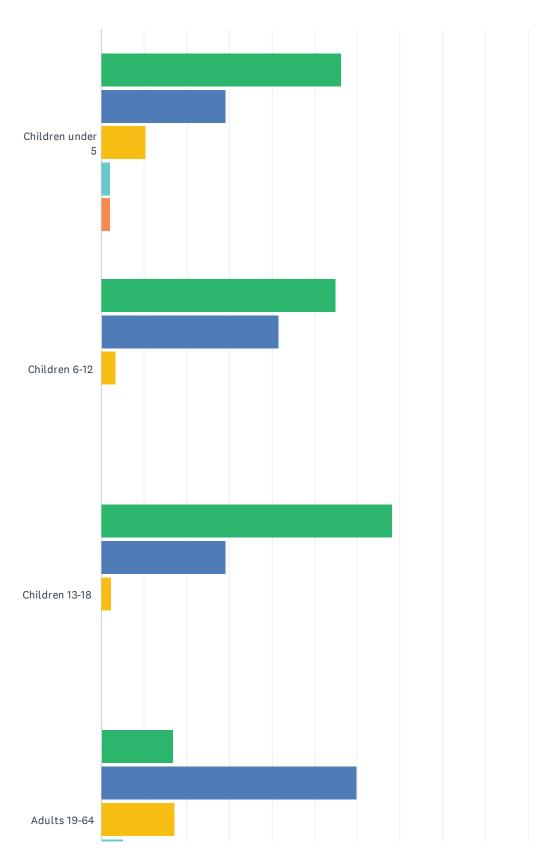




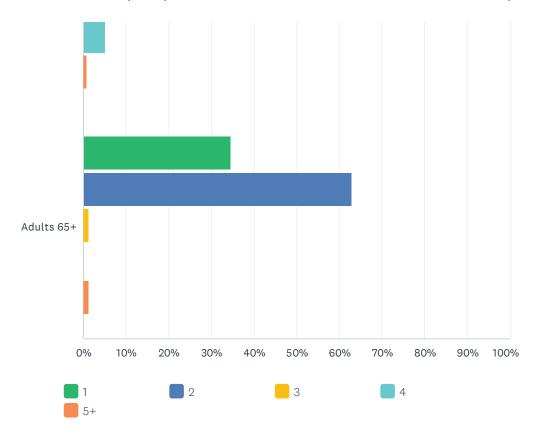
ANSWER CHOICES	RESPONSES
1	7.55% 32
2	46.70% 198
3	14.39% 61
4	22.17% 94
5	5.42% 23
6 or more	3.77% 16
TOTAL	424

## Q3 Please indicate how many people of each age group currently live in your household



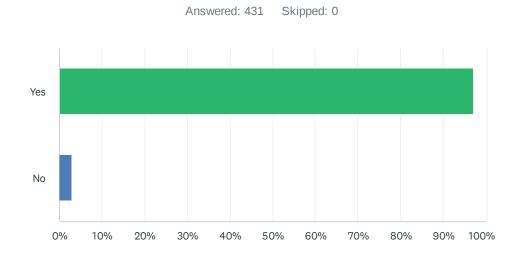


East Fallowfield Open Space, Recreation & Environmental Resources Plan Update



	1	2	3	4	5+	TOTAL	WEIGHTED AVERAGE	
Children under 5	56.25%	29.17%	10.42%	2.08%	2.08%			
	27	14	5	1	1	48		1.65
Children 6-12	55.00%	41.67%	3.33%	0.00%	0.00%			
	33	25	2	0	0	60		1.48
Children 13-18	68.29%	29.27%	2.44%	0.00%	0.00%			
	56	24	2	0	0	82		1.34
Adults 19-64	16.88%	59.87%	17.20%	5.10%	0.96%			
	53	188	54	16	3	314		2.13
Adults 65+	34.62%	62.82%	1.28%	0.00%	1.28%			
	54	98	2	0	2	156		1.71

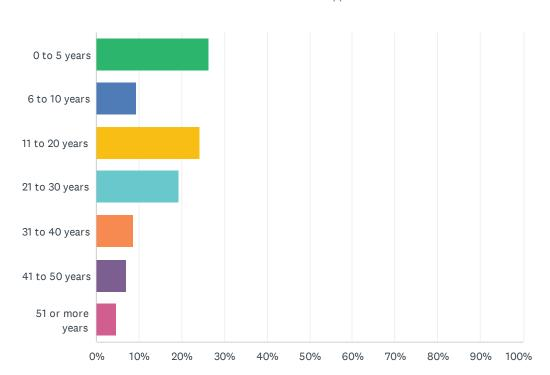
## Q4 Are you a resident of East Fallowfield Township?



ANSWER CHOICES	RESPONSES	
Yes	96.98%	418
No	3.02%	13
TOTAL		431

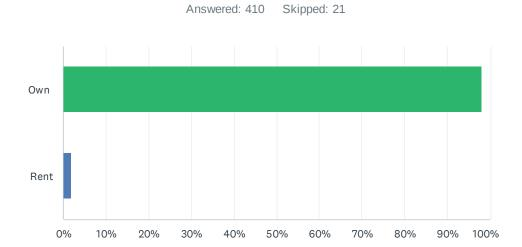
## Q5 If you live in East Fallowfield, how long have you lived in the Township?





ANSWER CHOICES	RESPONSES	
0 to 5 years	26.46%	109
6 to 10 years	9.47%	39
11 to 20 years	24.27%	100
21 to 30 years	19.42%	80
31 to 40 years	8.74%	36
41 to 50 years	7.04%	29
51 or more years	4.61%	19
TOTAL		412

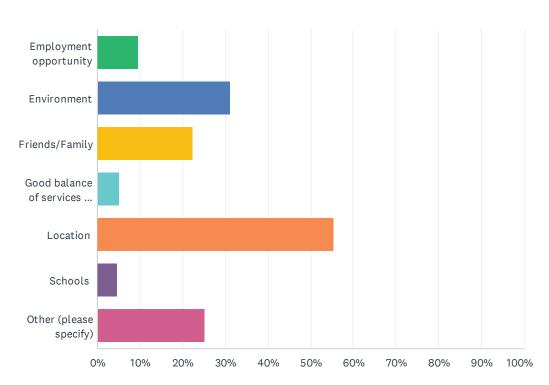
## Q6 Do you own or rent your place of residence?



ANSWER CHOICES	RESPONSES	
Own	98.05%	402
Rent	1.95%	8
TOTAL		410

## Q7 If you are a resident of East Fallowfield Township, why did you choose to move here? (Please check all that apply.)





ANSWER CHOICES	RESPONSES	
Employment opportunity	9.56%	39
Environment	31.13%	127
Friends/Family	22.30%	91
Good balance of services for residents' tax dollars	5.15%	21
Location	55.39%	226
Schools	4.66%	19
Other (please specify)	25.25%	103
Total Respondents: 408		

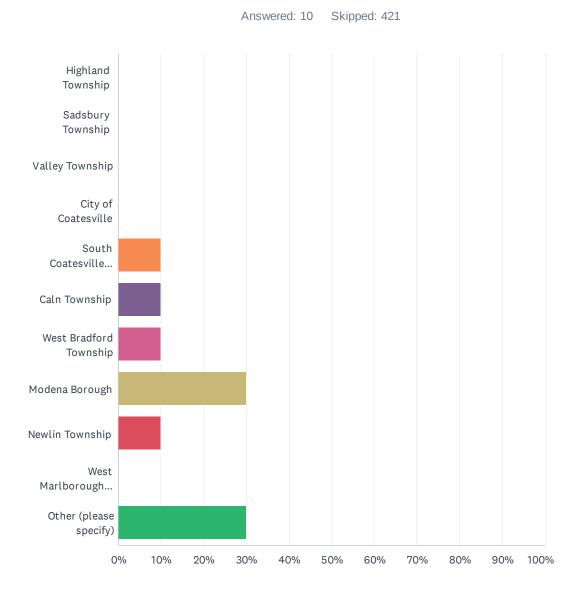
#	OTHER (PLEASE SPECIFY)	DATE
1	Open space, peaceful community	2/17/2024 12:41 PM
2	Affordability	2/15/2024 2:32 PM
3	New bulid	2/14/2024 1:55 PM
4	Quiet and taxes are good for the property we had back in 2013.	2/5/2024 6:55 PM
5	wanted some peace and quiet from urban strife	2/5/2024 4:04 PM

6	More open space	2/5/2024 6:04 AM
7	Affordable housing	2/4/2024 9:18 PM
8	Housing prices	2/4/2024 8:00 PM
9	open space, country setting	2/4/2024 4:41 PM
10	We could not afford Downingtown.	2/4/2024 3:56 PM
11	Rural area with no traffic	2/4/2024 3:31 PM
12	Cost of housing vs Downingtown	2/4/2024 3:02 PM
13	Open space	2/4/2024 2:54 PM
14	Specific house	2/4/2024 12:31 PM
15	Home prices at the time	2/4/2024 11:54 AM
16	Liked the rual feel of the township	2/4/2024 9:32 AM
17	Increased size of our home	2/4/2024 9:17 AM
18	Real estate cost	2/4/2024 9:09 AM
19	Near horse stables	2/2/2024 6:29 AM
20	Affordable homes	1/17/2024 8:51 AM
21	born here, family has been here over 200 years	12/14/2023 7:03 PM
22	Affordable housing	10/29/2023 3:40 PM
23	Cost	10/28/2023 12:58 PM
24	Born here	10/27/2023 6:32 PM
25	Affordable homes	10/26/2023 5:44 PM
26	Moved here when I married - husband already lived in East Fallowfield Township.	10/9/2023 6:57 PM
27	lowest costs	10/6/2023 2:16 PM
28	New house opportunity	9/29/2023 11:16 AM
29	affordable	9/28/2023 12:49 PM
30	The house and neighborhood	9/28/2023 10:49 AM
31	Neighborhood	9/27/2023 7:35 PM
32	Affordable home price	9/27/2023 7:07 PM
33	significant other	9/27/2023 5:12 PM
34	Affordable. In 1989	9/27/2023 3:31 PM
35	Being able to affoord/buy a single home.	9/27/2023 2:57 PM
36	open space	9/27/2023 2:52 PM
37	low key and relaxed governance (which seems to be changing lately)	9/27/2023 2:46 PM
38	Low Tax Basis and Less Intrusive Ordinances	9/27/2023 2:36 PM
39	house was the right price and we liked the natural environment. NOT happy about the super high school taxes with a poorly rated school system.	9/25/2023 11:06 AM
40	no	9/24/2023 7:38 PM
41	Liked the house!	9/24/2023 8:03 AM
42	housing costs	9/22/2023 7:37 PM
43	I urgently need a house.	9/21/2023 9:38 AM

44	I couldn't afford WC or downingtown and I liked the neighborhood	9/19/2023 7:50 AM
45	Flat ground, nice 4 bedroom house decent price	9/16/2023 12:28 PM
46	Price of home, spacious property	9/15/2023 10:09 PM
47	All the open spaces are beautiful.	9/15/2023 7:29 PM
48	High tax rates	9/15/2023 5:18 PM
49	The particular residence	9/15/2023 9:14 AM
50	To get away from overcrowded neighborhoods and community. I lived in the city for 45 years.	9/11/2023 4:54 PM
51	Rural location	9/8/2023 6:27 AM
52	More affordable housing with land	8/3/2023 1:58 PM
53	More affordable than other areas 15 years ago.	7/31/2023 3:51 PM
54	Lived here my whole life	7/27/2023 11:52 PM
55	Rural	7/27/2023 10:55 PM
56	Had property on which to build.	7/27/2023 12:37 PM
57	Affordability	7/26/2023 12:50 PM
58	good balance of open space, agriculture, and residential areas	7/24/2023 6:39 PM
59	cost of housing compared to West Chester, Downingtown, Exton	7/19/2023 9:31 AM
60	Great home price value	7/16/2023 7:57 PM
61	Affordable land in 1979	7/13/2023 1:46 PM
62	Open space	7/13/2023 1:21 PM
63	It had affordable housing at the time and I knew we wouldn't be using CASD so location was good	7/13/2023 8:24 AM
64	Affordable housing 20+ years ago - new construction	7/12/2023 2:15 PM
65	Affordable homes with space	7/12/2023 8:48 AM
66	Transferred to area real estate showed house	7/12/2023 8:28 AM
67	housing choices	7/12/2023 7:59 AM
68	Housing opportunity	7/11/2023 4:34 PM
69	The home was desirable.	7/11/2023 4:05 PM
70	I was born on the original land grant from 1736 Valley Twp & East Fallowfield Township	7/11/2023 3:40 PM
71	Large single family home plots	7/11/2023 12:53 PM
72	liked the housing development	7/11/2023 12:19 PM
73	Cost of living (lower). We like the rural look and feel of the township.	7/11/2023 11:55 AM
74	Able to afford the home we really wanted	7/11/2023 11:51 AM
75	Lakes	7/11/2023 11:44 AM
76	new house with master on main level	7/11/2023 11:40 AM
77	Born here	7/11/2023 11:05 AM
78	Moved here when I married. My husband was already a resident.	7/11/2023 10:38 AM
79	My dad passed so we moved in.	7/11/2023 9:55 AM
80	Affordable housing	7/11/2023 9:34 AM
81	affordability at the time.	7/11/2023 9:29 AM

82	grew up here	7/11/2023 9:08 AM
83	Larger home and Police Dept.	7/11/2023 8:58 AM
84	house	7/11/2023 8:50 AM
85	open spaces, quiet rural community	7/11/2023 8:50 AM
86	Price of houses	7/11/2023 8:40 AM
87	Cheap house options	7/11/2023 8:38 AM
88	It was more affordable than Delaware County.	7/11/2023 8:33 AM
89	Open space, country atmosphere	7/11/2023 8:29 AM
90	Lower property cost vs other areas	7/11/2023 8:26 AM
91	Price of home	7/11/2023 8:23 AM
92	where we found an affordable house	7/11/2023 8:16 AM
93	I was born and raised here and chose to stay	6/30/2023 6:59 AM
94	House Affordability	6/29/2023 11:09 PM
95	Good area to raise family.	6/29/2023 3:01 PM
96	Built a new home in a nice new development.	6/29/2023 12:47 PM
97	Price of housing	6/27/2023 10:53 PM
98	affordability	6/27/2023 5:54 AM
99	Cheaper Housing	6/27/2023 4:57 AM
100	Loved the house	6/26/2023 9:23 PM
101	Size of property purchased	6/26/2023 9:14 PM
102	Cost of home and land	6/26/2023 7:33 PM
103	Family property for almost 100 years	6/26/2023 6:41 PM

## Q8 If you are not a resident of East Fallowfield Township, what is the name of the municipality you live in?

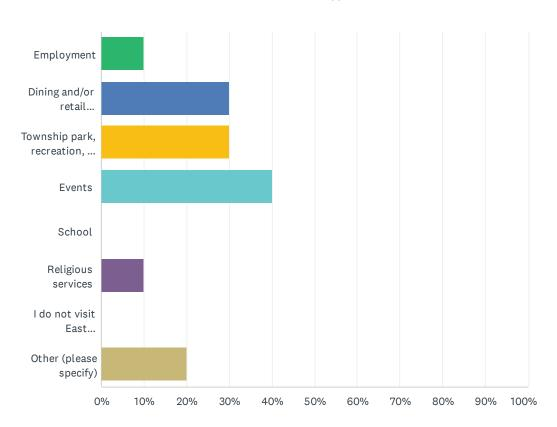


ANSWER CHOICES	RESPONSES	
Highland Township	0.00%	0
Sadsbury Township	0.00%	0
Valley Township	0.00%	0
City of Coatesville	0.00%	0
South Coatesville Borough	10.00%	1
Caln Township	10.00%	1
West Bradford Township	10.00%	1
Modena Borough	30.00%	3
Newlin Township	10.00%	1
West Marlborough Township	0.00%	0
Other (please specify)	30.00%	3
TOTAL		10

#	OTHER (PLEASE SPECIFY)	DATE
1	N/a	8/29/2023 1:18 PM
2	Londonderry	7/11/2023 11:08 AM
3	New Castle County, Delaware	7/7/2023 2:06 PM

## Q9 If you are not a resident of East Fallowfield Township, what are the primary reasons you visit? (Please check all that apply.)

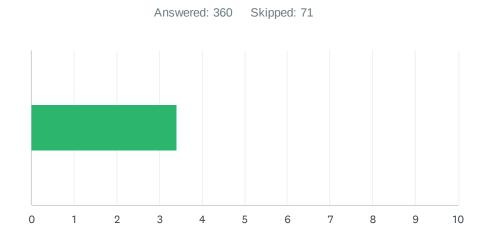




ANSWER CHOICES	RESPONSES	
Employment	10.00%	1
Dining and/or retail goods/services	30.00%	3
Township park, recreation, and open space	30.00%	3
Events	40.00%	4
School	0.00%	0
Religious services	10.00%	1
I do not visit East Fallowfield Township	0.00%	0
Other (please specify)	20.00%	2
Total Respondents: 10		

#	OTHER (PLEASE SPECIFY)	DATE
1	The township line runs through my house and that's where the shitter is	9/1/2023 7:49 PM
2	Visit friends	8/29/2023 8:02 AM

# Q10 Please rate, on a scale of 1 to 5, how your general household's recreational and open space needs are being met in or around East Fallowfield Township.



ANSVILK	CHOICES	AVERAGE NUMBER		TOTAL NUMBER	RESPONSES	
			3	1,230		360
Total Resp	oondents: 360					
#					DATE	
1	4				2/19/2024 7:19 AM	
2	5				2/17/2024 12:44 PN	Л
3	2				2/15/2024 7:54 PM	
4	2				2/15/2024 7:47 PM	
5	2				2/15/2024 4:47 PM	
6	5				2/15/2024 2:38 PM	
7	3				2/15/2024 7:55 AM	
8	4				2/15/2024 2:06 AM	
9	3				2/15/2024 12:18 AN	Л
10	4				2/14/2024 2:43 PM	
11	3				2/14/2024 2:40 PM	
12	3				2/14/2024 1:58 PM	
13	3				2/14/2024 12:40 PN	Л
14	4				2/12/2024 8:34 PM	
15	1				2/7/2024 2:37 PM	
16	3				2/7/2024 6:52 AM	
17	3				2/5/2024 6:58 PM	
18	3				2/5/2024 4:07 PM	

19	3	2/5/2024 3:01 PM
20	1	2/5/2024 8:07 AM
21	3	2/5/2024 7:30 AM
22	3	2/5/2024 6:07 AM
23	5	2/4/2024 9:24 PM
24	3	2/4/2024 8:10 PM
25	4	2/4/2024 8:05 PM
26	3	2/4/2024 4:45 PM
27	3	2/4/2024 4:37 PM
28	3	2/4/2024 4:04 PM
29	2	2/4/2024 3:34 PM
30	3	2/4/2024 3:33 PM
31	4	2/4/2024 3:32 PM
32	5	2/4/2024 3:17 PM
33	3	2/4/2024 3:06 PM
34	3	2/4/2024 3:04 PM
35	2	2/4/2024 2:25 PM
36	3	2/4/2024 2:20 PM
37	3	2/4/2024 1:50 PM
38	4	2/4/2024 1:24 PM
39	4	2/4/2024 12:58 PM
40	3	2/4/2024 12:34 PM
41	3	2/4/2024 12:05 PM
42	4	2/4/2024 12:04 PM
43	5	2/4/2024 11:31 AM
44	3	2/4/2024 10:53 AM
45	3	2/4/2024 10:31 AM
46	3	2/4/2024 10:15 AM
47	3	2/4/2024 10:10 AM
48	4	2/4/2024 10:04 AM
49	3	2/4/2024 9:59 AM
50	4	2/4/2024 9:48 AM
51	4	2/4/2024 9:48 AM
52	4	2/4/2024 9:45 AM
53	5	2/4/2024 9:45 AM
54	3	2/4/2024 9:44 AM
55	3	2/4/2024 9:44 AM
55		

57	3	2/4/2024 9:32 AM
58	3	2/4/2024 9:32 AM
59	3	2/4/2024 9:26 AM
60	3	2/4/2024 9:23 AM
61	3	2/4/2024 9:20 AM
62	5	2/4/2024 9:14 AM
63	1	2/4/2024 9:13 AM
64	3	2/3/2024 2:30 PM
65	5	2/2/2024 6:33 AM
66	3	1/29/2024 4:28 PM
67	3	1/20/2024 9:02 PM
68	4	1/20/2024 12:20 PM
69	3	1/18/2024 8:08 PM
70	4	1/17/2024 8:56 AM
71	4	1/17/2024 8:20 AM
72	5	1/11/2024 9:41 PM
73	5	1/8/2024 8:17 AM
74	4	1/7/2024 7:41 PM
75	3	1/7/2024 9:41 AM
76	5	1/5/2024 4:44 PM
77	3	1/4/2024 10:42 PM
78	3	12/30/2023 8:48 PM
79	1	12/29/2023 2:27 PM
80	2	12/18/2023 11:30 AM
81	5	12/14/2023 7:07 PM
82	1	12/2/2023 2:42 PM
83	3	12/1/2023 9:04 PM
84	5	11/27/2023 12:10 PM
85	3	11/25/2023 10:11 AM
86	4	11/20/2023 7:25 PM
87	2	11/13/2023 8:05 PM
88	3	11/1/2023 10:01 AM
89	3	10/31/2023 5:15 PM
90	2	10/31/2023 2:12 PM
91	4	10/30/2023 5:18 PM
92	5	10/29/2023 3:43 PM
93	4	10/28/2023 4:52 PM
94	3	10/28/2023 1:05 PM

95	3	10/28/2023 8:16 AM
96	4	10/27/2023 6:43 PM
97	3	10/27/2023 5:38 PM
98	4	10/26/2023 9:42 PM
99	2	10/26/2023 8:52 PM
100	3	10/26/2023 5:49 PM
101	3	10/26/2023 3:50 PM
102	3	10/13/2023 10:44 PM
103	5	10/9/2023 7:36 PM
104	3	10/9/2023 7:01 PM
105	3	10/9/2023 3:44 PM
106	3	10/5/2023 6:02 PM
107	1	9/29/2023 1:53 PM
108	3	9/29/2023 11:26 AM
109	1	9/28/2023 6:15 PM
110	5	9/28/2023 3:41 PM
111	3	9/28/2023 12:52 PM
112	3	9/28/2023 11:08 AM
113	4	9/28/2023 9:42 AM
114	3	9/28/2023 9:21 AM
115	3	9/28/2023 7:19 AM
116	2	9/27/2023 9:44 PM
117	4	9/27/2023 9:22 PM
118	3	9/27/2023 7:40 PM
119	3	9/27/2023 7:16 PM
120	5	9/27/2023 7:10 PM
121	5	9/27/2023 6:27 PM
122	2	9/27/2023 6:11 PM
123	5	9/27/2023 6:02 PM
124	5	9/27/2023 5:16 PM
125	5	9/27/2023 5:08 PM
126	1	9/27/2023 4:34 PM
127	3	9/27/2023 4:33 PM
128	5	9/27/2023 4:17 PM
129	4	9/27/2023 3:35 PM
130	4	9/27/2023 3:19 PM
131	3	9/27/2023 3:00 PM
132	3	9/27/2023 2:58 PM

133	5	9/27/2023 2:55 PM
134	3	9/27/2023 2:51 PM
135	3	9/27/2023 2:38 PM
136	3	9/27/2023 2:36 PM
137	3	9/25/2023 11:13 AM
138	1	9/24/2023 7:45 PM
139	3	9/24/2023 8:06 AM
140	4	9/23/2023 8:05 AM
141	3	9/22/2023 7:39 PM
142	3	9/22/2023 9:29 AM
143	5	9/21/2023 9:41 AM
144	4	9/20/2023 1:27 PM
145	3	9/20/2023 10:56 AM
146	2	9/19/2023 10:16 AM
147	3	9/19/2023 9:25 AM
148	4	9/19/2023 7:56 AM
149	1	9/18/2023 2:37 PM
150	1	9/18/2023 1:15 PM
151	3	9/18/2023 12:02 PM
152	4	9/17/2023 1:31 PM
153	5	9/16/2023 5:52 PM
154	5	9/16/2023 12:33 PM
155	4	9/16/2023 8:02 AM
156	2	9/15/2023 10:14 PM
157	3	9/15/2023 8:01 PM
158	5	9/15/2023 7:36 PM
159	5	9/15/2023 4:21 PM
160	3	9/15/2023 9:20 AM
161	5	9/12/2023 4:30 PM
162	3	9/12/2023 9:35 AM
163	5	9/11/2023 4:59 PM
164	3	9/10/2023 4:58 PM
165	3	9/10/2023 3:26 PM
166	3	9/9/2023 8:32 PM
167	3	9/8/2023 10:42 PM
168	5	9/8/2023 6:15 PM
169	3	9/8/2023 1:16 PM
170	2	9/8/2023 8:53 AM

171	4	9/8/2023 8:22 AM
172	3	9/8/2023 8:13 AM
173	2	9/8/2023 7:56 AM
174	4	9/8/2023 7:46 AM
175	4	9/8/2023 7:39 AM
176	5	9/8/2023 6:31 AM
177	3	9/8/2023 5:09 AM
178	5	9/7/2023 1:17 PM
179	5	9/1/2023 9:44 PM
180	5	9/1/2023 7:49 PM
181	5	8/30/2023 2:05 PM
182	4	8/29/2023 10:10 PM
183	5	8/29/2023 8:08 AM
184	3	8/28/2023 1:31 PM
185	3	8/23/2023 12:29 PM
186	5	8/23/2023 5:37 AM
187	1	8/19/2023 12:20 PM
188	3	8/16/2023 6:13 PM
189	1	8/16/2023 2:52 PM
190	5	8/14/2023 8:29 AM
191	2	8/8/2023 7:15 PM
192	5	8/7/2023 6:31 PM
193	3	8/7/2023 12:48 PM
194	3	8/6/2023 10:47 AM
195	5	8/5/2023 11:31 AM
196	4	8/3/2023 2:00 PM
197	2	7/31/2023 6:50 PM
198	3	7/31/2023 3:56 PM
199	5	7/31/2023 11:41 AM
200	3	7/29/2023 9:53 AM
201	3	7/27/2023 11:58 PM
202	5	7/27/2023 1:11 PM
203	5	7/27/2023 1:09 PM
204	4	7/27/2023 1:09 PM
205	5	7/27/2023 1:01 PM
206	2	7/27/2023 12:55 PM
207	5	7/27/2023 11:43 AM
208	3	7/26/2023 12:54 PM

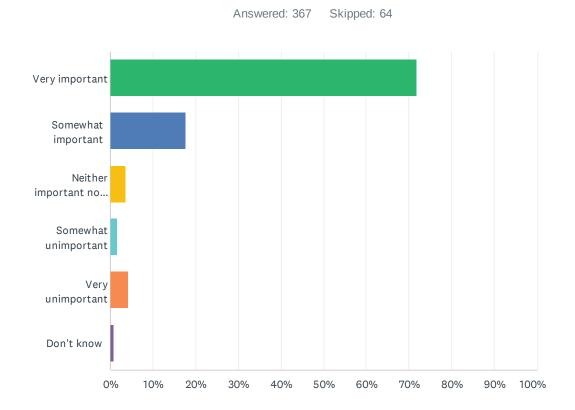
209	4	7/24/2023 6:44 PM
210	3	7/21/2023 3:11 PM
210		7/21/2023 3.11 PM 7/20/2023 7:21 PM
	2	
212	4	7/20/2023 7:16 PM
213	3	7/19/2023 9:35 AM
214	5	7/19/2023 7:24 AM
215	3	7/18/2023 6:10 PM
216	3	7/18/2023 7:21 AM
217	3	7/17/2023 1:15 PM
218	3	7/16/2023 9:05 PM
219	3	7/16/2023 8:01 PM
220	2	7/16/2023 7:35 PM
221	2	7/15/2023 7:42 AM
222	4	7/14/2023 9:05 PM
223	3	7/14/2023 7:49 PM
224	3	7/14/2023 7:25 PM
225	3	7/14/2023 11:51 AM
226	5	7/14/2023 8:03 AM
227	3	7/14/2023 7:54 AM
228	4	7/13/2023 8:13 PM
229	5	7/13/2023 1:38 PM
230	4	7/13/2023 1:24 PM
231	2	7/12/2023 8:52 PM
232	3	7/12/2023 7:02 PM
233	3	7/12/2023 2:19 PM
234	3	7/12/2023 2:14 PM
235	3	7/12/2023 1:37 PM
236	5	7/12/2023 12:46 PM
237	4	7/12/2023 11:06 AM
238	4	7/12/2023 9:53 AM
239	4	7/12/2023 9:27 AM
240	3	7/12/2023 8:53 AM
241	3	7/12/2023 8:36 AM
242	3	7/12/2023 8:31 AM
243	2	7/12/2023 8:04 AM
244	5	7/12/2023 7:55 AM
245	3	7/11/2023 9:52 PM
246	3	7/11/2023 9:33 PM
		., 11, 1020 0.00 1 101

247	3	7/11/2023 8:00 PM
248	4	7/11/2023 7:42 PM
249	4	7/11/2023 5:57 PM
250	5	7/11/2023 5:46 PM
251	5	7/11/2023 5:41 PM
252	2	7/11/2023 5:26 PM
253	3	7/11/2023 5:09 PM
254	5	7/11/2023 4:58 PM
255	4	7/11/2023 4:43 PM
256	3	7/11/2023 4:26 PM
257	3	7/11/2023 4:23 PM
258	4	7/11/2023 4:18 PM
259	4	7/11/2023 4:10 PM
260	3	7/11/2023 3:51 PM
261	4	7/11/2023 3:18 PM
262	3	7/11/2023 2:50 PM
263	1	7/11/2023 2:33 PM
264	3	7/11/2023 2:23 PM
265	3	7/11/2023 2:14 PM
266	3	7/11/2023 1:52 PM
267	4	7/11/2023 1:46 PM
268	5	7/11/2023 1:28 PM
269	3	7/11/2023 12:57 PM
270	5	7/11/2023 12:52 PM
271	3	7/11/2023 12:23 PM
272	3	7/11/2023 12:03 PM
273	5	7/11/2023 12:01 PM
274	2	7/11/2023 11:59 AM
275	3	7/11/2023 11:46 AM
276	3	7/11/2023 11:43 AM
277	3	7/11/2023 11:38 AM
278	3	7/11/2023 11:34 AM
279	4	7/11/2023 11:10 AM
280	3	7/11/2023 11:08 AM
281	3	7/11/2023 10:47 AM
282	3	7/11/2023 10:45 AM
283	4	7/11/2023 10:40 AM
284	3	7/11/2023 10:26 AM

285	3	7/11/2023 10:24 AM
286	4	7/11/2023 10:11 AM
287	3	7/11/2023 10:04 AM
288	5	7/11/2023 10:01 AM
289	1	7/11/2023 9:49 AM
290	3	7/11/2023 9:37 AM
291	2	7/11/2023 9:37 AM
292	4	7/11/2023 9:37 AW
293	3	7/11/2023 9:33 AM
294	5	7/11/2023 9:26 AM
295	1	7/11/2023 9:20 AM
296	1	7/11/2023 9:19 AM
297	3	7/11/2023 9:15 AM
298	3	7/11/2023 9:11 AM
299	2	7/11/2023 9:10 AM
300	5	7/11/2023 9:01 AM
301	5	7/11/2023 8:56 AM
302	3	7/11/2023 8:46 AM
303	3	7/11/2023 8:45 AM
304	3	7/11/2023 8:43 AM
305	4	7/11/2023 8:41 AM
306	3	7/11/2023 8:39 AM
307	3	7/11/2023 8:36 AM
308	3	7/11/2023 8:36 AM
309	2	7/11/2023 8:36 AM
310	5	7/11/2023 8:35 AM
311	5	7/11/2023 8:34 AM
312	3	7/11/2023 8:33 AM
313	4	7/11/2023 8:32 AM
314	2	7/11/2023 8:31 AM
315	3	7/11/2023 8:28 AM
316	3	7/11/2023 8:27 AM
317	3	7/11/2023 8:27 AM
318	4	7/11/2023 8:26 AM
319	3	7/11/2023 8:26 AM
320	3	7/11/2023 8:23 AM
321	3	7/11/2023 8:21 AM
322	3	7/11/2023 8:19 AM

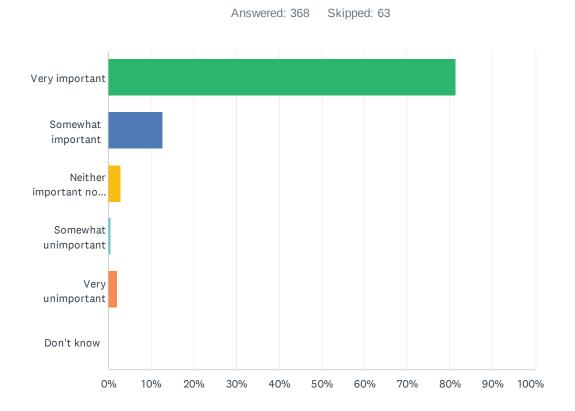
323	4	7/11/2023 8:19 AM
324	5	7/11/2023 8:18 AM
325	4	7/11/2023 8:18 AM
326	3	7/7/2023 2:49 PM
327	3	7/5/2023 8:38 PM
328	3	7/5/2023 7:48 PM
329	4	7/2/2023 9:56 PM
330	5	6/30/2023 4:03 PM
331	3	6/30/2023 8:48 AM
332	5	6/30/2023 7:10 AM
333	4	6/29/2023 8:02 PM
334	3	6/29/2023 4:55 PM
335	3	6/29/2023 3:06 PM
336	3	6/29/2023 1:44 PM
337	3	6/29/2023 12:50 PM
338	4	6/29/2023 12:40 PM
339	5	6/29/2023 12:32 PM
340	3	6/29/2023 12:31 PM
341	3	6/28/2023 1:37 PM
342	3	6/27/2023 11:48 PM
343	3	6/27/2023 10:58 PM
344	3	6/27/2023 10:16 PM
345	4	6/27/2023 6:55 PM
346	3	6/27/2023 1:50 PM
347	5	6/27/2023 5:56 AM
348	4	6/27/2023 5:04 AM
349	5	6/26/2023 9:31 PM
350	3	6/26/2023 9:27 PM
351	3	6/26/2023 9:21 PM
352	3	6/26/2023 8:54 PM
353	4	6/26/2023 8:51 PM
354	3	6/26/2023 7:45 PM
355	5	6/26/2023 6:46 PM
356	5	6/26/2023 5:17 PM
357	4	6/26/2023 4:50 PM
358	4	6/26/2023 4:09 PM
359	3	6/26/2023 4:04 PM
360	4	6/26/2023 1:35 PM

## Q11 In general, how important do you feel public parks, trails, natural areas and open spaces are to the well-being and quality of life in East Fallowfield Township?



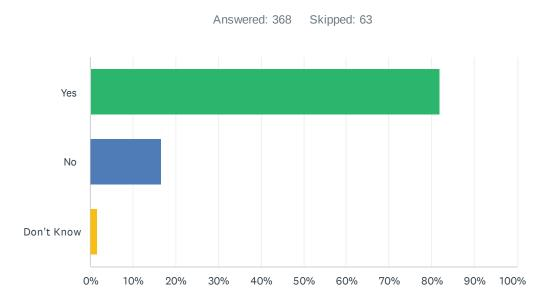
ANSWER CHOICES	RESPONSES	
Very important	71.93% 26	i4
Somewhat important	17.71% 6	35
Neither important nor unimportant	3.54% 1	.3
Somewhat unimportant	1.63%	6
Very unimportant	4.36%	<b>L</b> 6
Don't know	0.82%	3
TOTAL	36	57

### Q12 In general, how important is the conservation of natural open spaces such as waterways and wooded areas in East Fallowfield Township?



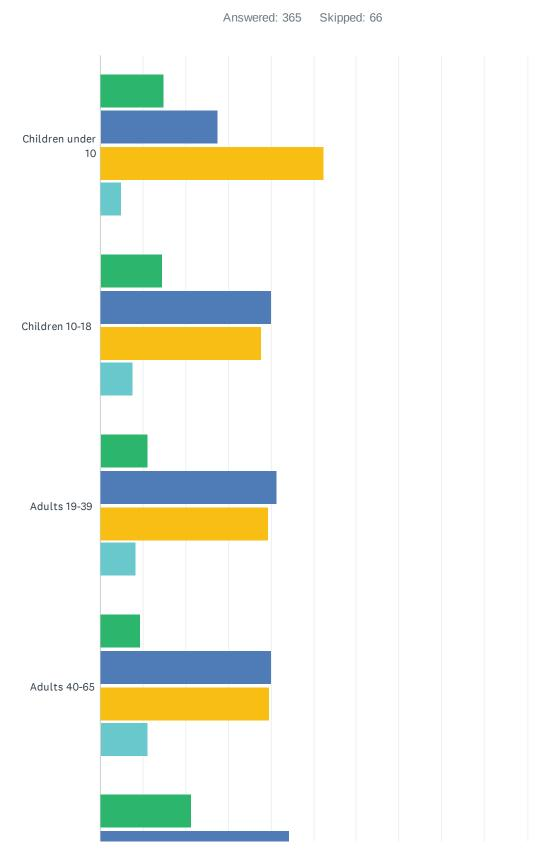
ANSWER CHOICES	RESPONSES	
Very important	81.52%	300
Somewhat important	12.77%	47
Neither important nor unimportant	2.99%	11
Somewhat unimportant	0.54%	2
Very unimportant	2.17%	8
Don't know	0.00%	0
TOTAL		368

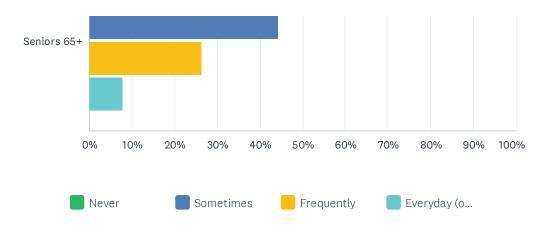
Q13 In the past 12 months, has any member of your household participated in any activities in parks, natural areas, or open spaces in or around East Fallowfield Township? This would include any recreational activity, such as walking, biking, participating in team sports, swimming, bird watching, etc.



ANSWER CHOICES	RESPONSES	
Yes	81.79% 30	1
No	16.58%	1
Don't Know	1.63%	6
TOTAL	36	8

Q14 By age group, how often have the members of your household gone to parks, trails, natural areas and open spaces in the past 12 months? (If certain age groups are not applicable, leave boxes blank.)

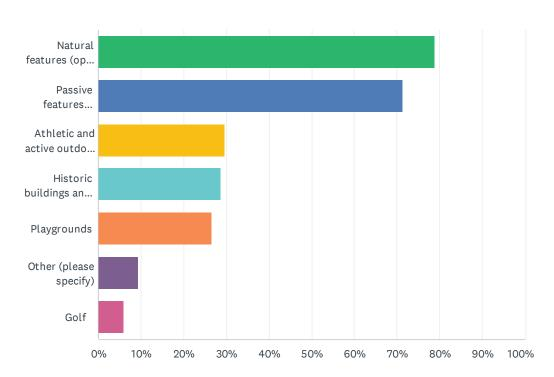




	NEVER	SOMETIMES	FREQUENTLY	EVERYDAY (OR ALMOST)	TOTAL	WEIGHTED AVERAGE
Children under 10	15.00%	27.50%	52.50%	5.00%		
	12	22	42	4	80	2.48
Children 10-18	14.44%	40.00%	37.78%	7.78%		
	13	36	34	7	90	2.39
Adults 19-39	11.01%	41.28%	39.45%	8.26%		
	12	45	43	9	109	2.45
Adults 40-65	9.36%	40.00%	39.57%	11.06%		
	22	94	93	26	235	2.52
Seniors 65+	21.43%	44.29%	26.43%	7.86%		
	30	62	37	11	140	2.21

## Q15 What are your favorite types of park features? (Please check all that apply)



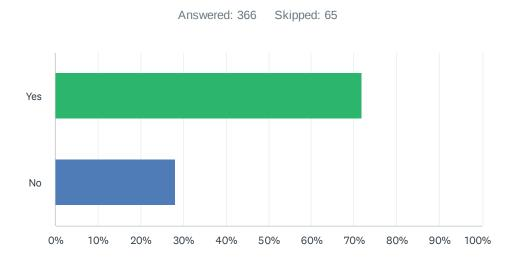


ANSWER CHOICES		
Natural features (open space, wildlife habitat, outdoor education, etc.)	78.85%	287
Passive features (trails, benches, picnic facilities, etc.)	71.43%	260
Athletic and active outdoor activities (fields, courts, pools, fitness equip, etc.)	29.67%	108
Historic buildings and facilities	28.85%	105
Playgrounds	26.65%	97
Other (please specify)	9.34%	34
Golf	6.04%	22
Total Respondents: 364		

#	OTHER (PLEASE SPECIFY)	DATE
1	Pet friendly areas	2/5/2024 6:58 PM
2	Should add a 9 hole walking golf course this would bring more income to the township like Caln.	2/5/2024 8:07 AM
3	Restrooms	2/4/2024 9:24 PM
4	woodlands	2/4/2024 4:45 PM
5	Fishing	2/4/2024 4:04 PM

6	Dog park	2/4/2024 9:14 AM
7	No more building or distributing land	1/8/2024 8:17 AM
8	Dog park	1/4/2024 10:42 PM
9	Those that do not cost taxpayer funds.	11/27/2023 12:10 PM
10	Restroom	10/28/2023 1:05 PM
11	hiking and biking and walking trails through nature	10/26/2023 8:52 PM
12	Restrooms available year round	9/27/2023 7:40 PM
13	Ease of use, anything that is easy	9/27/2023 2:51 PM
14	nearby to home, accessible w/o driving	9/20/2023 1:27 PM
15	trails mainly	9/19/2023 10:16 AM
16	Disc golf and nature trails	9/8/2023 7:56 AM
17	Eminent domain is theft	9/1/2023 7:49 PM
18	Government should not be stealing land and developers need eradicated	8/29/2023 8:08 AM
19	Events	7/31/2023 3:56 PM
20	Water feature	7/20/2023 7:21 PM
21	Fishing	7/19/2023 9:35 AM
22	disc golf	7/16/2023 7:35 PM
23	bike trails	7/12/2023 8:04 AM
24	Trails	7/11/2023 9:52 PM
25	It's great to see and understand the past agrarian purposes of past land use in East Fallowfield keeping its history intact for future residents.	7/11/2023 4:26 PM
26	splash pad/water features	7/11/2023 3:18 PM
27	Dog park!!!	7/11/2023 12:03 PM
28	We need walking/biking paths in the east side of the township. A path along west Chester rd connecting Manchester farms, providence hill, north woods and brinton station to connect with Caln township is needed so bad please look what east goshen is doing with grant money connecting so many people and neighborhoods with their trail system along Paoli pike	7/11/2023 9:49 AM
29	Dog Park	7/11/2023 9:37 AM
30	Dog park like in West Grove	7/11/2023 8:45 AM
31	Horse accessible	7/11/2023 8:19 AM
32	dog-friendly areas/enclosed dog parks	7/7/2023 2:49 PM
33	Pond	6/29/2023 3:06 PM
34	Would love to see a fenced in dog park.	6/29/2023 12:50 PM

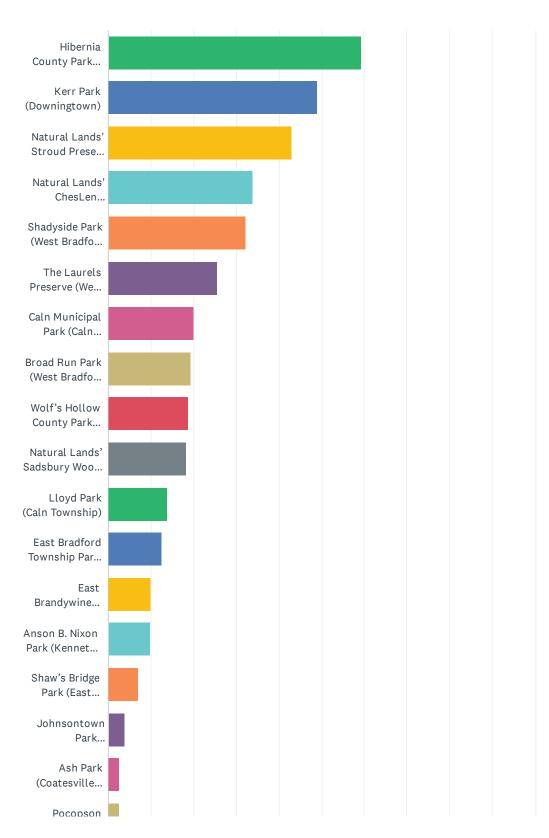
## Q16 In the past 12 months, have you visited East Fallowfield Township Park for recreation purposes?

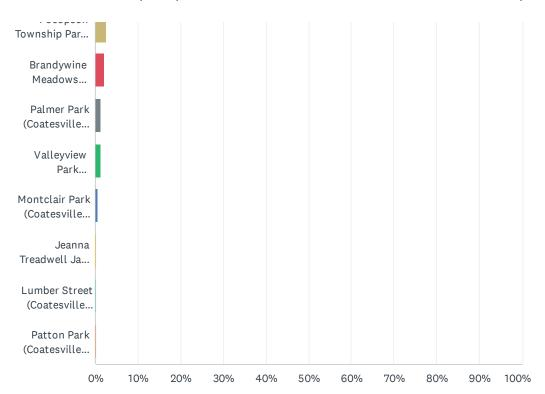


ANSWER CHOICES	RESPONSES	
Yes	71.86%	263
No	28.14%	103
TOTAL		366

# Q17 Within a 20-minute drive, which parks, natural areas, trails, or recreational facilities do you visit for recreation purposes? (Please check all that apply)







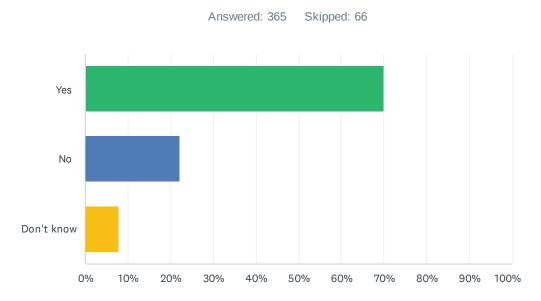
ANSWER CHOICES	RESPONSES	i
Hibernia County Park (West Caln Township)	59.18%	187
Kerr Park (Downingtown)	49.05%	155
Natural Lands' Stroud Preserve (East Bradford Township)	43.04%	136
Natural Lands' ChesLen Preserve (Newlin Township)	33.86%	107
Shadyside Park (West Bradford Township)	32.28%	102
The Laurels Preserve (West Marlborough Township)	25.63%	81
Caln Municipal Park (Caln Township)	19.94%	63
Broad Run Park (West Bradford Township)	19.30%	61
Wolf's Hollow County Park (West Sadsbury Township)	18.67%	59
Natural Lands' Sadsbury Woods Preserve (Sadsbury/West Caln Twp)	18.35%	58
Lloyd Park (Caln Township)	13.92%	44
East Bradford Township Park (East Bradford Township)	12.66%	40
East Brandywine Community Park (East Brandywine Township)	10.13%	32
Anson B. Nixon Park (Kennett Square Borough)	9.81%	31
Shaw's Bridge Park (East Bradford Township)	6.96%	22
Johnsontown Park (Downingtown)	3.80%	12
Ash Park (Coatesville/South Coatesville)	2.53%	8
Pocopson Township Park (Pocopson Township)	2.53%	8
Brandywine Meadows Preserve / Sonoco Property (West Bradford Township)	2.22%	7
Palmer Park (Coatesville/South Coatesville)	1.27%	4
Valleyview Park (Coatesville/South Coatesville)	1.27%	4
Montclair Park (Coatesville/South Coatesville)	0.63%	2
Jeanna Treadwell James Memorial Park (Coatesville/South Coatesville)	0.32%	1
Lumber Street (Coatesville/South Coatesville)	0.32%	1
Patton Park (Coatesville/South Coatesville)	0.32%	1
Total Respondents: 316		

#	OTHER (PLEASE SPECIFY)	DATE
1	Struble trail	2/17/2024 12:44 PM
2	Culbertson Park- Modena	2/16/2024 8:28 PM
3	East branch brandywine trail	2/15/2024 2:38 PM
4	French Creek State Park	2/15/2024 2:06 AM
5	Midvale Park Coatesville, Layton Park W Caln, Minch Park Parkesburg, Unionville Park Unionville	2/12/2024 8:34 PM

7         Reel Park/baseball field         2/4/2024 8.20 AM           8         The trail along 322 in Downingtown/West Chester         J/17/2024 8.20 AM           9         None         1/8/2024 8.17 AM           10         None         1/17/2023 12:10 PM           10         None         1/17/2023 12:10 PM           11         East Goshen Park         10/31/2023 5:15 PM           12         Layton Park         10/32/2023 3:43 PM           13         Chester Valley Trail         10/28/2023 3:43 PM           14         East Fallowfield Midvall, Modera. Gap, Parkesburg, Stubble Lake, and more         10/28/2023 1:59 PM           16         Sugar Bridge area, Highland Orchard area, Longwood Gardens         9/28/2023 6:15 PM           17         None         9/28/2023 9:24 AM           18         Sugarsbridge, Unionville community park         9/27/2023 9:22 AM           19         None         9/27/2023 9:22 AM           20         Sugars Bridge Walking Trail         9/22/2023 9:29 AM           21         Sugars Bridge Walking Trail         9/22/2023 9:20 AM           22         Being new to the area, I don't know the names of the many of the parks we visit.         9/26/2023 9:20 AM           24         Various arboreturns in the Delaware Valley, Okehocking, Willistown trails, Wilmington Ri			0///000/ 0 /0 //
The trail along 322 in Downingtown/West Chester	6		
9         None         1/8/2024 8:17 AM           10         None         11/27/2023 12:10 PM           11         East Goshen Park         11/12/2023 10:01 AM           12         Layton Park         10/31/2023 5:15 BM           13         Chester Valley Trail         10/28/2023 3:43 PM           14         East Fallowfield Township Park         10/28/2023 1:05 PM           15         East Fallowfield, Midvail, Modena, Gap, Parkesburg, Stubble Lake, and more         10/27/2023 6:43 PM           16         Sugar Bridge area, Highland Orchard area, Longwood Gardens         9/28/2023 6:15 PM           17         None         9/28/2023 6:15 PM           18         Sugarsbridge, Unionville community park         9/27/2023 7:00 PM           19         None         9/27/2023 7:00 PM           20         Sugar's Bridge, Harmony Hill, Marsh Creek         9/25/2023 9:20 AM           21         Sugar's Bridge, Walking Trail         9/22/2023 9:20 AM           22         Being new to the area, I don't know the names of the marry of the parks we visit.         9/26/2023 1:27 PM           23         None         9/19/2023 9:20 AM           24         Various arboretums in the Delaware Valley, Okehocking, Willistown trails, Wilmington River Walk, Schulkil Walley trail         9/19/2023 8:13 AM           25			
10         None         1J/27/2023 12:10 PM           11         East Goshen Park         1J/1/2023 10:01 AM           12         Layton Park         10/31/2023 5:15 PM           13         Chester Valley Trail         10/29/2023 3:43 PM           14         East Fallowfield, Midvali, Modena, Gap, Parkesburg, Stubble Lake, and more         10/27/2023 6:43 PM           15         East Fallowfield, Midvali, Modena, Gap, Parkesburg, Stubble Lake, and more         10/27/2023 6:43 PM           16         Sugar Bridge area, Highland Orchard area, Longwood Gardens         9/28/2023 9:42 AM           17         None         9/28/2023 9:42 AM           18         Sugars Bridge, Unionville community park         9/27/2023 7:40 PM           19         None         9/27/2023 7:40 PM           20         Sugars Bridge, Hammory Hill, Marsh Creek         9/25/2023 11:13 AM           21         Sugars Bridge, Hammory Hill, Marsh Creek         9/22/2023 2:27 PM           22         Being new to the area, I don't know the names of the marry of the parks we visit.         9/22/2023 3:27 PM           23         None         9/19/2023 1:27 PM           24         Various arboretums in the Delaware Valley, Okehocking, Willistown trails, Wilmington River         9/15/2023 9:20 AM           24         Various arboretums in the Delaware Valley, Okehocking,			
11         East Goshen Park         11/1/2023 10.01 AM           12         Layton Park         10/31/2023 5.15 PM           13         Chester Valley Trail         10/29/2023 3.43 PM           14         East Fallowfield Township Park         10/28/2023 1.05 PM           15         East Fallowfield Midvail, Modena, Gap, Parkesburg, Stubble Lake, and more         10/27/2023 6.15 PM           16         Sugar Bridge area, Highland Orchard area, Longwood Gardens         9/28/2023 6.15 PM           17         None         9/28/2023 6.15 PM           18         Sugarsbridge, Unionville community park         9/27/2023 7.40 PM           19         None         9/27/2023 3.00 PM           20         Sugar's Bridge, Harmony Hill, Marsh Creek         9/25/2023 11.13 AM           21         Sugars Bridge Walking Trail         9/22/2023 9.29 AM           22         Being new to the area, I don't know the names of the many of the parks we visit.         9/22/2023 9.25 AM           23         None         9/19/2023 9.25 AM           24         Various arboretums in the Delaware Valley, Okehocking, Willistown trails, Wilmington River Walk, Schulidil Valley trail         9/19/2023 8.13 AM           25         Stubble trail         9/8/2023 8.13 AM           26         Stealing private property in the name of equity or climate change is unjust <td></td> <td></td> <td></td>			
12         Layton Park         10/31/2023 5:15 PM           13         Chester Valley Trail         10/29/2023 3:43 PM           14         East Fallowfield Township Park         10/28/2023 1:05 PM           15         East Fallowfield, Midvail, Modena, Gap, Parkesburg, Stubble Lake, and more         10/27/2023 6:43 PM           16         Sugar Bridge area, Highland Orchard area, Longwood Gardens         9/28/2023 9:12 FM           17         None         9/28/2023 9:42 AM           18         Sugarsbridge, Unionville community park         9/27/2023 7:40 PM           19         None         9/27/2023 7:40 PM           20         Sugars Bridge, Harmony Hill, Marsh Creek         9/25/2023 11:13 AM           21         Sugars Bridge Walking Trail         9/22/2023 9:29 AM           22         Being new to the area, I don't know the names of the many of the parks we visit.         9/29/2023 9:20 AM           23         None         9/19/2023 9:20 AM           24         Various arboretums in the Delaware Valley, Okehocking, Willistown trails, Wilmington River Walk, Schulkill Valley trail         9/15/2023 9:20 AM           25         Strubble trail         9/8/2023 8:13 AM           26         Stealing private property in the name of equity or climate change is unjust         9/12/2023 7:49 PM           27         I visit my friends f			
13         Chester Valley Trail         10/29/2023 3:43 PM           14         East Fallowfield Township Park         10/28/2023 1:05 PM           15         East Fallowfield Township Park         10/27/2023 6:43 PM           16         Sugar Bridge area, Highland Orchard area, Longwood Gardens         9/28/2023 9:42 AM           17         None         9/28/2023 9:42 AM           18         Sugarsbridge, Unionville community park         9/27/2023 7:40 PM           19         None         9/27/2023 7:40 PM           20         Sugars Bridge, Hamony Hill, Marsh Creek         9/25/2023 11:13 AM           21         Sugars Bridge Walking Trail         9/22/2023 9:29 AM           22         Being new to the area, I don't know the names of the many of the parks we visit.         9/20/2023 1:27 PM           23         None         9/19/2023 9:25 AM           24         Various arboretums in the Delaware Valley, Okehocking, Willistown trails, Wilmington River Walk, Schulkill Valley trail         9/15/2023 9:20 AM           25         Strubble trail         9/8/2023 8:13 AM           26         Stealing private property in the name of equity or climate change is unjust         9/1/2023 7:49 PM           27         I visit my friends farm, I need government stolen land         8/29/2023 8:08 AM           28         Bert Reel Park (Sadsbury	11		11/1/2023 10:01 AM
144         East Fallowlield Township Park         10/28/2023 1:05 PM           15         East Fallowfield, Midvail, Modena, Gap, Parkesburg, Stubble Lake, and more         10/27/2023 6:43 PM           16         Sugar Bridge area, Highland Orchard area, Longwood Gardens         9/28/2023 9:42 AM           17         None         9/28/2023 9:42 AM           18         Sugarsbridge, Unionville community park         9/27/2023 3:740 PM           19         None         9/27/2023 3:00 PM           20         Sugar's Bridge, Harmony Hill, Marsh Creek         9/25/2023 1:13 AM           21         Sugars Bridge Walking Trail         9/22/2023 9:29 AM           21         Sugars Bridge walking Trail         9/22/2023 9:29 AM           22         Being new to the area, I don't know the names of the many of the parks we visit.         9/20/2023 1:27 PM           23         None         9/19/2023 9:29 AM           24         Various arboretums in the Delaware Valley, Okehocking, Willistown trails, Wilmington River Walk, Schulkili Valley trail         9/19/2023 8:13 AM           25         Strubble trail         9/8/2023 8:13 AM           26         Stealing private property in the name of equity or climate change is unjust         9/1/2023 7:49           27         I visit my friends farm, I need government stolen land         8/29/2023 8:03 AM	12		10/31/2023 5:15 PM
15         East Fallowfield, Midvail, Modena, Gap, Parkesburg, Stubble Lake, and more         10/27/2023 6:43 PM           16         Sugar Bridge area, Highland Orchard area, Longwood Gardens         9/28/2023 6:15 PM           17         None         9/28/2023 9:42 AM           18         Sugarsbridge, Unionville community park         9/27/2023 7:40 PM           19         None         9/27/2023 3:00 PM           20         Sugar's Bridge, Harmony Hill, Marsh Creek         9/25/2023 11:13 AM           21         Sugars Bridge Walking Trail         9/22/2023 9:29 AM           22         Being new to the area, I don't know the names of the many of the parks we visit.         9/20/2023 1:27 PM           23         None         9/19/2023 9:25 AM           24         Various arboretums in the Delaware Valley, Okehocking, Willistown trails, Wilmington River         9/15/2023 9:20 AM           25         Strubble trail         9/18/2023 8:13 AM           26         Stealing private property in the name of equity or climate change is unjust         9/19/2023 8:03 AM           27         I visit my friends farm, I need government stolen land         8/29/2023 8:08 AM           28         Ben Reel Park (Sadsbury Township)         8/28/2023 1:31 PM           29         Bell Tavern park         8/7/2023 6:30 PM           30         Layton pa	13	Chester Valley Trail	10/29/2023 3:43 PM
16         Sugar Bridge area, Highland Orchard area, Longwood Gardens         9/28/2023 9:42 AM           17         None         9/28/2023 9:42 AM           18         Sugarsbridge, Unionville community park         9/27/2023 7:40 PM           19         None         9/27/2023 3:00 PM           20         Sugar's Bridge, Harmony Hill, Marsh Creek         9/25/2023 11:13 AM           21         Sugar's Bridge Walking Trail         9/22/2023 9:29 AM           22         Being new to the area, I don't know the names of the many of the parks we visit.         9/20/2023 1:27 PM           23         None         9/19/2023 9:25 AM           24         Various arboretums in the Delaware Valley, Okehocking, Willistown trails, Wilmington River Walk, Schulkill Valley trail         9/8/2023 8:13 AM           25         Strubble trail         9/8/2023 8:13 AM           26         Stealing private property in the name of equity or climate change is unjust         9/1/2023 7:49 PM           27         I visit my friends farm, I need government stolen land         8/29/2023 8:08 AM           28         Bert Reel Park (Sadsbury Township)         8/28/2023 1:31 PM           29         Bell Tavem park         8/7/2023 6:50 PM           30         Layton park Coatesville         7/37/2023 1:09 PM           31         Longwood Gardens	14	East Fallowfield Township Park	10/28/2023 1:05 PM
17         None         9/28/2023 9:42 AM           18         Sugarsbridge, Unionville community park         9/27/2023 7:40 PM           19         None         9/27/2023 3:00 PM           20         Sugar's Bridge, Harmony Hill, Marsh Creek         9/25/2023 11:13 AM           21         Sugars Bridge Walking Trail         9/22/2023 9:29 AM           22         Being new to the area, I don't know the names of the many of the parks we visit.         9/20/2023 1:27 PM           23         None         9/19/2023 9:25 AM           24         Various arboretums in the Delaware Valley, Okehocking, Willistown trails, Wilmington River Walk, Schulkill Valley trail         9/15/2023 9:20 AM           25         Strubble trail         9/8/2023 8:13 AM           26         Stealing private property in the name of equity or climate change is unjust         9/1/2023 7:49 PM           27         I visit my friends farm, I need government stolen land         8/29/2023 8:08 AM           28         Bert Reel Park (Sadsbury Township)         8/28/2023 1:31 PM           30         Layton park Coatesville         7/31/2023 6:31 PM           31         Longwood Gardens         7/27/2023 1:09 PM           32         Mount Bradford Preserve West Chester         7/27/2023 1:09 PM           33         Unionville Community Park         7/21/2023 1	15	East Fallowfield, Midvail, Modena, Gap, Parkesburg, Stubble Lake, and more	10/27/2023 6:43 PM
18         Sugarsbridge, Unionville community park         9/27/2023 7:40 PM           19         None         9/27/2023 3:00 PM           20         Sugar's Bridge, Harmony Hill, Marsh Creek         9/25/2023 11:13 AM           21         Sugars Bridge Walking Trail         9/22/2023 9:29 AM           22         Being new to the area, I don't know the names of the many of the parks we visit.         9/20/2023 1:27 PM           23         None         9/19/2023 9:25 AM           24         Various arboretums in the Delaware Valley, Okehocking, Willistown trails, Wilmington River Walk, Schulkill Valley trail         9/15/2023 9:20 AM           25         Strubble trail         9/8/2023 8:13 AM           26         Stealing private property in the name of equity or climate change is unjust         9/1/2023 7:49 PM           27         I visit my friends farm. I need government stolen land         8/29/2023 8:08 AM           28         Bert Reel Park (Sadsbury Township)         8/28/2023 1:31 PM           30         Layton park Coatesville         7/72/2023 6:50 PM           31         Longwood Gardens         7/27/2023 1:09 PM           32         Mount Bradford Preserve West Chester         7/27/2023 1:2:55 PM           33         Unionville Community Park         7/27/2023 1:2:55 PM           34         Struble trail <t< td=""><td>16</td><td>Sugar Bridge area, Highland Orchard area, Longwood Gardens</td><td>9/28/2023 6:15 PM</td></t<>	16	Sugar Bridge area, Highland Orchard area, Longwood Gardens	9/28/2023 6:15 PM
19         None         9/27/2023 3:00 PM           20         Sugar's Bridge, Harmony Hill, Marsh Creek         9/25/2023 11:13 AM           21         Sugars Bridge Walking Trail         9/22/2023 9:29 AM           22         Being new to the area, I don't know the names of the many of the parks we visit.         9/20/2023 1:27 PM           23         None         9/19/2023 9:25 AM           24         Various arboretums in the Delaware Valley, Okehocking, Willistown trails, Wilmington River Walk, Schulkill Valley trail         9/15/2023 9:20 AM           25         Strubble trail         9/8/2023 8:13 AM           26         Stealing private property in the name of equity or climate change is unjust         9/1/2023 7:49 PM           27         I visit my friends farm, I need government stolen land         8/29/2023 8:08 AM           28         Bert Reel Park (Sadsbury Township)         8/28/2023 1:31 PM           30         Layton park Coatesville         7/31/2023 6:31 PM           31         Longwood Gardens         7/27/2023 1:09 PM           32         Mount Bradford Preserve West Chester         7/27/2023 1:09 PM           33         Unionville Community Park         7/27/2023 1:09 PM           34         Struble trail         7/11/2023 2:03 PM           35         Struble trail         7/11/2023 2:23 PM     <	17	None	9/28/2023 9:42 AM
20         Sugar's Bridge, Harmony Hill, Marsh Creek         9/25/2023 11:13 AM           21         Sugars Bridge Walking Trail         9/22/2023 9:29 AM           22         Being new to the area, I don't know the names of the many of the parks we visit.         9/20/2023 1:27 PM           23         None         9/19/2023 9:25 AM           24         Various arboretums in the Delaware Valley, Okehocking, Willistown trails, Wilmington River Walk, Schulkill Valley trail         9/15/2023 9:20 AM           25         Strubble trail         9/8/2023 8:13 AM           26         Stealing private property in the name of equity or climate change is unjust         9/1/2023 7:49 PM           27         I visit my friends farm, I need government stolen land         8/29/2023 8:08 AM           28         Bert Reel Park (Sadsbury Township)         8/28/2023 1:31 PM           30         Layton park Coatesville         7/31/2023 6:31 PM           31         Longwood Gardens         7/27/2023 1:09 PM           32         Mount Bradford Preserve West Chester         7/27/2023 1:09 PM           33         Unionville Community Park         7/27/2023 1:09 PM           34         Struble trail         7/11/2023 9:04 AM           35         Struble trail         7/11/2023 9:04 PM           36         Struble Trail         7/11/2023 1:03 PM </td <td>18</td> <td>Sugarsbridge, Unionville community park</td> <td>9/27/2023 7:40 PM</td>	18	Sugarsbridge, Unionville community park	9/27/2023 7:40 PM
21         Sugars Bridge Walking Trail         9/22/2023 9:29 AM           22         Being new to the area, I don't know the names of the many of the parks we visit.         9/20/2023 1:27 PM           23         None         9/19/2023 9:25 AM           24         Various arboretums in the Delaware Valley, Okehocking, Willistown trails, Wilmington River Walk, Schulkill Valley trail         9/15/2023 9:20 AM           25         Strubble trail         9/8/2023 8:13 AM           26         Stealing private property in the name of equity or climate change is unjust         9/12/2023 7:49 PM           27         I visit my friends farm, I need government stolen land         8/29/2023 8:08 AM           28         Bert Reel Park (Sadsbury Township)         8/28/2023 1:31 PM           30         Layton park Coatesville         7/31/2023 6:31 PM           31         Longwood Gardens         7/27/2023 1:09 PM           32         Mount Bradford Preserve West Chester         7/27/2023 1:09 PM           33         Unionville Community Park         7/12/2023 3:04 AM           34         Struble trail         7/11/2023 3:04 AM           35         Struble Trail         7/11/2023 3:04 PM           36         Struble Trail         7/11/2023 3:04 PM           37         East Fallowfield Township Park         7/11/2023 3:04 PM <td>19</td> <td>None</td> <td>9/27/2023 3:00 PM</td>	19	None	9/27/2023 3:00 PM
22         Being new to the area, I don't know the names of the many of the parks we visit.         9/20/2023 1:27 PM           23         None         9/19/2023 9:25 AM           24         Various arboretums in the Delaware Valley, Okehocking, Willistown trails, Wilmington River Walk, Schulkill Valley trail         9/15/2023 9:20 AM           25         Strubble trail         9/8/2023 8:13 AM           26         Stealing private property in the name of equity or climate change is unjust         9/1/2023 7:49 PM           27         I visit my friends farm, I need government stolen land         8/29/2023 8:08 AM           28         Bert Reel Park (Sadsbury Township)         8/28/2023 1:31 PM           29         Bell Tavern park         8/7/2023 6:31 PM           30         Layton park Coatesville         7/31/2023 6:50 PM           31         Longwood Gardens         7/27/2023 1:09 PM           32         Mount Bradford Preserve West Chester         7/27/2023 1:09 PM           33         Unionville Community Park         7/27/2023 3:04 AM           34         Struble trail         7/11/2023 3:04 AM           35         Struble trail         7/11/2023 3:04 PM           36         Struble Trail         7/11/2023 2:23 PM           37         East Fallowfield Township Park         7/11/2023 2:23 PM	20	Sugar's Bridge, Harmony Hill, Marsh Creek	9/25/2023 11:13 AM
23       None       9/19/2023 9:25 AM         24       Various arboretums in the Delaware Valley, Okehocking, Willistown trails, Wilmington River Walk, Schulkill Valley trail       9/15/2023 9:20 AM         25       Strubble trail       9/8/2023 8:13 AM         26       Stealing private property in the name of equity or climate change is unjust       9/12/2023 7:49 PM         27       I visit my friends farm, I need government stolen land       8/29/2023 1:31 PM         28       Bert Reel Park (Sadsbury Township)       8/28/2023 1:31 PM         29       Bell Tavern park       8/7/2023 6:31 PM         30       Layton park Coatesville       7/31/2023 6:50 PM         31       Longwood Gardens       7/27/2023 1:09 PM         32       Mount Bradford Preserve West Chester       7/27/2023 1:09 PM         33       Unionville Community Park       7/27/2023 12:55 PM         34       Struble trail       7/11/2023 3:04 AM         35       Struble trail       7/11/2023 3:24 PM         36       Struble Trail       7/11/2023 2:23 PM         37       East Fallowfield Township Park       7/11/2023 1:0:04 AM         39       Stroud Preserve       7/11/2023 1:0:04 SM         40       East Fallowfield Park       7/11/2023 9:01 AM         41       Park in Pom	21	Sugars Bridge Walking Trail	9/22/2023 9:29 AM
24       Various arboretums in the Delaware Valley, Okehocking, Willistown trails, Wilmington River Walk, Schulkill Valley trail       9/15/2023 9:20 AM         25       Strubble trail       9/8/2023 8:13 AM         26       Stealing private property in the name of equity or climate change is unjust       9/1/2023 7:49 PM         27       I visit my friends farm, I need government stolen land       8/29/2023 1:08 AM         28       Bert Reel Park (Sadsbury Township)       8/28/2023 1:31 PM         29       Bell Tavern park       8/7/2023 6:31 PM         30       Layton park Coatesville       7/31/2023 6:50 PM         31       Longwood Gardens       7/27/2023 1:09 PM         32       Mount Bradford Preserve West Chester       7/27/2023 1:09 PM         33       Unionville Community Park       7/27/2023 12:55 PM         34       Struble trail       7/11/2023 3:04 AM         35       Struble trail       7/11/2023 3:04 PM         36       Struble Trail       7/11/2023 2:23 PM         37       East Fallowfield Township Park       7/11/2023 1:004 AM         39       Stroud Preserve       7/11/2023 1:004 AM         40       East Fallowfield Park       7/11/2023 9:01 AM         41       Park in Pomeroy       7/11/2023 9:01 AM         42       Non	22	Being new to the area, I don't know the names of the many of the parks we visit.	9/20/2023 1:27 PM
Walk, Schulkill Valley trail         25       Strubble trail       9/8/2023 8:13 AM         26       Stealing private property in the name of equity or climate change is unjust       9/1/2023 7:49 PM         27       I visit my friends farm, I need government stolen land       8/29/2023 8:08 AM         28       Bert Reel Park (Sadsbury Township)       8/28/2023 1:31 PM         29       Bell Tavern park       8/7/2023 6:31 PM         30       Layton park Coatesville       7/31/2023 6:50 PM         31       Longwood Gardens       7/27/2023 1:09 PM         32       Mount Bradford Preserve West Chester       7/27/2023 1:09 PM         33       Unionville Community Park       7/27/2023 1:09 PM         34       Struble trail       7/12/2023 8:04 AM         35       Struble trail       7/11/2023 9:52 PM         36       Struble trail       7/11/2023 5:46 PM         37       East Fallowfield Township Park       7/11/2023 2:23 PM         38       East Fallowfield community park       7/11/2023 10:04 AM         40       East Fallowfield Park       7/11/2023 9:37 AM         40       East Fallowfield Park       7/11/2023 9:01 AM         41       Park in Pomeroy       7/11/2023 8:46 AM         42       None	23	None	9/19/2023 9:25 AM
26       Stealing private property in the name of equity or climate change is unjust       9/1/2023 7:49 PM         27       I visit my friends farm, I need government stolen land       8/29/2023 8:08 AM         28       Bert Reel Park (Sadsbury Township)       8/28/2023 1:31 PM         29       Bell Tavern park       8/7/2023 6:31 PM         30       Layton park Coatesville       7/31/2023 6:50 PM         31       Longwood Gardens       7/27/2023 1:09 PM         32       Mount Bradford Preserve West Chester       7/27/2023 1:09 PM         33       Unionville Community Park       7/27/2023 12:55 PM         34       Struble trail       7/12/2023 8:04 AM         35       Struble trail       7/11/2023 9:52 PM         36       Struble Trail       7/11/2023 5:46 PM         37       East Fallowfield Township Park       7/11/2023 12:03 PM         38       East Fallowfield community park       7/11/2023 12:03 PM         39       Stroud Preserve       7/11/2023 9:01 AM         40       East Fallowfield Park       7/11/2023 9:01 AM         41       Park in Pomeroy       7/11/2023 8:46 AM         42       None       7/11/2023 8:46 AM	24		9/15/2023 9:20 AM
27       I visit my friends farm, I need government stolen land       8/29/2023 8:08 AM         28       Bert Reel Park (Sadsbury Township)       8/28/2023 1:31 PM         29       Bell Tavern park       8/7/2023 6:31 PM         30       Layton park Coatesville       7/31/2023 6:50 PM         31       Longwood Gardens       7/27/2023 1:09 PM         32       Mount Bradford Preserve West Chester       7/27/2023 1:09 PM         33       Unionville Community Park       7/27/2023 12:55 PM         34       Struble trail       7/11/2023 8:04 AM         35       Struble trail       7/11/2023 9:52 PM         36       Struble Trail       7/11/2023 5:46 PM         37       East Fallowfield Township Park       7/11/2023 2:23 PM         38       East Fallowfield community park       7/11/2023 12:03 PM         39       Stroud Preserve       7/11/2023 9:37 AM         40       East Fallowfield Park       7/11/2023 9:37 AM         41       Park in Pomeroy       7/11/2023 9:01 AM         42       None       7/11/2023 8:46 AM	25	Strubble trail	9/8/2023 8:13 AM
28       Bert Reel Park (Sadsbury Township)       8/28/2023 1:31 PM         29       Bell Tavern park       8/7/2023 6:31 PM         30       Layton park Coatesville       7/31/2023 6:50 PM         31       Longwood Gardens       7/27/2023 1:09 PM         32       Mount Bradford Preserve West Chester       7/27/2023 1:09 PM         33       Unionville Community Park       7/27/2023 12:55 PM         34       Struble trail       7/11/2023 8:04 AM         35       Struble trail       7/11/2023 9:52 PM         36       Struble Trail       7/11/2023 5:46 PM         37       East Fallowfield Township Park       7/11/2023 2:23 PM         38       East Fallowfield community park       7/11/2023 1:03 PM         39       Stroud Preserve       7/11/2023 1:04 AM         40       East Fallowfield Park       7/11/2023 9:01 AM         41       Park in Pomeroy       7/11/2023 9:01 AM         42       None       7/11/2023 8:46 AM	26	Stealing private property in the name of equity or climate change is unjust	9/1/2023 7:49 PM
Bell Tavern park 8/7/2023 6:31 PM Layton park Coatesville 7/31/2023 6:50 PM Longwood Gardens 7/27/2023 1:09 PM Struble Community Park 7/27/2023 1:55 PM Struble trail 7/12/2023 8:04 AM Struble trail 7/11/2023 9:52 PM Struble trail 7/11/2023 9:52 PM East Fallowfield Township Park 7/11/2023 2:23 PM East Fallowfield Township Park 7/11/2023 12:03 PM Stroud Preserve 7/11/2023 10:04 AM East Fallowfield Park 7/11/2023 9:37 AM Park in Pomeroy 7/11/2023 9:01 AM None 7/11/2023 8:46 AM	27	I visit my friends farm, I need government stolen land	8/29/2023 8:08 AM
30       Layton park Coatesville       7/31/2023 6:50 PM         31       Longwood Gardens       7/27/2023 1:09 PM         32       Mount Bradford Preserve West Chester       7/27/2023 12:55 PM         33       Unionville Community Park       7/27/2023 12:55 PM         34       Struble trail       7/11/2023 8:04 AM         35       Struble trail       7/11/2023 9:52 PM         36       Struble Trail       7/11/2023 5:46 PM         37       East Fallowfield Township Park       7/11/2023 2:23 PM         38       East Fallowfield community park       7/11/2023 12:03 PM         39       Stroud Preserve       7/11/2023 10:04 AM         40       East Fallowfield Park       7/11/2023 9:37 AM         41       Park in Pomeroy       7/11/2023 9:01 AM         42       None       7/11/2023 8:46 AM	28	Bert Reel Park (Sadsbury Township)	8/28/2023 1:31 PM
31       Longwood Gardens       7/27/2023 1:09 PM         32       Mount Bradford Preserve West Chester       7/27/2023 1:09 PM         33       Unionville Community Park       7/27/2023 12:55 PM         34       Struble trail       7/12/2023 8:04 AM         35       Struble trail       7/11/2023 9:52 PM         36       Struble Trail       7/11/2023 5:46 PM         37       East Fallowfield Township Park       7/11/2023 2:23 PM         38       East Fallowfield community park       7/11/2023 12:03 PM         39       Stroud Preserve       7/11/2023 10:04 AM         40       East Fallowfield Park       7/11/2023 9:37 AM         41       Park in Pomeroy       7/11/2023 9:01 AM         42       None       7/11/2023 8:46 AM	29	Bell Tavern park	8/7/2023 6:31 PM
32       Mount Bradford Preserve West Chester       7/27/2023 1:09 PM         33       Unionville Community Park       7/27/2023 12:55 PM         34       Struble trail       7/12/2023 8:04 AM         35       Struble trail       7/11/2023 9:52 PM         36       Struble Trail       7/11/2023 5:46 PM         37       East Fallowfield Township Park       7/11/2023 2:23 PM         38       East Fallowfield community park       7/11/2023 12:03 PM         39       Stroud Preserve       7/11/2023 10:04 AM         40       East Fallowfield Park       7/11/2023 9:37 AM         41       Park in Pomeroy       7/11/2023 9:01 AM         42       None       7/11/2023 8:46 AM	30	Layton park Coatesville	7/31/2023 6:50 PM
33       Unionville Community Park       7/27/2023 12:55 PM         34       Struble trail       7/12/2023 8:04 AM         35       Struble trail       7/11/2023 9:52 PM         36       Struble Trail       7/11/2023 5:46 PM         37       East Fallowfield Township Park       7/11/2023 2:23 PM         38       East Fallowfield community park       7/11/2023 12:03 PM         39       Stroud Preserve       7/11/2023 10:04 AM         40       East Fallowfield Park       7/11/2023 9:37 AM         41       Park in Pomeroy       7/11/2023 9:01 AM         42       None       7/11/2023 8:46 AM	31	Longwood Gardens	7/27/2023 1:09 PM
34       Struble trail       7/12/2023 8:04 AM         35       Struble trail       7/11/2023 9:52 PM         36       Struble Trail       7/11/2023 5:46 PM         37       East Fallowfield Township Park       7/11/2023 2:23 PM         38       East Fallowfield community park       7/11/2023 12:03 PM         39       Stroud Preserve       7/11/2023 10:04 AM         40       East Fallowfield Park       7/11/2023 9:37 AM         41       Park in Pomeroy       7/11/2023 9:01 AM         42       None       7/11/2023 8:46 AM	32	Mount Bradford Preserve West Chester	7/27/2023 1:09 PM
35       Struble trail       7/11/2023 9:52 PM         36       Struble Trail       7/11/2023 5:46 PM         37       East Fallowfield Township Park       7/11/2023 2:23 PM         38       East Fallowfield community park       7/11/2023 12:03 PM         39       Stroud Preserve       7/11/2023 10:04 AM         40       East Fallowfield Park       7/11/2023 9:37 AM         41       Park in Pomeroy       7/11/2023 9:01 AM         42       None       7/11/2023 8:46 AM	33	Unionville Community Park	7/27/2023 12:55 PM
36       Struble Trail       7/11/2023 5:46 PM         37       East Fallowfield Township Park       7/11/2023 2:23 PM         38       East Fallowfield community park       7/11/2023 12:03 PM         39       Stroud Preserve       7/11/2023 10:04 AM         40       East Fallowfield Park       7/11/2023 9:37 AM         41       Park in Pomeroy       7/11/2023 9:01 AM         42       None       7/11/2023 8:46 AM	34	Struble trail	7/12/2023 8:04 AM
37       East Fallowfield Township Park       7/11/2023 2:23 PM         38       East Fallowfield community park       7/11/2023 12:03 PM         39       Stroud Preserve       7/11/2023 10:04 AM         40       East Fallowfield Park       7/11/2023 9:37 AM         41       Park in Pomeroy       7/11/2023 9:01 AM         42       None       7/11/2023 8:46 AM	35	Struble trail	7/11/2023 9:52 PM
38       East Fallowfield community park       7/11/2023 12:03 PM         39       Stroud Preserve       7/11/2023 10:04 AM         40       East Fallowfield Park       7/11/2023 9:37 AM         41       Park in Pomeroy       7/11/2023 9:01 AM         42       None       7/11/2023 8:46 AM	36	Struble Trail	7/11/2023 5:46 PM
39 Stroud Preserve 7/11/2023 10:04 AM 40 East Fallowfield Park 7/11/2023 9:37 AM 41 Park in Pomeroy 7/11/2023 9:01 AM 42 None 7/11/2023 8:46 AM	37	East Fallowfield Township Park	7/11/2023 2:23 PM
40 East Fallowfield Park 7/11/2023 9:37 AM 41 Park in Pomeroy 7/11/2023 9:01 AM 42 None 7/11/2023 8:46 AM	38	East Fallowfield community park	7/11/2023 12:03 PM
41     Park in Pomeroy     7/11/2023 9:01 AM       42     None     7/11/2023 8:46 AM	39	Stroud Preserve	7/11/2023 10:04 AM
42 None 7/11/2023 8:46 AM	40	East Fallowfield Park	7/11/2023 9:37 AM
42 None 7/11/2023 8:46 AM	41	Park in Pomeroy	7/11/2023 9:01 AM
	42		
		Bondsville Mill Park, Chambers Lake	7/11/2023 8:39 AM

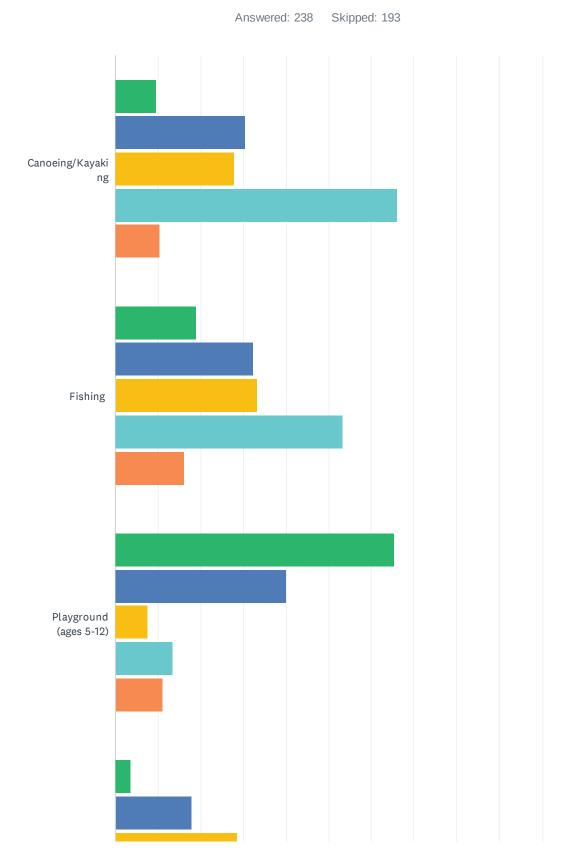
44	None of these.	7/11/2023 8:36 AM
45	Struble trail, Marsh Creek	7/11/2023 8:32 AM
46	None	7/11/2023 8:26 AM
47	New Garden Township park, White Clay Creek park	7/7/2023 2:49 PM
48	Bell tavern park	7/5/2023 8:38 PM
49	french creek	6/30/2023 8:48 AM
50	Bell Tavern Park	6/29/2023 8:02 PM
51	Springton manor farm trails	6/29/2023 4:55 PM
52	East Fallowfield Park	6/29/2023 3:06 PM
53	East Fallowfield Park	6/29/2023 1:44 PM
54	Graystone Dog Park in West Chester	6/29/2023 12:50 PM
55	East Fallowfield Park	6/29/2023 12:31 PM
56	East Fallowfield township park, Bert Reel Park	6/27/2023 11:48 PM
57	Minch Park parkesburg	6/26/2023 9:21 PM
58	Struble Trail	6/26/2023 6:46 PM
59	Harmony Hill & Struble Trail, Downingtown	6/26/2023 5:17 PM

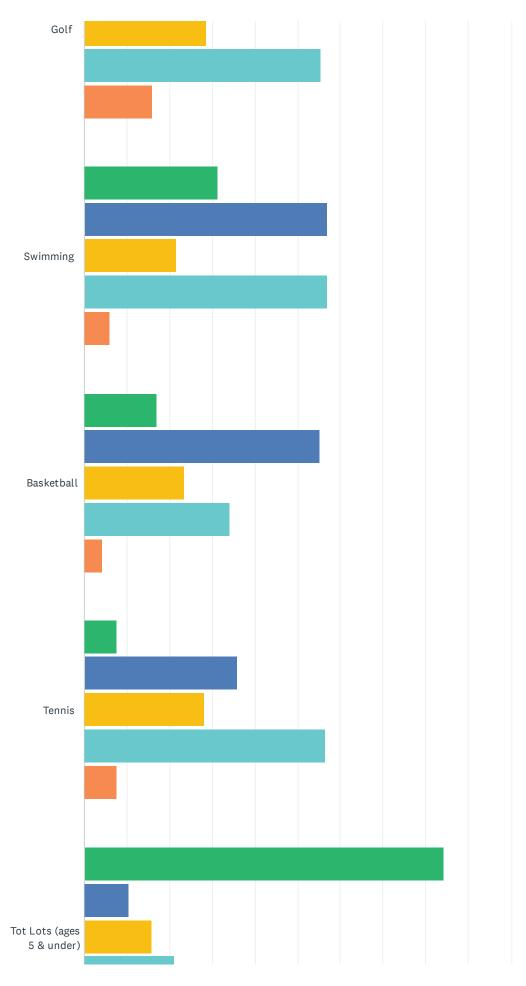
# Q18 Do you feel that there are an adequate number of parks, natural areas, trails, and recreational facilities available to you in or in close proximity to where you live?

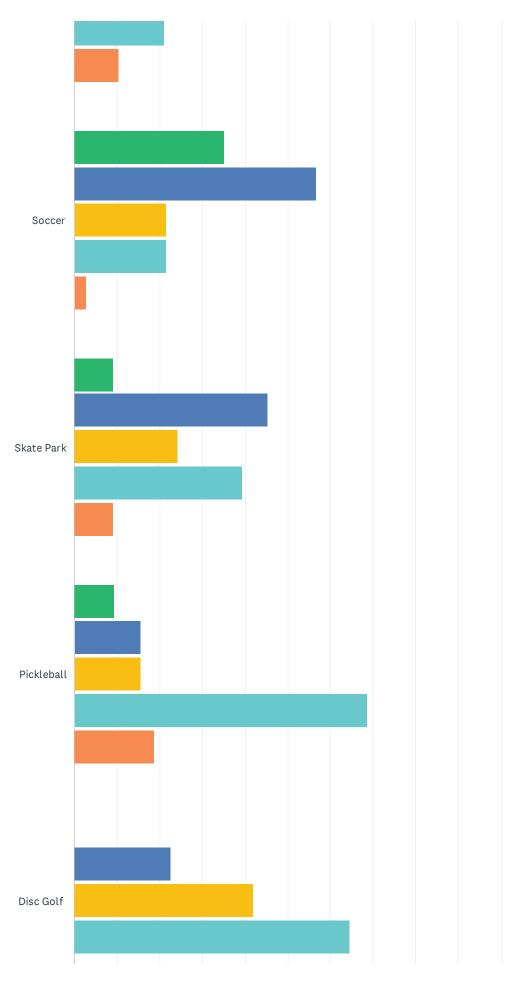


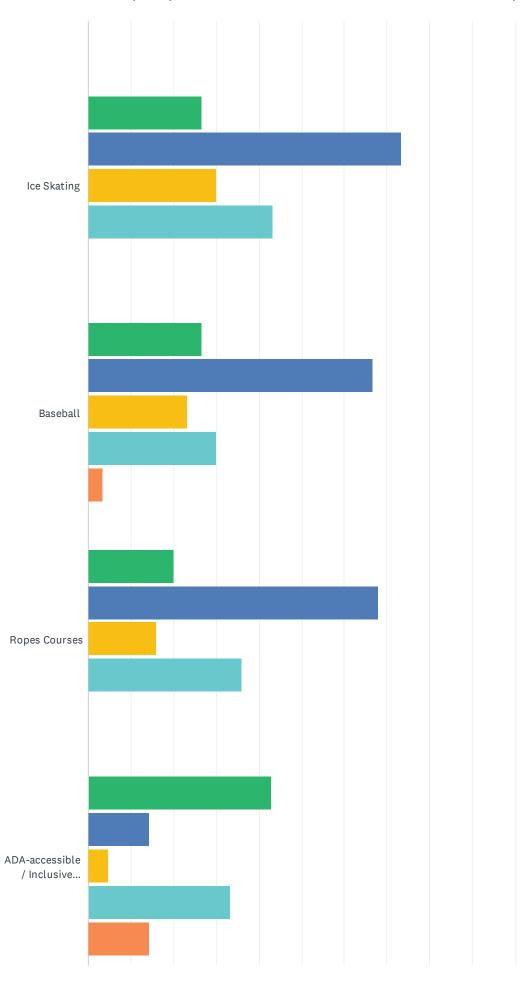
ANSWER CHOICES	RESPONSES
Yes	69.86% 255
No	22.19% 81
Don't know	7.95% 29
TOTAL	365

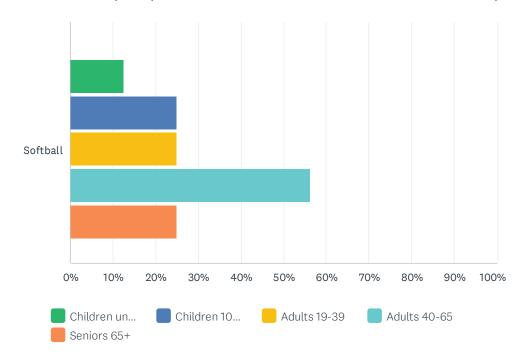
Q19 The following is a list of active recreation activities offered in or around East Fallowfield Township. Check each activity your family members participated in by household age group.









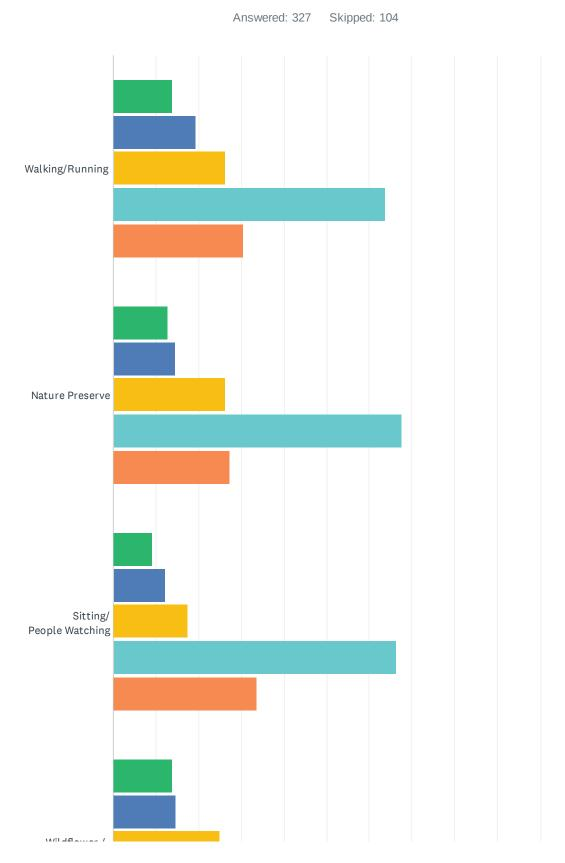


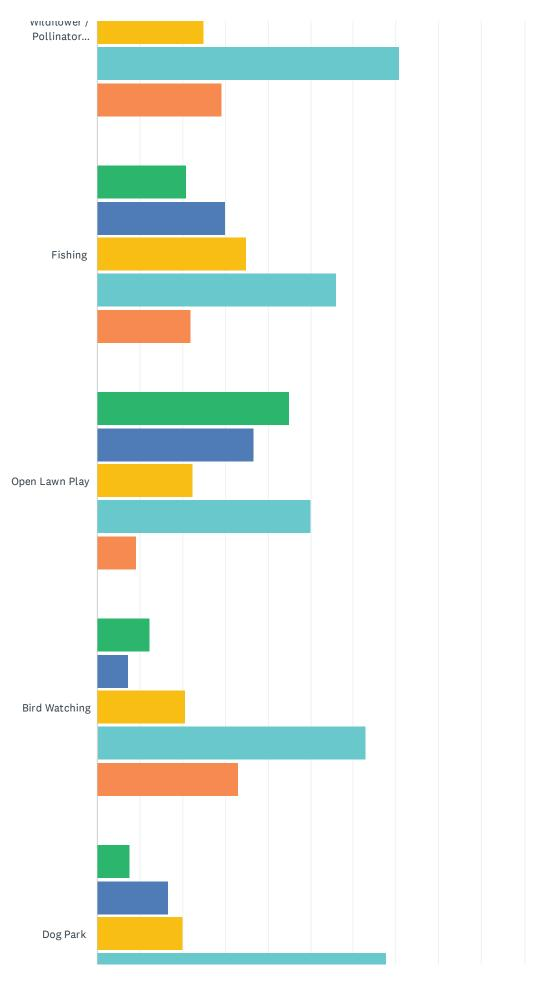
	CHILDREN UNDER 10	CHILDREN 10-18	ADULTS 19-39	ADULTS 40-65	SENIORS 65+	TOTAL RESPONDENTS
Canoeing/Kayaking	9.57% 11	30.43% 35	27.83% 32	66.09% 76	10.43% 12	115
Fishing	19.05% 20	32.38% 34	33.33% 35	53.33% 56	16.19% 17	105
Playground (ages 5-12)	65.56% 59	40.00% 36	7.78% 7	13.33% 12	11.11% 10	90
Golf	3.57% 2	17.86% 10	28.57% 16	55.36% 31	16.07% 9	56
Swimming	31.37% 16	56.86% 29	21.57% 11	56.86% 29	5.88%	51
Basketball	17.02% 8	55.32% 26	23.40% 11	34.04% 16	4.26%	47
Tennis	7.69% 3	35.90% 14	28.21% 11	56.41% 22	7.69%	39
Tot Lots (ages 5 & under)	84.21% 32	10.53% 4	15.79% 6	21.05%	10.53% 4	38
Soccer	35.14% 13	56.76% 21	21.62%	21.62% 8	2.70%	37
Skate Park	9.09%	45.45% 15	24.24% 8	39.39% 13	9.09%	33
Pickleball	9.38%	15.63% 5	15.63% 5	68.75% 22	18.75% 6	32
Disc Golf	0.00%	22.58% 7	41.94% 13	64.52% 20	0.00%	31
Ice Skating	26.67% 8	73.33% 22	30.00%	43.33% 13	0.00%	30
Baseball	26.67% 8	66.67% 20	23.33%	30.00%	3.33%	30
Ropes Courses	20.00%	68.00% 17	16.00% 4	36.00% 9	0.00%	25
ADA-accessible / Inclusive Playgrounds	42.86% 9	14.29%	4.76%	33.33%	14.29%	21
Softball	12.50% 2	25.00% 4	25.00% 4	56.25% 9	25.00% 4	16

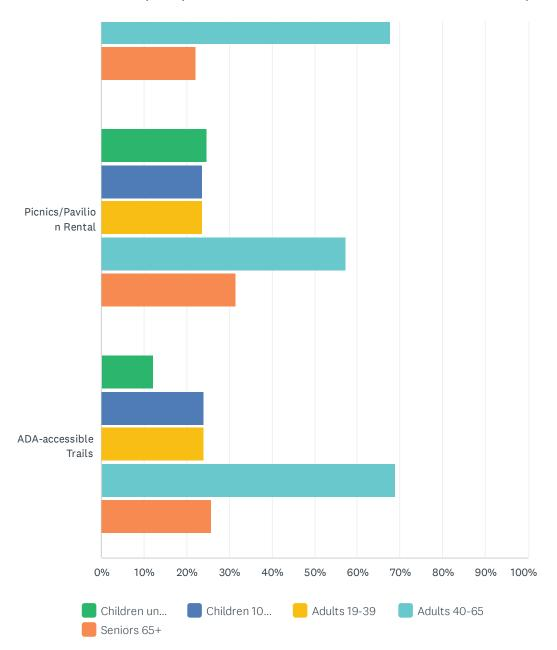
#	OTHER (PLEASE SPECIFY)	DATE
1	Walking, birdwatching, community events	2/4/2024 4:45 PM
2	walking	2/4/2024 3:17 PM
3	mountain biking	2/4/2024 9:26 AM
4	football	1/20/2024 9:02 PM
5	My own home	1/8/2024 8:17 AM
6	None	11/27/2023 12:10 PM
7	Walking	11/20/2023 7:25 PM
8		10/31/2023 2:12 PM

9	biking and hikingyou didn't list biking and hiking!!!!!!!!!	10/26/2023 8:52 PM
10	None	9/28/2023 9:42 AM
11	Dog park Lloyd Ave	9/27/2023 4:34 PM
12	none	9/27/2023 3:00 PM
13	rugby at which park, I'm not sure.	9/20/2023 1:27 PM
14	We know what you were up to, don't think you're going to get away with it	9/1/2023 7:49 PM
15	Visited my friends farm, don't need government	8/29/2023 8:08 AM
16	I don't know about any of these and would love to where to find more information please.	8/19/2023 12:20 PM
17	yoga in parks	8/8/2023 7:15 PM
18	biking	7/12/2023 8:04 AM
19	Walking trail w dog	7/11/2023 11:46 AM
20	EFT concerts in the park	7/11/2023 10:40 AM
21	Riding bikes in Downingtown trail system	7/11/2023 9:49 AM
22	walking trails	7/11/2023 9:26 AM
23	Nature trails without recreation	7/11/2023 9:19 AM
24	Non of these	7/11/2023 8:36 AM
25	Volleyball	7/11/2023 8:27 AM
26	None	7/11/2023 8:26 AM
27	Horse back riding	7/11/2023 8:19 AM
28	hiking	6/30/2023 8:48 AM
29	Grandchildren use our park	6/29/2023 8:02 PM
30	Hiking	6/27/2023 5:04 AM
31	Running or biking trail	6/26/2023 8:51 PM

Q20 The following is a list of passive recreation or unstructured activities offered in or around East Fallowfield Township. Check each activity your family members participated in by household age group.



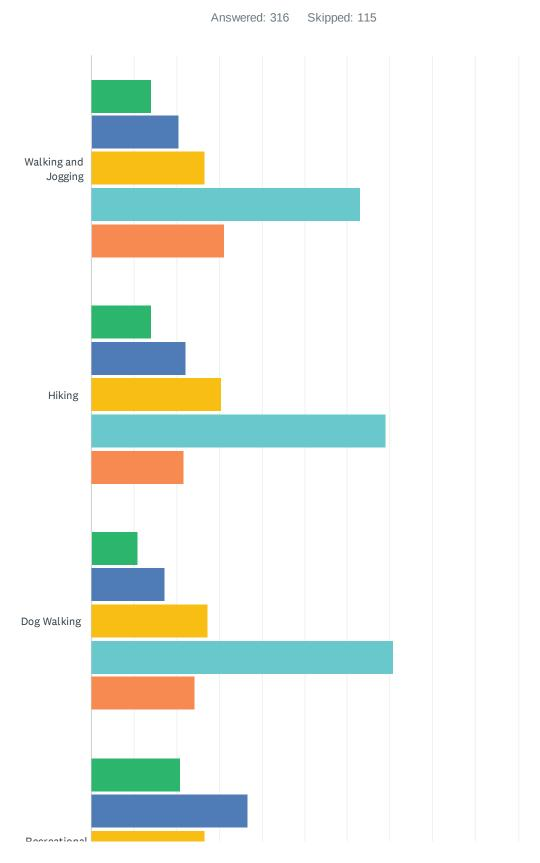


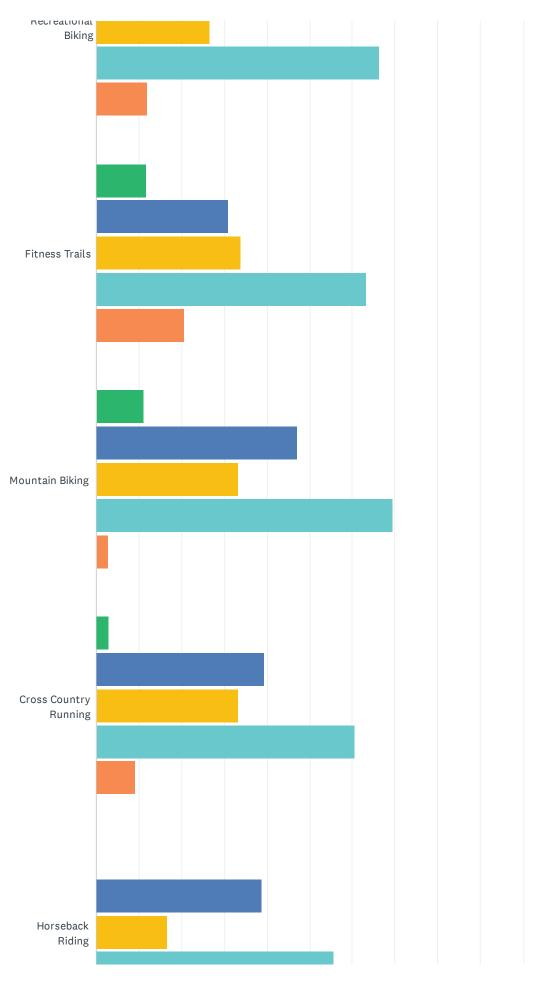


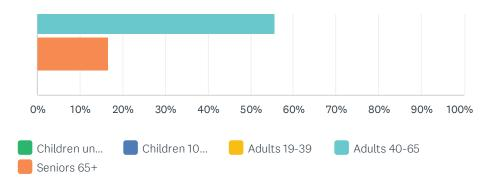
	CHILDREN UNDER 10	CHILDREN 10-18	ADULTS 19-39	ADULTS 40-65	SENIORS 65+	TOTAL RESPONDENTS
Walking/Running	13.76% 41	19.46% 58	26.17% 78	63.76% 190	30.54% 91	298
Nature Preserve	12.89% 25	14.43% 28	26.29% 51	67.53% 131	27.32% 53	194
Sitting/ People Watching	9.16% 12	12.21% 16	17.56% 23	66.41% 87	33.59% 44	131
Wildflower / Pollinator Meadow	13.79% 16	14.66% 17	25.00% 29	70.69% 82	29.31% 34	116
Fishing	21.00% 21	30.00% 30	35.00% 35	56.00% 56	22.00% 22	100
Open Lawn Play	44.90% 44	36.73% 36	22.45% 22	50.00% 49	9.18%	98
Bird Watching	12.37% 12	7.22% 7	20.62% 20	62.89% 61	32.99% 32	97
Dog Park	7.78% 7	16.67% 15	20.00% 18	67.78% 61	22.22% 20	90
Picnics/Pavilion Rental	24.72% 22	23.60% 21	23.60%	57.30% 51	31.46% 28	89
ADA-accessible Trails	12.07% 7	24.14% 14	24.14% 14	68.97% 40	25.86% 15	58

#	OTHER (PLEASE SPECIFY)	DATE
1	walking the neighborhood street	2/4/2024 9:32 AM
2	My own home	1/8/2024 8:17 AM
3	Kayaking	12/1/2023 9:04 PM
4	None	11/27/2023 12:10 PM
5	Identifying plants, insects, etc.	10/31/2023 2:12 PM
6	why do you have walking and running as "passive"???????	10/26/2023 8:52 PM
7	Hiking	9/27/2023 7:40 PM
8	None	9/27/2023 3:00 PM
9	You can't even keep the drugs and prostitutes out of the park you already have	9/1/2023 7:49 PM
10	I don't know about any of these and would love to where to find more information please.	8/19/2023 12:20 PM
11	None	7/11/2023 8:26 AM

# Q21 The following is a list of trail activities associated with parks. What activities did each age group in your household participate in and around East Fallowfield Township? (Please check all that apply)



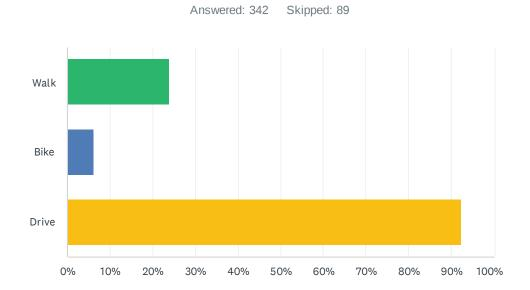




	CHILDREN UNDER 10	CHILDREN 10-18	ADULTS 19- 39	ADULTS 40- 65	SENIORS 65+	TOTAL RESPONDENTS
Walking and Jogging	13.99% 41	20.48% 60	26.62% 78	63.14% 185	31.06% 91	293
Hiking	14.01% 29	22.22% 46	30.43% 63	69.08% 143	21.74% 45	207
Dog Walking	10.83% 17	17.20% 27	27.39% 43	70.70% 111	24.20% 38	157
Recreational Biking	20.79% 21	36.63% 37	26.73% 27	66.34% 67	11.88% 12	101
Fitness Trails	11.76% 8	30.88% 21	33.82% 23	63.24% 43	20.59% 14	68
Mountain Biking	11.11%	47.22% 17	33.33% 12	69.44% 25	2.78%	36
Cross Country Running	3.03%	39.39% 13	33.33%	60.61%	9.09%	33
Horseback Riding	0.00%	38.89% 7	16.67% 3	55.56% 10	16.67% 3	18

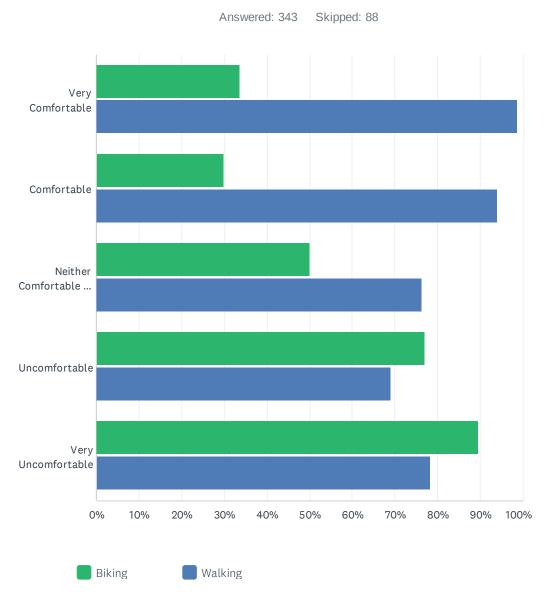
#	OTHER (PLEASE SPECIFY)	DATE
1	socializingfun to meet folks on trails	2/4/2024 4:45 PM
2	None	11/27/2023 12:10 PM
3	None	9/28/2023 9:42 AM
4	None	9/27/2023 3:00 PM
5	Don't think we're not paying attention because we are	9/1/2023 7:49 PM
6	Music events	7/31/2023 3:56 PM
7	geocaching	7/27/2023 1:09 PM
8	Music event	7/20/2023 7:21 PM
9	biking	7/12/2023 8:04 AM
10	None of these	7/11/2023 8:36 AM
11	None	7/11/2023 8:26 AM

### Q22 How do you usually travel to area parks? (Please check all that apply)



ANSWER CHOICES	RESPONSES	
Walk	23.98%	82
Bike	6.14%	21
Drive	92.40%	316
Total Respondents: 342		

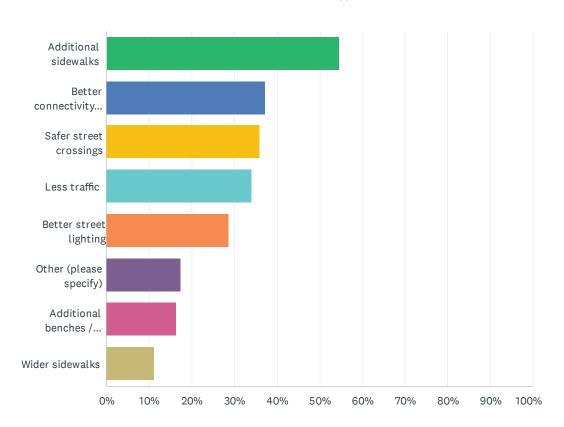
## Q23 From a traffic safety perspective, how comfortable do you feel biking or walking in East Fallowfield Township?



	BIKING	WALKING	TOTAL RESPONDENTS
Very Comfortable	33.77%	98.70%	
	26	76	77
Comfortable	29.85%	94.03%	
	20	63	67
Neither Comfortable or Uncomfortable	50.00%	76.32%	
	38	58	76
Uncomfortable	77.00%	69.00%	
	77	69	100
Very Uncomfortable	89.62%	78.30%	
	95	83	106

### Q24 What would encourage you to walk more? (Check all that apply)





ANSWER CHOICES	RESPONSES	
Additional sidewalks	54.52%	169
Better connectivity to sidewalks	37.42%	116
Safer street crossings	36.13%	112
Less traffic	34.19%	106
Better street lighting	28.71%	89
Other (please specify)	17.42%	54
Additional benches / places to rest	16.45%	51
Wider sidewalks	11.29%	35
Total Respondents: 310		

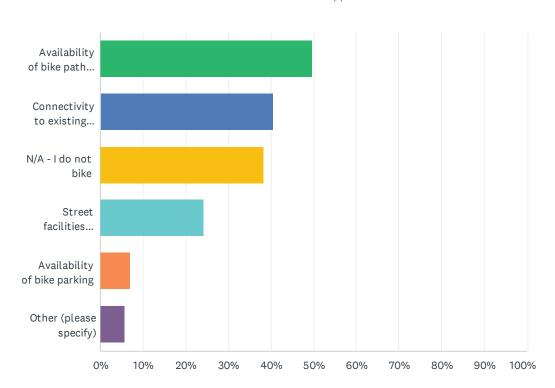
#	OTHER (PLEASE SPECIFY)	DATE
1	Motivation comes from within. We do not need sidewalks all over the roads in this township.	2/17/2024 12:46 PM
2	Walking paths	2/15/2024 2:49 PM
3	adequate shoulders for safe walking on Strasburg Road and Youngsburg Road	2/4/2024 4:47 PM
4	Nothing, these country roads are not walkable safely.	2/4/2024 3:35 PM

5	People minding their own businesss	1/8/2024 8:19 AM
6	A light at the park would be good	12/2/2023 2:45 PM
7	Shady trails	12/1/2023 9:06 PM
8	Nothing.	11/27/2023 12:11 PM
9	Bigger shoulders on the roads. Closures of certain roads at certain low-traffic times for walking or biking only. Not sure if this is feasible. We do walk some dirt roads in the area due to the very low traffic, but on other roads, there is too much traffic and no/slim shoulder.	10/31/2023 2:17 PM
10	Just Do Itpeople make up excuses not to walk.	10/27/2023 6:47 PM
11	more trails open to the public through private land, such a broken up patchwork	10/26/2023 8:56 PM
12	Trail with emergency phones through the woods	10/26/2023 5:52 PM
13	Go to parks to walk. Do not need sidewalks or other developing access routes to walk to park.	10/9/2023 7:38 PM
14	More trails designated for walking.	10/9/2023 7:05 PM
15	More Access to Trails	9/28/2023 6:17 PM
16	Enforcement of speed laws	9/28/2023 3:45 PM
17	Nothing, these country roads are not walkable safely.	9/27/2023 5:10 PM
18	Walking paths with parking	9/27/2023 3:38 PM
19	a bike lane straight down Strasburg road connecting one side to the other	9/27/2023 2:53 PM
20	wider shoulders on the roads on back roads. Many have none and are on narrow roads with curves and hills.	9/25/2023 11:15 AM
21	If I knew there no one hiding in the bushes to kidnap me.	9/21/2023 9:42 AM
22	connector trails between parks.	9/20/2023 11:01 AM
23	Safety in some areas	9/18/2023 1:17 PM
24	More scenic trails	9/15/2023 10:16 PM
25	More varied trails	9/15/2023 9:24 AM
26	We live off of narrow back roads. They should not be expanded for bikes and walking. There is enough pavement and erosion in the area already- south caln, mortenville, Modena roads	9/8/2023 7:58 AM
27	NONE	9/8/2023 7:00 AM
28	Eradicate developments	8/29/2023 8:11 AM
29	More trails	8/19/2023 12:22 PM
30	Cars recklessly over speed limits	8/5/2023 11:36 AM
31	A permanent "trail" connecting 82 to the park. There's isn't any real safe way to walk on 82.	7/29/2023 9:58 AM
32	A flatter more stable surface	7/28/2023 12:01 AM
33	More shade on longer trails	7/20/2023 7:23 PM
34	Trails instead of sidewalks. There is a difference	7/19/2023 9:38 AM
35	You do not walk on roads in rural areasto do so is irresponsible; no need to accomodate walkers or bikers in this regard; township is already over-developed no need to add more concrete or pavements	7/19/2023 7:28 AM
36	Dedicated bike lanes, improved Road shoulders for bicycling	7/18/2023 7:23 AM
37	there is nowhere to walk from my neighborhood. more sidewalks is not the answer. roads are narrow and no shoulder. too much enviro impact to add walkways/shoulders. sight distances are bad too	7/16/2023 7:37 PM

38	Trails	7/14/2023 11:53 AM
39	walking trails	7/12/2023 8:08 AM
40	Monitored parking speeds	7/12/2023 7:58 AM
41	New ankles	7/11/2023 4:07 PM
42	people speed thru neighborhoods and nothing is done about it	7/11/2023 2:36 PM
43	I'm disabled and can't walk due to stroke, My wife walks with a group of women in the neighborhood near us.	7/11/2023 1:35 PM
44	A waking biking path along west Chester rd connecting all the neighborhoods and cross walks on west Chester rd connecting providence hill and one on south Caln rd connecting Manchester farms to the new community just built	7/11/2023 9:52 AM
45	sidewalks	7/11/2023 9:27 AM
46	More police visibility and enforcement. Strasburg Road is horrible.	7/11/2023 8:48 AM
47	People watch their dogs.	7/11/2023 8:39 AM
48	Slower drivers	7/11/2023 8:20 AM
49	sidewalks/walkways, connecting trails, shoulders on roads	7/7/2023 2:53 PM
50	Cautious drivers that obey the speed limit and driving laws	6/30/2023 7:11 AM
51	Slower speed limit on South Caln Road	6/29/2023 12:52 PM
52	Wildflowers, Native Habitat, Big Trees in field by East Followfield Park	6/29/2023 12:35 PM
53	More trails	6/27/2023 5:06 AM
54	Trails no sidewalks please that's for cities this is country	6/26/2023 8:53 PM

### Q25 What would encourage you to bike more? (Check all that apply)





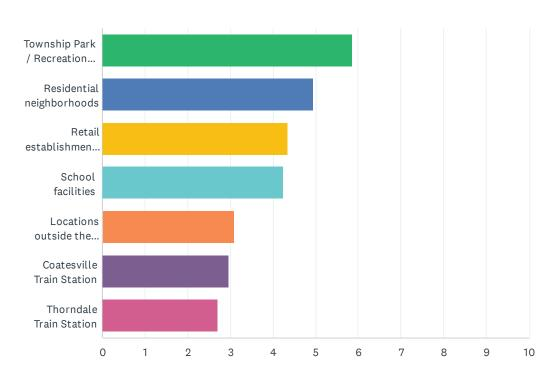
ANSWER CHOICES	RESPONSES
Availability of bike paths or trails	49.68% 153
Connectivity to existing neighborhoods / bike paths or trails	40.58% 125
N/A - I do not bike	38.31% 118
Street facilities (shared lanes, dedicated bike lanes, etc.)	24.35% 75
Availability of bike parking	7.14% 22
Other (please specify)	5.84% 18
Total Respondents: 308	

#	OTHER (PLEASE SPECIFY)	DATE
1	These narrow, hilly and curvy roads are not appropriate for biking	2/4/2024 3:35 PM
2	Nothing.	11/27/2023 12:11 PM
3	Less traffic, bigger shoulders, connectivity of trails to and from roads to existing bike-friendly parks. I used to be a very active cyclist, but the roads in the area have become way too busy for my liking, and most have no shoulders or bike lanes.	10/31/2023 2:17 PM
4	new bike	10/27/2023 6:47 PM
5	tire service/bike service stops for tires, full bike routes	10/26/2023 8:56 PM
6	See above:fewer speeding vehicles	9/28/2023 3:45 PM

7	Bike lanes on 82 and Strasburg Road	9/27/2023 7:13 PM
8	Too many blind curves that are not safe for bikers or walkers	9/27/2023 2:40 PM
9	Other family members bike. I do not.	9/25/2023 11:15 AM
10	Eradicate developments	8/29/2023 8:11 AM
11	See above:speeding cars	8/5/2023 11:36 AM
12	Bike riding is not to be encouraged on most roads in EFT; people asking for such accommodations either live in the new developments where they can ride around their neighborhoods or else they can join bike clubs or they can bike where there is safe; no need to add more concrete or paved areas to our already over-developed township	7/19/2023 7:28 AM
13	Do not bike	7/12/2023 7:58 AM
14	Bike racks at the park to lock up bikes safely	7/11/2023 12:09 PM
15	N/A ability for biking is good now	7/11/2023 12:04 PM
16	A waking biking path along west Chester rd connecting all the neighborhoods and cross walks on west Chester rd connecting providence hill and one on south Caln rd connecting Manchester farms to the new community just built	7/11/2023 9:52 AM
17	(See above)	7/11/2023 8:48 AM
18	I don't currently bike here but might try if it were safer	7/7/2023 2:53 PM

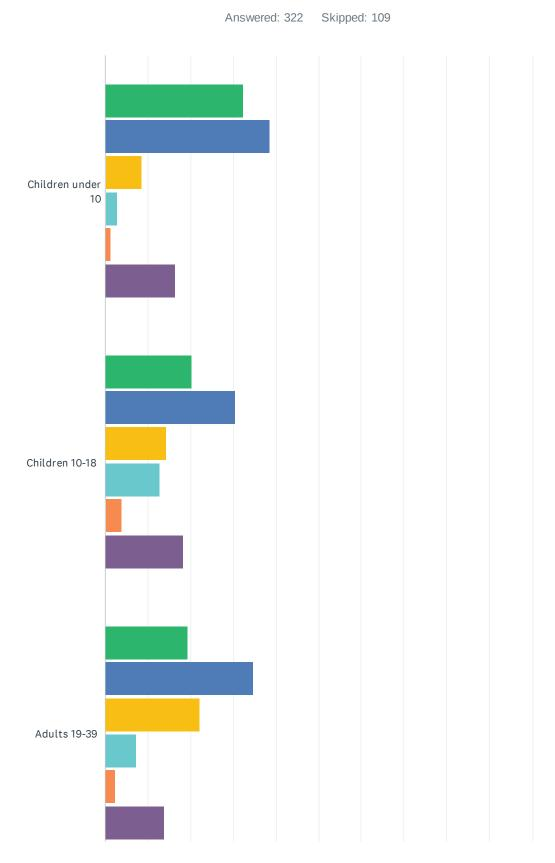
Q26 Rank the types of destinations to which you would like improved pedestrian and bicycling access. Please rank the destinations from 1 to 7. (1 = High Priority, 7 = Low Priority).

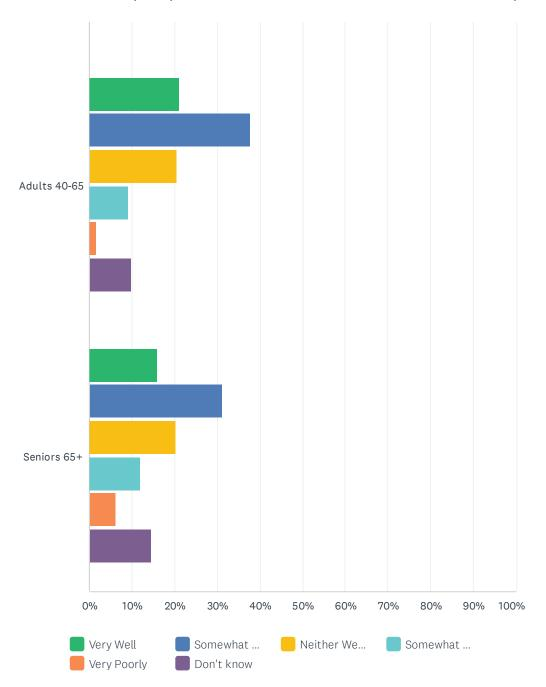




	1	2	3	4	5	6	7	TOTAL	SCORE
Township Park / Recreational facilities	55.60% 154	17.33% 48	9.39% 26	6.86% 19	3.97% 11	1.08% 3	5.78% 16	277	5.87
Residential neighborhoods	17.31% 45	26.15% 68	25.00% 65	12.31% 32	8.08% 21	6.54% 17	4.62% 12	260	4.94
Retail establishments, Local Businesses	8.43% 22	13.03% 34	26.44% 69	29.12% 76	9.20% 24	8.81% 23	4.98% 13	261	4.36
School facilities	9.24%	26.10% 65	18.07% 45	13.65% 34	9.64% 24	6.83% 17	16.47% 41	249	4.25
Locations outside the Township	4.30% 11	6.64% 17	8.20% 21	13.67% 35	30.08% 77	17.19% 44	19.92% 51	256	3.10
Coatesville Train Station	6.23% 16	3.11%	7.00% 18	12.06% 31	21.40% 55	37.35% 96	12.84% 33	257	2.97
Thorndale Train Station	6.34% 17	5.97% 16	6.34% 17	9.70% 26	14.93% 40	18.66% 50	38.06% 102	268	2.71

# Q27 In general, how well do you think the age groups listed below are served by parks, recreation, and open space in or near East Fallowfield Township?

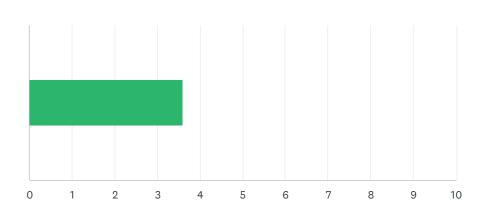




	VERY WELL	SOMEWHAT WELL	NEITHER WELL NOR POORLY	SOMEWHAT POORLY	VERY POORLY	DON'T KNOW	TOTAL
Children under 10	32.42% 95	38.57% 113	8.53% 25	2.73% 8	1.37% 4	16.38% 48	293
Children 10- 18	20.21% 57	30.50% 86	14.18% 40	12.77% 36	3.90% 11	18.44% 52	282
Adults 19-39	19.44% 56	34.72% 100	22.22% 64	7.29% 21	2.43% 7	13.89% 40	288
Adults 40-65	21.09% 62	37.76% 111	20.41% 60	9.18% 27	1.70% 5	9.86% 29	294
Seniors 65+	15.93% 47	31.19% 92	20.34% 60	11.86% 35	6.10% 18	14.58% 43	295

# Q28 Open Space / Natural Areas





ANSWE	R CHOICES	AVERAGE NUMBER		TOTAL NUMBER		RESPONSES
			4		1,150	320
Total Res	spondents: 320					
#						DATE
1	3					2/19/2024 7:23 AM
2	5					2/17/2024 12:47 PM
3	3					2/16/2024 8:31 PM
4	1					2/15/2024 7:59 PM
5	5					2/15/2024 7:51 PM
6	5					2/15/2024 2:50 PM
7	4					2/15/2024 2:11 AM
8	3					2/15/2024 12:22 AM
9	4					2/14/2024 2:47 PM
10	4					2/14/2024 2:42 PM
11	3					2/14/2024 2:02 PM
12	4					2/14/2024 12:43 PM
13	3					2/12/2024 8:38 PM
14	2					2/7/2024 2:40 PM
15	5					2/7/2024 6:59 AM
16	3					2/5/2024 7:01 PM
17	5					2/5/2024 4:12 PM
18	3					2/5/2024 8:17 AM
19	1					2/5/2024 8:11 AM
20	3					2/5/2024 6:09 AM

21	3	2/4/2024 9:29 PM
22	5	2/4/2024 8:15 PM
23	5	2/4/2024 8:11 PM
24	2	2/4/2024 4:49 PM
25	3	2/4/2024 4:42 PM
26	3	2/4/2024 3:36 PM
27	5	2/4/2024 3:36 PM
28	5	2/4/2024 3:36 PM
29	5	2/4/2024 3:21 PM
30	3	2/4/2024 3:08 PM
31	3	2/4/2024 3:06 PM
32	4	2/4/2024 2:30 PM
33	3	2/4/2024 2:23 PM
34	3	2/4/2024 1:52 PM
35	4	2/4/2024 1:02 PM
36	2	2/4/2024 12:38 PM
37	5	2/4/2024 12:10 PM
38	4	2/4/2024 12:09 PM
39	4	2/4/2024 11:35 AM
40	4	2/4/2024 11:06 AM
41	3	2/4/2024 10:56 AM
42	4	2/4/2024 10:34 AM
43	4	2/4/2024 10:34 AM
44	3	2/4/2024 10:18 AM
45	3	2/4/2024 10:03 AM
46	3	2/4/2024 9:55 AM
47	4	2/4/2024 9:53 AM
48	5	2/4/2024 9:52 AM
49	4	2/4/2024 9:48 AM
50	3	2/4/2024 9:47 AM
51	3	2/4/2024 9:41 AM
52	3	2/4/2024 9:36 AM
53	2	2/4/2024 9:29 AM
54	4	2/4/2024 9:27 AM
55	4	2/4/2024 9:27 AM
56	3	2/4/2024 9:23 AM
57	3	2/3/2024 2:44 PM
58	5	2/2/2024 6:36 AM

59	3	1/29/2024 4:29 PM
60	3	1/20/2024 9:09 PM
61	1	1/20/2024 12:24 PM
62	5	1/18/2024 8:12 PM
63	3	1/17/2024 8:59 AM
64	4	1/17/2024 8:24 AM
65	5	1/11/2024 9:48 PM
66	5	1/8/2024 8:20 AM
67	4	1/7/2024 7:46 PM
68	4	1/7/2024 9:44 AM
69	4	1/5/2024 4:47 PM
70	3	1/4/2024 10:44 PM
71	3	12/30/2023 8:51 PM
72	3 3	12/30/2023 8.51 PM 12/29/2023 2:29 PM
73	1	12/18/2023 11:32 AM
74	3	12/14/2023 7:11 PM
75	2	12/2/2023 2:46 PM
76	3	12/1/2023 9:08 PM
77	4	11/25/2023 10:12 AM
78	4	11/20/2023 7:28 PM
79	5	11/13/2023 8:14 PM
80	4	11/1/2023 10:03 AM
81	4	10/31/2023 5:20 PM
82	4	10/31/2023 2:18 PM
83	4	10/30/2023 5:21 PM
84	5	10/29/2023 3:47 PM
85	3	10/28/2023 4:56 PM
86	4	10/28/2023 1:13 PM
87	3	10/28/2023 8:18 AM
88	3	10/27/2023 6:53 PM
89	4	10/27/2023 5:40 PM
90	4	10/26/2023 9:46 PM
91	1	10/26/2023 8:58 PM
92	4	10/26/2023 5:53 PM
93	3	10/26/2023 4:03 PM
94	3	10/13/2023 10:47 PM
95	5	10/9/2023 7:39 PM

97	3	10/5/2023 6:07 PM
98	1	9/29/2023 1:59 PM
99	3	9/29/2023 11:34 AM
100	1	9/28/2023 6:18 PM
101	5	9/28/2023 3:46 PM
102	3	9/28/2023 12:56 PM
103	3	9/28/2023 11:11 AM
104	3	9/28/2023 9:46 AM
105	3	9/28/2023 9:22 AM
106	4	9/27/2023 9:47 PM
107	5	9/27/2023 9:31 PM
108	2	9/27/2023 7:44 PM
109	3	9/27/2023 7:22 PM
110	3	9/27/2023 7:15 PM
111	2	9/27/2023 6:15 PM
112	5	9/27/2023 5:20 PM
113	5	9/27/2023 5:12 PM
114	3	9/27/2023 4:38 PM
115	3	9/27/2023 4:35 PM
116	3	9/27/2023 4:30 PM
117	3	9/27/2023 3:39 PM
118	4	9/27/2023 3:39 PM 9/27/2023 3:22 PM
119	3	9/27/2023 3:22 PM 9/27/2023 3:03 PM
120	4	9/27/2023 3:01 PM
121	4	9/27/2023 2:58 PM
122	5	9/27/2023 2:55 PM
123	2	9/27/2023 2:41 PM
124	3	9/27/2023 2:39 PM
125	3	9/25/2023 11:17 AM
126	3	9/24/2023 8:47 PM
127	4	9/23/2023 8:08 AM
128	4	9/22/2023 9:42 AM
129	4	9/20/2023 1:32 PM
130	3	9/20/2023 11:03 AM
131	2	9/19/2023 10:20 AM
132	5	9/19/2023 9:27 AM
133	4	9/19/2023 8:01 AM
134	4	9/18/2023 2:42 PM

135	3	9/18/2023 1:19 PM
136	3	9/18/2023 12:07 PM
137	5	9/16/2023 5:56 PM
138	5	9/16/2023 12:42 PM
139	3	9/16/2023 8:05 AM
140	4	9/15/2023 10:18 PM
141	3	9/15/2023 8:04 PM
142	5	9/15/2023 7:42 PM
143	5	9/15/2023 4:24 PM
144	5	9/15/2023 9:26 AM
145	5	9/12/2023 4:32 PM
146	3	9/12/2023 9:38 AM
147	5	9/12/2023 8:51 AM
148	5	9/10/2023 5:03 PM
149	3	9/10/2023 3:30 PM
150	3	9/9/2023 8:36 PM
151	3	9/8/2023 10:46 PM
152	3	9/8/2023 1:20 PM
153	1	9/8/2023 8:55 AM
154	4	9/8/2023 8:26 AM
155	3	9/8/2023 8:16 AM
156	2	9/8/2023 8:00 AM
157	5	9/8/2023 7:50 AM
158	4	9/8/2023 7:42 AM
159	5	9/8/2023 7:01 AM
160	4	9/8/2023 6:36 AM
161	3	9/8/2023 5:11 AM
162	5	9/7/2023 1:21 PM
163	5	8/30/2023 2:07 PM
164	3	8/29/2023 10:12 PM
165	1	8/29/2023 8:13 AM
166	3	8/28/2023 2:21 PM
167	5	8/28/2023 1:36 PM
168	3	8/23/2023 12:33 PM
169	5	8/23/2023 5:42 AM
170	2	8/19/2023 12:23 PM
171	4	8/16/2023 6:21 PM
172	5	8/16/2023 2:56 PM

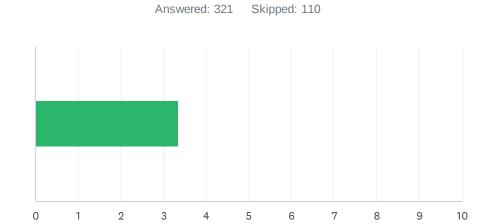
173	4	8/14/2023 8:31 AM
174	3	8/8/2023 7:19 PM
175	3	8/7/2023 11:18 PM
176	4	8/7/2023 12:52 PM
177	3	8/6/2023 10:49 AM
178	5	8/5/2023 11:38 AM
179	5	8/3/2023 2:03 PM
180	3	7/31/2023 6:58 PM
181	3	7/31/2023 4:01 PM
182	3	7/29/2023 10:03 AM
183	3	7/28/2023 12:03 AM
184	5	7/27/2023 1:17 PM
185	5	7/27/2023 1:13 PM
186	4	7/27/2023 1:13 PM
187	3	7/27/2023 1:05 PM
188	3	7/27/2023 1:05 PM
189	3	7/27/2023 11:51 AM
190	4	7/26/2023 12:58 PM
191	4	7/21/2023 3:14 PM
192	3	7/20/2023 7:24 PM
193	4	7/20/2023 7:19 PM
194	5	7/19/2023 7:29 AM
195	4	7/18/2023 7:25 AM
196	5	7/17/2023 1:18 PM
197	2	7/16/2023 8:06 PM
198	3	7/16/2023 7:39 PM
199	4	7/15/2023 7:47 AM
200	5	7/14/2023 9:07 PM
201	1	7/14/2023 7:31 PM
202	3	7/14/2023 11:55 AM
203	5	7/14/2023 10:48 AM
204	3	7/14/2023 7:57 AM
205	5	7/13/2023 8:15 PM
206	4	7/13/2023 1:40 PM
207	4	7/13/2023 1:27 PM
208	2	7/12/2023 8:54 PM
209	3	7/12/2023 7:13 PM
210	3	7/12/2023 2:21 PM

211	3	7/12/2023 2:19 PM
212	5	7/12/2023 1:44 PM
213	5	7/12/2023 12:48 PM
214	5	7/12/2023 10:41 AM
215	3	7/12/2023 9:55 AM
216	4	7/12/2023 8:57 AM
217	3	7/12/2023 8:39 AM
218	1	7/12/2023 8:35 AM
219	3	7/12/2023 8:11 AM
220	5	7/12/2023 8:00 AM
221	3 3	7/11/2023 9:57 PM
222	3 3	7/11/2023 9:37 PM 7/11/2023 9:36 PM
	4	7/11/2023 8:06 PM
223		7/11/2023 7:45 PM
225	5 4	7/11/2023 7:43 PM 7/11/2023 6:01 PM
226	3	7/11/2023 5:49 PM
227	1	7/11/2023 5:13 PM
228	4	7/11/2023 4:46 PM
229	5	7/11/2023 4:33 PM
230	4	7/11/2023 4:30 PM
231	4	7/11/2023 4:28 PM
232	3	7/11/2023 4:13 PM
233	3	7/11/2023 4:10 PM
234	5	7/11/2023 3:21 PM
235	3	7/11/2023 2:52 PM
236	3	7/11/2023 2:38 PM
237	3	7/11/2023 2:16 PM
238	4	7/11/2023 1:49 PM
239	3	7/11/2023 1:01 PM
240	5	7/11/2023 12:57 PM
241	2	7/11/2023 12:40 PM
242	2	7/11/2023 12:27 PM
243	4	7/11/2023 12:12 PM
244	5	7/11/2023 12:05 PM
245	3	7/11/2023 11:48 AM
246	5	7/11/2023 11:45 AM
247	3	7/11/2023 11:41 AM
248	5	7/11/2023 11:34 AM

249	3	7/11/2023 11:10 AM
250	3	7/11/2023 10:53 AM
251	4	7/11/2023 10:53 AM
252	4	7/11/2023 10:44 AM
253	3	7/11/2023 10:28 AM
254	4	7/11/2023 10:14 AM
255	5	7/11/2023 10:05 AM
256	5	7/11/2023 9:53 AM
257	3	7/11/2023 9:40 AM
258	2	7/11/2023 9:40 AM
259	3	7/11/2023 9:38 AM
260	5	7/11/2023 9:33 AM
261	1	7/11/2023 9:29 AM
262	1	7/11/2023 9:22 AM
263	3	7/11/2023 9:21 AM
264	3	7/11/2023 9:14 AM
265	5	7/11/2023 9:07 AM
266	5	7/11/2023 8:59 AM
267	1	7/11/2023 8:54 AM
268	3	7/11/2023 8:50 AM
269	5	7/11/2023 8:47 AM
270	5	7/11/2023 8:45 AM
271	4	7/11/2023 8:44 AM
272	3	7/11/2023 8:42 AM
273	3	7/11/2023 8:42 AM
274	3	7/11/2023 8:41 AM
275	2	7/11/2023 8:40 AM
276	5	7/11/2023 8:39 AM
277	5	7/11/2023 8:37 AM
278	4	7/11/2023 8:37 AM
279	3	7/11/2023 8:32 AM
280	3	7/11/2023 8:30 AM
281	5	7/11/2023 8:30 AM
282	3	7/11/2023 8:30 AM
283	4	7/11/2023 8:29 AM
284	5	7/11/2023 8:26 AM
285	4	7/11/2023 8:24 AM
286	3	7/11/2023 8:23 AM

287	4	7/11/2023 8:22 AM
288	3	7/11/2023 8:22 AM
289	4	7/11/2023 8:22 AM
290	4	7/7/2023 3:10 PM
291	5	7/5/2023 8:42 PM
292	4	7/5/2023 7:51 PM
293	4	7/2/2023 9:59 PM
294	3	6/30/2023 8:52 AM
295	5	6/30/2023 7:13 AM
296	4	6/29/2023 8:04 PM
297	3	6/29/2023 4:59 PM
298	2	6/29/2023 3:10 PM
299	4	6/29/2023 1:48 PM
300	4	6/29/2023 12:54 PM
301	5	6/29/2023 12:43 PM
302	2	6/29/2023 12:37 PM
303	5	6/29/2023 12:34 PM
304	4	6/28/2023 1:39 PM
305	4	6/27/2023 11:55 PM
306	3	6/27/2023 11:01 PM
307	5	6/27/2023 10:21 PM
308	4	6/27/2023 6:57 PM
309	4	6/27/2023 5:58 AM
310	4	6/27/2023 5:08 AM
311	3	6/26/2023 9:31 PM
312	3	6/26/2023 9:24 PM
313	5	6/26/2023 8:54 PM
314	3	6/26/2023 7:56 PM
315	5	6/26/2023 6:50 PM
316	4	6/26/2023 5:20 PM
317	3	6/26/2023 4:55 PM
318	3	6/26/2023 4:15 PM
319	3	6/26/2023 4:06 PM
320	4	6/26/2023 1:38 PM

# Q29 Passive Recreation (trails, benches, picnic facilities, open lawns, etc.)



ANSWER CHOICES		AVERAGE NUMBER		TOTAL NUMBER	RESPONSES	
			3	1,073		321
Total Re	spondents: 321					
11					DATE	
#	3				DATE	
1					2/19/2024 7:23 AM	
2	5				2/17/2024 12:47 PM	
3	2				2/16/2024 8:31 PM	
4	3				2/15/2024 7:59 PM	l
5	3				2/15/2024 7:51 PM	
6	3				2/15/2024 4:51 PM	
7	5				2/15/2024 2:50 PM	
8	3				2/15/2024 2:11 AM	
9	3				2/15/2024 12:22 A	M
10	3				2/14/2024 2:47 PM	
11	4				2/14/2024 2:42 PM	
12	3				2/14/2024 2:02 PM	
13	3				2/14/2024 12:43 PM	М
14	3				2/12/2024 8:38 PM	
15	3				2/7/2024 2:40 PM	
16	5				2/7/2024 6:59 AM	
17	3				2/5/2024 7:01 PM	
18	1				2/5/2024 4:12 PM	
19	3				2/5/2024 8:17 AM	
20	1				2/5/2024 8:11 AM	

		0/=/000 : 5 55 55
21	3	2/5/2024 6:09 AM
22	4	2/4/2024 9:29 PM
23	4	2/4/2024 8:15 PM
24	4	2/4/2024 8:11 PM
25	3	2/4/2024 4:49 PM
26	3	2/4/2024 3:36 PM
27	3	2/4/2024 3:36 PM
28	5	2/4/2024 3:36 PM
29	5	2/4/2024 3:21 PM
30	3	2/4/2024 3:08 PM
31	3	2/4/2024 3:06 PM
32	3	2/4/2024 2:30 PM
33	3	2/4/2024 2:23 PM
34	3	2/4/2024 1:52 PM
35	4	2/4/2024 1:02 PM
36	3	2/4/2024 12:38 PM
37	4	2/4/2024 12:10 PM
38	3	2/4/2024 12:09 PM
39	3	2/4/2024 11:35 AM
40	3	2/4/2024 11:06 AM
41	5	2/4/2024 10:56 AM
42	4	2/4/2024 10:34 AM
43	3	2/4/2024 10:34 AM
44	3	2/4/2024 10:18 AM
45	3	2/4/2024 10:03 AM
46	3	2/4/2024 9:55 AM
47	4	2/4/2024 9:53 AM
48	5	2/4/2024 9:52 AM
49	3	2/4/2024 9:48 AM
50	3	2/4/2024 9:47 AM
51	3	2/4/2024 9:41 AM
52	3	2/4/2024 9:36 AM
53	3	2/4/2024 9:29 AM
54	4	2/4/2024 9:27 AM
55	3	2/4/2024 9:27 AM
56	3	2/4/2024 9:23 AM
57	1	2/3/2024 2:44 PM
58	5	2/2/2024 6:36 AM

59	3	1/29/2024 4:29 PM
60	3	1/20/2024 9:09 PM
61	3	1/20/2024 12:24 PM
62	5	1/18/2024 8:12 PM
63	3	1/17/2024 8:59 AM
64	2	1/17/2024 8:24 AM
65	5	1/11/2024 9:48 PM
66	5	1/8/2024 8:20 AM
67	3	1/7/2024 7:46 PM
68	4	1/7/2024 9:44 AM
69	4	1/5/2024 4:47 PM
70	3	1/4/2024 10:44 PM
71	3	12/30/2023 8:51 PM
72	3	12/29/2023 2:29 PM
73	3	12/18/2023 11:32 AM
74	5	12/14/2023 7:11 PM
75	2	12/2/2023 2:46 PM
76	3	12/1/2023 9:08 PM
77	4	11/25/2023 10:12 AM
78	5	11/20/2023 7:28 PM
79	4	11/13/2023 8:14 PM
80	3	11/1/2023 10:03 AM
81	4	10/31/2023 5:20 PM
82	3	10/31/2023 2:18 PM
83	3	10/30/2023 5:21 PM
84	3	10/29/2023 3:47 PM
85	3	10/28/2023 4:56 PM
86	3	10/28/2023 1:13 PM
87	3	10/28/2023 8:18 AM
88	3	10/27/2023 6:53 PM
89	3	10/27/2023 5:40 PM
90	4	10/26/2023 9:46 PM
91	2	10/26/2023 8:58 PM
92	3	10/26/2023 5:53 PM
93	4	10/26/2023 4:03 PM
94	3	10/13/2023 10:47 PM
95	5	10/9/2023 7:39 PM
96	2	10/9/2023 3:48 PM

97	2	10/5/2023 6:07 PM
98	1	9/29/2023 1:59 PM
99	3	9/29/2023 11:34 AM
100	1	9/28/2023 6:18 PM
101	5	9/28/2023 3:46 PM
102	2	9/28/2023 12:56 PM
103	4	9/28/2023 11:11 AM
104	2	9/28/2023 9:46 AM
105	3	9/28/2023 9:22 AM
106	3	9/27/2023 9:47 PM
107	5	9/27/2023 9:31 PM
108	2	9/27/2023 7:44 PM
109	4	9/27/2023 7:22 PM
110	1	9/27/2023 6:15 PM
111	5	9/27/2023 5:20 PM
112	5	9/27/2023 5:12 PM
113	3	9/27/2023 4:38 PM
114	3	9/27/2023 4:35 PM
115	3	9/27/2023 4:20 PM
116	3	9/27/2023 3:39 PM
117	3	9/27/2023 3:33 P M
118	3	9/27/2023 3:03 PM
119	3	9/27/2023 3:03 PM
120	3	9/27/2023 2:58 PM
121	4	9/27/2023 2:55 PM
122	3	9/27/2023 2:39 PM
		9/25/2023 11:17 AM
123 124	2	9/24/2023 8:47 PM
	3	9/23/2023 8:08 AM
125	2	
126	3	9/22/2023 9:42 AM
127	3	9/20/2023 1:32 PM
128	2	9/20/2023 11:03 AM
129	2	9/19/2023 10:20 AM
130	5	9/19/2023 9:27 AM
131	4	9/19/2023 8:01 AM
132	4	9/18/2023 2:42 PM
133	3	9/18/2023 1:19 PM
134	2	9/18/2023 12:07 PM

135	5	9/16/2023 5:56 PM
136	3	9/16/2023 12:42 PM
137	3	9/16/2023 8:05 AM
138	2	9/15/2023 10:18 PM
139	3	9/15/2023 8:04 PM
140	5	9/15/2023 7:42 PM
141	5	9/15/2023 4:24 PM
142	5	9/15/2023 9:26 AM
143	5	9/12/2023 4:32 PM
144	3	9/12/2023 9:38 AM
145	5	9/12/2023 8:51 AM
146	2	9/10/2023 5:03 PM
147	3	9/10/2023 3:30 PM
148	3	9/9/2023 8:36 PM
149	3	9/8/2023 10:46 PM
150	3	9/8/2023 1:20 PM
151	1	9/8/2023 8:55 AM
152	4	9/8/2023 8:26 AM
153	3	9/8/2023 8:16 AM
154	2	9/8/2023 8:00 AM
155	4	9/8/2023 7:50 AM
156	3	9/8/2023 7:42 AM
157	5	9/8/2023 7:01 AM
158	4	9/8/2023 6:36 AM
159	3	9/8/2023 5:11 AM
160	5	9/7/2023 1:21 PM
161	5	8/30/2023 2:07 PM
162	3	8/29/2023 10:12 PM
163	3	8/29/2023 8:13 AM
164	1	8/28/2023 2:21 PM
165	3	8/28/2023 1:36 PM
166	3	8/23/2023 12:33 PM
167	5	8/23/2023 5:42 AM
168	2	8/19/2023 12:23 PM
169	2	8/16/2023 6:21 PM
170	5	8/16/2023 2:56 PM
171	5	8/14/2023 8:31 AM
172	2	8/8/2023 7:19 PM

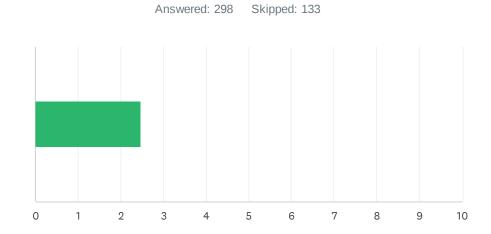
173	2	8/7/2023 11:18 PM
174	4	8/7/2023 12:52 PM
175	3	8/6/2023 10:49 AM
176	5	8/5/2023 11:38 AM
177	4	8/3/2023 2:03 PM
178	4	7/31/2023 6:58 PM
179	3	7/31/2023 4:01 PM
180	3	7/28/2023 12:03 AM
181	5	7/27/2023 1:17 PM
182	5	7/27/2023 1:13 PM
183	4	7/27/2023 1:13 PM
184	3	7/27/2023 1:05 PM
185	3	7/27/2023 1:05 PM
186	3	7/27/2023 11:51 AM
187	3	7/26/2023 12:58 PM
188	4	7/21/2023 3:14 PM
189	2	7/20/2023 7:24 PM
190	4	7/20/2023 7:19 PM
191	5	7/19/2023 7:29 AM
192	5	7/18/2023 6:15 PM
193	3	7/18/2023 7:25 AM
194	3	7/17/2023 1:18 PM
195	2	7/16/2023 8:06 PM
196	3	7/16/2023 7:39 PM
197	3	7/15/2023 7:47 AM
198	5	7/14/2023 9:07 PM
199	3	7/14/2023 7:31 PM
200	3	7/14/2023 11:55 AM
201	4	7/14/2023 10:48 AM
202	3	7/14/2023 7:57 AM
203	5	7/13/2023 8:15 PM
204	4	7/13/2023 1:40 PM
205	4	7/13/2023 1:27 PM
206	3	7/13/2023 9:30 AM
207	2	7/12/2023 8:54 PM
208	3	7/12/2023 7:13 PM
209	3	7/12/2023 2:21 PM
210	4	7/12/2023 2:19 PM

211	5	7/12/2023 1:44 PM
212	5	7/12/2023 12:48 PM
213	4	7/12/2023 10:41 AM
214	4	7/12/2023 9:55 AM
215	4	7/12/2023 8:57 AM
216	3	7/12/2023 8:39 AM
217	2	7/12/2023 8:35 AM
218	3	7/12/2023 8:11 AM
219	5	7/12/2023 8:00 AM
220	1	7/11/2023 9:57 PM
221	3	7/11/2023 9:36 PM
222	4	7/11/2023 8:06 PM
223	5	7/11/2023 7:45 PM
224	4	7/11/2023 6:01 PM
225	4	7/11/2023 5:52 PM
226	3	7/11/2023 5:49 PM
227	1	7/11/2023 5:13 PM
228	4	7/11/2023 4:46 PM
229	5	7/11/2023 4:33 PM
230	3	7/11/2023 4:30 PM
231	4	7/11/2023 4:28 PM
232	3	7/11/2023 4:13 PM
233	3	7/11/2023 4:10 PM
234	3	7/11/2023 3:21 PM
235	3	7/11/2023 2:38 PM
236	2	7/11/2023 2:16 PM
237	4	7/11/2023 1:49 PM
238	4	7/11/2023 1:01 PM
239	5	7/11/2023 12:57 PM
240	1	7/11/2023 12:40 PM
241	2	7/11/2023 12:27 PM
242	3	7/11/2023 12:12 PM
243	5	7/11/2023 12:05 PM
244	2	7/11/2023 12:03 PM
245	3	7/11/2023 11:48 AM
246	3	7/11/2023 11:45 AM
247	3	7/11/2023 11:41 AM
248	5	7/11/2023 11:34 AM

249	3	7/11/2023 11:10 AM
250	3	7/11/2023 10:53 AM
251	4	7/11/2023 10:53 AM
252	3	7/11/2023 10:44 AM
253	3	7/11/2023 10:28 AM
254	4	7/11/2023 10:14 AM
255	5	7/11/2023 10:05 AM
256	1	7/11/2023 9:53 AM
257	3	7/11/2023 9:40 AM
258	2	7/11/2023 9:40 AM
259	3	7/11/2023 9:38 AM
260	5	7/11/2023 9:33 AM
261	1	7/11/2023 9:29 AM
262	5	7/11/2023 9:22 AM
263	3	7/11/2023 9:21 AM
264	3	7/11/2023 9:14 AM
265	5	7/11/2023 9:07 AM
266	3	7/11/2023 8:59 AM
267	1	7/11/2023 8:54 AM
268	3	7/11/2023 8:50 AM
269	5	7/11/2023 8:47 AM
270	5	7/11/2023 8:45 AM
271	3	7/11/2023 8:44 AM
272	3	7/11/2023 8:42 AM
273	3	7/11/2023 8:42 AM
274	3	7/11/2023 8:41 AM
275	2	7/11/2023 8:40 AM
276	3	7/11/2023 8:39 AM
277	5	7/11/2023 8:37 AM
278	4	7/11/2023 8:37 AM
279	3	7/11/2023 8:32 AM
280	2	7/11/2023 8:30 AM
281	3	7/11/2023 8:30 AM
282	3	7/11/2023 8:30 AM
283	4	7/11/2023 8:29 AM
284	3	7/11/2023 8:26 AM
285	3	7/11/2023 8:24 AM
286	3	7/11/2023 8:23 AM

287	3	7/11/2023 8:22 AM
288	3	7/11/2023 8:22 AM
289	4	7/11/2023 8:22 AM
290	4	7/7/2023 3:10 PM
291	3	7/5/2023 8:42 PM
292	4	7/5/2023 7:51 PM
293	3	7/2/2023 9:59 PM
294	3	6/30/2023 8:52 AM
295	5	6/30/2023 7:13 AM
296	2	6/29/2023 8:04 PM
297	2	6/29/2023 4:59 PM
298	3	6/29/2023 3:10 PM
299	4	6/29/2023 1:48 PM
300	4	6/29/2023 12:54 PM
301	4	6/29/2023 12:43 PM
302	2	6/29/2023 12:37 PM
303	5	6/29/2023 12:34 PM
304	4	6/28/2023 1:39 PM
305	3	6/27/2023 11:55 PM
306	1	6/27/2023 11:01 PM
307	3	6/27/2023 10:21 PM
308	3	6/27/2023 6:57 PM
309	2	6/27/2023 1:52 PM
310	3	6/27/2023 5:58 AM
311	4	6/27/2023 5:08 AM
312	3	6/26/2023 9:31 PM
313	3	6/26/2023 9:24 PM
314	5	6/26/2023 8:54 PM
315	3	6/26/2023 7:56 PM
316	5	6/26/2023 6:50 PM
317	4	6/26/2023 5:20 PM
318	2	6/26/2023 4:55 PM
319	3	6/26/2023 4:15 PM
320	3	6/26/2023 4:06 PM
321	4	6/26/2023 1:38 PM

# Q30 Active Recreation (athletic fields, courts, pools, fitness equipment, etc.)



ANSWER CHOICES		AVERAGE NUMBER		TOTAL NUMBER		RESPONSES
			2		738	298
Total Re	espondents: 298					
#						DATE
1	2					2/19/2024 7:23 AM
2	3					2/17/2024 12:47 PM
3	1					2/16/2024 8:31 PM
4	2					2/15/2024 7:59 PM
5	1					2/15/2024 7:51 PM
6	2					2/15/2024 4:51 PM
7	4					2/15/2024 2:50 PM
8	1					2/15/2024 2:11 AM
9	2					2/15/2024 12:22 AM
10	3					2/14/2024 2:47 PM
11	4					2/14/2024 2:42 PM
12	3					2/14/2024 2:02 PM
13	3					2/14/2024 12:43 PM
14	2					2/12/2024 8:38 PM
15	1					2/7/2024 2:40 PM
16	1					2/7/2024 6:59 AM
17	3					2/5/2024 7:01 PM
18	3					2/5/2024 4:12 PM
19	3					2/5/2024 8:17 AM

20	1	2/5/2024 0:44 444
20	1	2/5/2024 8:11 AM
21	1	2/5/2024 6:09 AM
22	3 ————————————————————————————————————	2/4/2024 9:29 PM
23	3	2/4/2024 8:15 PM
24	1	2/4/2024 8:11 PM
25	3	2/4/2024 4:42 PM
26	5	2/4/2024 3:36 PM
27	4	2/4/2024 3:36 PM
28	3	2/4/2024 3:36 PM
29	5	2/4/2024 3:21 PM
30	3	2/4/2024 3:08 PM
31	1	2/4/2024 3:06 PM
32	2	2/4/2024 2:30 PM
33	3	2/4/2024 2:23 PM
34	3	2/4/2024 1:52 PM
35	3	2/4/2024 1:02 PM
36	3	2/4/2024 12:38 PM
37	4	2/4/2024 12:10 PM
38	3	2/4/2024 12:09 PM
39	4	2/4/2024 11:35 AM
40	3	2/4/2024 11:06 AM
41	1	2/4/2024 10:56 AM
42	1	2/4/2024 10:34 AM
43	2	2/4/2024 10:34 AM
44	1	2/4/2024 10:03 AM
45	2	2/4/2024 9:53 AM
46	3	2/4/2024 9:52 AM
47	3	2/4/2024 9:48 AM
48	3	2/4/2024 9:47 AM
49	1	2/4/2024 9:41 AM
50	2	2/4/2024 9:36 AM
51	1	2/4/2024 9:29 AM
52	3	2/4/2024 9:27 AM
53	1	2/4/2024 9:27 AM
54	1	2/3/2024 2:44 PM
55	3	2/2/2024 6:36 AM
56	3	1/29/2024 4:29 PM
57	1	1/20/2024 9:09 PM

58	3	1/20/2024 12:24 PM
59	1	1/18/2024 8:12 PM
60	1	1/17/2024 8:59 AM
61	2	1/17/2024 8:39 AW 1/17/2024 8:24 AM
62	2	1/11/2024 9:48 PM
63	5	1/8/2024 8:20 AM
64	1	1/7/2024 7:46 PM
65	2	1/7/2024 9:44 AM
66	4	1/5/2024 4:47 PM
67	3	12/30/2023 8:51 PM
68	2	12/29/2023 2:29 PM
69	3	12/18/2023 11:32 AM
70	5	12/14/2023 7:11 PM
71	2	12/2/2023 2:46 PM
72	1	12/1/2023 9:08 PM
73	4	11/25/2023 10:12 AM
74	3	11/20/2023 7:28 PM
75	2	11/13/2023 8:14 PM
76	3	11/1/2023 10:03 AM
77	2	10/31/2023 5:20 PM
78	3	10/31/2023 2:18 PM
79	3	10/30/2023 5:21 PM
80	1	10/29/2023 3:47 PM
81	3	10/28/2023 4:56 PM
82	3	10/28/2023 1:13 PM
83	5	10/28/2023 8:18 AM
84	3	10/27/2023 6:53 PM
85	3	10/27/2023 5:40 PM
86	2	10/26/2023 9:46 PM
87	3	10/26/2023 8:58 PM
88	2	10/26/2023 5:53 PM
89	2	10/26/2023 4:03 PM
90	2	10/13/2023 10:47 PM
91	5	10/9/2023 7:39 PM
92	2	10/9/2023 3:48 PM
93	2	10/5/2023 6:07 PM
94	1	9/28/2023 6:18 PM
95	5	9/28/2023 3:46 PM
	<u> </u>	3/20/2023 3.40 FIVI

96	1	9/28/2023 12:56 PM
97	2	9/28/2023 11:11 AM
98	2	9/28/2023 9:46 AM
99	3	9/28/2023 9:22 AM
100	1	9/27/2023 9:47 PM
101	3	9/27/2023 9:31 PM
102	3	9/27/2023 7:22 PM
103	5	9/27/2023 7:15 PM
104	5	9/27/2023 5:20 PM
105	3	9/27/2023 5:12 PM
106	5	9/27/2023 4:38 PM
107	3	9/27/2023 4:35 PM
108	3	9/27/2023 4:20 PM
109	1	9/27/2023 3:39 PM
110	3	9/27/2023 3:22 PM
111	3	9/27/2023 3:03 PM
112	2	9/27/2023 3:01 PM
113	2	9/27/2023 2:58 PM
114	3	9/27/2023 2:55 PM
115	1	9/24/2023 8:47 PM
116	4	9/23/2023 8:08 AM
117	3	9/20/2023 1:32 PM
118	3	9/20/2023 11:03 AM
119	2	9/19/2023 10:20 AM
120	2	9/19/2023 8:01 AM
121	1	9/18/2023 2:42 PM
122	3	9/18/2023 12:07 PM
123	2	9/16/2023 5:56 PM
124	3	9/16/2023 12:42 PM
125	1	9/15/2023 10:18 PM
126	1	9/15/2023 8:04 PM
127	3	9/15/2023 4:24 PM
128	5	9/15/2023 9:26 AM
129	3	9/12/2023 4:32 PM
130	5	9/12/2023 8:51 AM
131	1	9/10/2023 3:30 PM
132	3	9/9/2023 8:36 PM
133	3	9/8/2023 10:46 PM

134	1	9/8/2023 8:55 AM
135	1	9/8/2023 8:26 AM
136	2	9/8/2023 8:16 AM
137	3	9/8/2023 8:00 AM
138	3	9/8/2023 7:50 AM
139	3	9/8/2023 7:42 AM
140	2	9/8/2023 7:01 AM
141	3	9/8/2023 6:36 AM
142	2	9/8/2023 5:11 AM
143	5	9/7/2023 1:21 PM
144	5	8/30/2023 2:07 PM
145	3	8/29/2023 8:13 AM
146	2	8/28/2023 2:21 PM
147	1	8/28/2023 1:36 PM
148	2	8/23/2023 12:33 PM
149	5	8/23/2023 5:42 AM
150	2	8/19/2023 12:23 PM
151	2	8/16/2023 6:21 PM
152	1	8/16/2023 2:56 PM
153	5	8/14/2023 8:31 AM
154	1	8/8/2023 7:19 PM
155	1	8/7/2023 11:18 PM
156	3	8/7/2023 12:52 PM
157	3	8/6/2023 10:49 AM
158	5	8/5/2023 11:38 AM
159	4	8/3/2023 2:03 PM
160	1	7/31/2023 6:58 PM
161	2	7/31/2023 4:01 PM
162	1	7/29/2023 10:03 AM
163	3	7/28/2023 12:03 AM
164	3	7/27/2023 1:17 PM
165	1	7/27/2023 1:13 PM
166	5	7/27/2023 1:13 PM
167	3	7/27/2023 1:05 PM
168	2	7/27/2023 1:05 PM
169	1	7/27/2023 11:51 AM
170	2	7/26/2023 12:58 PM
171	3	7/21/2023 3:14 PM

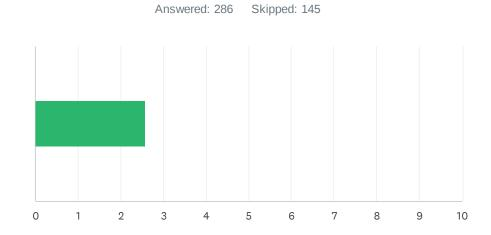
172	1	7/20/2023 7:24 PM
173	2	7/20/2023 7:19 PM
174	5	7/19/2023 7:29 AM
175	3	7/18/2023 7:25 AM
176	2	7/17/2023 1:18 PM
177	2	7/16/2023 8:06 PM
178	1	7/16/2023 7:39 PM
179	3	7/15/2023 7:47 AM
180	5	7/14/2023 9:07 PM
181	3	7/14/2023 7:31 PM
182	1	7/14/2023 11:55 AM
183	1	7/14/2023 10:48 AM
184	2	7/14/2023 7:57 AM
185	3	7/13/2023 8:15 PM
186	4	7/13/2023 1:40 PM
187	2	7/13/2023 1:27 PM
188	2	7/13/2023 9:30 AM
189	2	7/12/2023 8:54 PM
190	2	7/12/2023 7:13 PM
191	1	7/12/2023 2:21 PM
192	1	7/12/2023 2:19 PM
193	3	7/12/2023 1:44 PM
194	3	7/12/2023 10:41 AM
195	1	7/12/2023 9:55 AM
196	2	7/12/2023 8:57 AM
197	1	7/12/2023 8:39 AM
198	3	7/12/2023 8:35 AM
199	2	7/12/2023 8:11 AM
200	1	7/12/2023 8:00 AM
201	3	7/11/2023 9:57 PM
202	5	7/11/2023 9:36 PM
203	2	7/11/2023 8:06 PM
204	2	7/11/2023 6:01 PM
205	1	7/11/2023 5:52 PM
206	3	7/11/2023 5:49 PM
207	1	7/11/2023 4:46 PM
208	4	7/11/2023 4:33 PM
209	3	7/11/2023 4:30 PM

210	1	7/11/2023 4:28 PM
211	5	7/11/2023 4:13 PM
212	3	7/11/2023 4:10 PM
213	3	7/11/2023 3:21 PM
214	1	7/11/2023 2:38 PM
215	1	7/11/2023 2:16 PM
216	2	7/11/2023 1:49 PM
217	3	7/11/2023 1:38 PM
218	2	7/11/2023 1:01 PM
219	2	7/11/2023 12:57 PM
220	1	7/11/2023 12:40 PM
221	3	7/11/2023 12:27 PM
222	2	7/11/2023 12:12 PM
223	5	7/11/2023 12:05 PM
224	3	7/11/2023 11:48 AM
225	3	7/11/2023 11:45 AM
226	2	7/11/2023 11:41 AM
227	2	7/11/2023 11:34 AM
228	1	7/11/2023 11:10 AM
229	1	7/11/2023 10:53 AM
230	1	7/11/2023 10:53 AM
231	2	7/11/2023 10:44 AM
232	2	7/11/2023 10:28 AM
233	3	7/11/2023 10:14 AM
234	4	7/11/2023 10:05 AM
235	3	7/11/2023 9:53 AM
236	4	7/11/2023 9:40 AM
237	2	7/11/2023 9:40 AM
238	3	7/11/2023 9:33 AM
239	5	7/11/2023 9:22 AM
240	2	7/11/2023 9:21 AM
241	2	7/11/2023 9:14 AM
242	5	7/11/2023 9:07 AM
243	3	7/11/2023 8:59 AM
244	4	7/11/2023 8:54 AM
245	3	7/11/2023 8:50 AM
246	2	7/11/2023 8:47 AM
247	5	7/11/2023 8:45 AM

248	2	7/11/2023 8:44 AM
		7/11/2023 8:44 AM 7/11/2023 8:42 AM
249	3	
250	1	7/11/2023 8:42 AM
251	3	7/11/2023 8:41 AM
252	4	7/11/2023 8:40 AM
253	1	7/11/2023 8:39 AM
254	5	7/11/2023 8:37 AM
255	3	7/11/2023 8:37 AM
256	1	7/11/2023 8:32 AM
257	1	7/11/2023 8:30 AM
258	2	7/11/2023 8:30 AM
259	3	7/11/2023 8:30 AM
260	3	7/11/2023 8:29 AM
261	4	7/11/2023 8:26 AM
262	2	7/11/2023 8:24 AM
263	3	7/11/2023 8:23 AM
264	2	7/11/2023 8:22 AM
265	1	7/11/2023 8:22 AM
266	1	7/11/2023 8:22 AM
267	1	7/7/2023 3:10 PM
268	1	7/5/2023 8:42 PM
269	2	7/5/2023 7:51 PM
270	3	7/2/2023 9:59 PM
271	3	6/30/2023 8:52 AM
272	2	6/30/2023 7:13 AM
273	1	6/29/2023 8:04 PM
274	2	6/29/2023 4:59 PM
275	2	6/29/2023 3:10 PM
276	2	6/29/2023 1:48 PM
277	3	6/29/2023 12:54 PM
278	3	6/29/2023 12:43 PM
279	2	6/29/2023 12:37 PM
280	5	6/29/2023 12:34 PM
281	3	6/28/2023 1:39 PM
282	1	6/27/2023 11:55 PM
283	1	6/27/2023 11:01 PM
	1	6/27/2023 10:21 PM
284	1	0/2//2020 10.21 1 101

286	4	6/27/2023 1:52 PM
287	1	6/27/2023 5:58 AM
288	3	6/27/2023 5:08 AM
289	2	6/26/2023 9:31 PM
290	1	6/26/2023 9:24 PM
291	3	6/26/2023 8:54 PM
292	2	6/26/2023 7:56 PM
293	2	6/26/2023 6:50 PM
294	2	6/26/2023 5:20 PM
295	2	6/26/2023 4:55 PM
296	1	6/26/2023 4:15 PM
297	1	6/26/2023 4:06 PM
298	2	6/26/2023 1:38 PM

## Q31 Cultural, Educational, Historic Interpretation Opportunities



ANSWE	R CHOICES	AVERAGE NUMBER	TOTAL NUMBER	RESPONSES
		3	740	286
Total Re	spondents: 286			
#	_			DATE
1	3			2/19/2024 7:23 AM
2	3			2/17/2024 12:47 PM
3	2			2/16/2024 8:31 PM
4	1			2/15/2024 7:51 PM
5	5			2/15/2024 2:50 PM
6	2			2/15/2024 2:11 AM
7	2			2/15/2024 12:22 AM
8	4			2/14/2024 2:47 PM
9	3			2/14/2024 2:02 PM
10	3			2/14/2024 12:43 PM
11	2			2/12/2024 8:38 PM
12	1			2/7/2024 2:40 PM
13	3			2/7/2024 6:59 AM
14	2			2/5/2024 7:01 PM
15	3			2/5/2024 4:12 PM
16	3			2/5/2024 8:17 AM
17	1			2/5/2024 8:11 AM
18	3			2/4/2024 9:29 PM
19	3			2/4/2024 8:11 PM
20	3			2/4/2024 4:42 PM

21	3	2/4/2024 3:36 PM
22	4	2/4/2024 3:36 PM
23	5	2/4/2024 3:21 PM
24	3	2/4/2024 3:08 PM
25	5	2/4/2024 3:06 PM
26	3	2/4/2024 2:30 PM
27	3	2/4/2024 2:23 PM
28	2	2/4/2024 1:52 PM
29	3	2/4/2024 1:02 PM
30	2	2/4/2024 12:38 PM
31	3	2/4/2024 12:10 PM
32	3	2/4/2024 12:09 PM
33	3	2/4/2024 11:35 AM
34	2	2/4/2024 11:06 AM
35	2	2/4/2024 10:56 AM
36	1	2/4/2024 10:34 AM
37	2	2/4/2024 10:34 AM
38	3	2/4/2024 10:03 AM
39	3	2/4/2024 9:53 AM
40	3	2/4/2024 9:52 AM
41	2	2/4/2024 9:48 AM
42	3	2/4/2024 9:47 AM
43	1	2/4/2024 9:41 AM
44	3	2/4/2024 9:36 AM
45	3	2/4/2024 9:29 AM
46	3	2/4/2024 9:27 AM
47	3	2/4/2024 9:27 AM
48	1	2/3/2024 2:44 PM
49	3	2/2/2024 6:36 AM
50	3	1/29/2024 4:29 PM
51	2	1/20/2024 9:09 PM
52	1	1/20/2024 12:24 PM
53	1	1/18/2024 8:12 PM
54	1	1/17/2024 8:59 AM
55	3	1/17/2024 8:24 AM
56	2	1/11/2024 9:48 PM
57	5	1/8/2024 8:20 AM
58	1	1/7/2024 7:46 PM

59	3	1/7/2024 9:44 AM
60	5	1/5/2024 4:47 PM
61	3	12/30/2023 8:51 PM
62	4	12/29/2023 2:29 PM
63	3	12/14/2023 7:11 PM
64	1	12/2/2023 2:46 PM
65	1	12/1/2023 9:08 PM
66	2	11/25/2023 10:12 AM
67	3	11/20/2023 7:28 PM
68	2	11/13/2023 8:14 PM
69	4	11/1/2023 10:03 AM
70	3	10/31/2023 5:20 PM
71	3	10/31/2023 2:18 PM
72	3	10/30/2023 5:21 PM
73	2	10/29/2023 3:47 PM
74	3	10/28/2023 4:56 PM
75	3	10/28/2023 1:13 PM
76	3	10/27/2023 5:40 PM
77	3	10/26/2023 9:46 PM
78	3	10/26/2023 8:58 PM
79	2	10/26/2023 5:53 PM
80	2	10/26/2023 4:03 PM
81	3	10/13/2023 10:47 PM
82	5	10/9/2023 7:39 PM
83	2	10/9/2023 3:48 PM
84	5	10/5/2023 6:07 PM
85	1	9/29/2023 1:59 PM
86	1	9/28/2023 6:18 PM
87	1	9/28/2023 3:46 PM
88	3	9/28/2023 12:56 PM
89	2	9/28/2023 11:11 AM
90	2	9/28/2023 9:46 AM
91	3	9/28/2023 9:22 AM
92	4	9/27/2023 9:31 PM
93	4	9/27/2023 7:22 PM
94	5	9/27/2023 7:15 PM
95	5	9/27/2023 5:20 PM
96	3	9/27/2023 5:12 PM

97	3	9/27/2023 4:38 PM
98	3	9/27/2023 4:35 PM
99	3	9/27/2023 4:20 PM
100	1	9/27/2023 3:39 PM
101	2	9/27/2023 3:22 PM
102	3	9/27/2023 3:03 PM
103	3	9/27/2023 3:01 PM
104	2	9/27/2023 2:58 PM
105	3	9/27/2023 2:55 PM
106	2	9/27/2023 2:41 PM
107	1	9/27/2023 2:39 PM
108	1	9/25/2023 11:17 AM
109	1	9/24/2023 8:47 PM
110	4	9/23/2023 8:08 AM
111	3	9/22/2023 9:42 AM
112	3	9/20/2023 1:32 PM
113	3	9/20/2023 11:03 AM
114	1	9/19/2023 10:20 AM
115	2	9/19/2023 8:01 AM
116	3	9/18/2023 2:42 PM
117	2	9/18/2023 12:07 PM
118	2	9/16/2023 5:56 PM
119	2	9/16/2023 12:42 PM
120	2	9/15/2023 10:18 PM
121	1	9/15/2023 8:04 PM
122	3	9/15/2023 4:24 PM
123	3	9/15/2023 9:26 AM
124	3	9/12/2023 4:32 PM
125	5	9/12/2023 8:51 AM
126	1	9/10/2023 3:30 PM
127	3	9/9/2023 8:36 PM
128	3	9/8/2023 10:46 PM
129	1	9/8/2023 1:20 PM
130	1	9/8/2023 8:55 AM
131	2	9/8/2023 8:16 AM
132	1	9/8/2023 8:00 AM
133	3	9/8/2023 7:50 AM
134	3	9/8/2023 7:42 AM

135	5	9/8/2023 7:01 AM
136	3	9/8/2023 6:36 AM
137	2	9/8/2023 5:11 AM
138	5	9/7/2023 1:21 PM
139	2	8/29/2023 10:12 PM
140	1	8/29/2023 8:13 AM
141	3	8/28/2023 2:21 PM
142	3	8/28/2023 1:36 PM
143	3	8/23/2023 12:33 PM
144	5	8/23/2023 5:42 AM
145	4	8/16/2023 6:21 PM
146	2	8/16/2023 2:56 PM
147	3	8/14/2023 8:31 AM
148	1	8/8/2023 7:19 PM
149	3	8/7/2023 12:52 PM
150	3	8/6/2023 10:49 AM
151	5	8/5/2023 11:38 AM
152	5	8/3/2023 2:03 PM
153	3	7/31/2023 6:58 PM
154	3	7/29/2023 10:03 AM
155	3	7/28/2023 12:03 AM
156	3	7/27/2023 1:17 PM
157	2	7/27/2023 1:13 PM
158	3	7/27/2023 1:13 PM
159	3	7/27/2023 1:05 PM
160	2	7/27/2023 1:05 PM
161	1	7/27/2023 11:51 AM
162	3	7/26/2023 12:58 PM
163	3	7/21/2023 3:14 PM
164	1	7/20/2023 7:24 PM
165	3	7/20/2023 7:19 PM
166	5	7/19/2023 7:29 AM
167	3	7/18/2023 7:25 AM
168	2	7/17/2023 1:18 PM
169	2	7/16/2023 8:06 PM
170	2	7/16/2023 7:39 PM
171	1	7/15/2023 7:47 AM
172	4	7/14/2023 9:07 PM

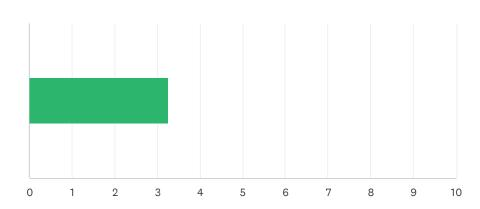
173	1	7/14/2023 7:31 PM
174	1	7/14/2023 11:55 AM
175	3	7/14/2023 10:48 AM
176	2	7/14/2023 7:57 AM
177	3	7/13/2023 8:15 PM
178	4	7/13/2023 1:40 PM
179	3	7/13/2023 1:27 PM
180	2	7/13/2023 9:30 AM
181	1	7/12/2023 8:54 PM
182	2	7/12/2023 7:13 PM
183	3	7/12/2023 2:21 PM
184	2	7/12/2023 2:19 PM
185	1	7/12/2023 1:44 PM
186	3	7/12/2023 10:41 AM
187	1	7/12/2023 9:55 AM
188	2	7/12/2023 8:57 AM
189	1	7/12/2023 8:39 AM
190	5	7/12/2023 8:35 AM
191	2	7/12/2023 8:11 AM
192	5	7/12/2023 8:00 AM
193	3	7/11/2023 9:57 PM
194	1	7/11/2023 9:36 PM
195	2	7/11/2023 8:06 PM
196	4	7/11/2023 6:01 PM
197	1	7/11/2023 5:52 PM
198	3	7/11/2023 5:49 PM
199	3	7/11/2023 4:46 PM
200	3	7/11/2023 4:33 PM
201	3	7/11/2023 4:30 PM
202	1	7/11/2023 4:28 PM
203	3	7/11/2023 4:13 PM
204	3	7/11/2023 4:10 PM
205	3	7/11/2023 3:21 PM
206	1	7/11/2023 2:38 PM
207	1	7/11/2023 2:16 PM
208	3	7/11/2023 1:49 PM
209	3	7/11/2023 1:01 PM
210	5	7/11/2023 12:57 PM

044		7/44/0000 40 40 DM
211	1	7/11/2023 12:40 PM
212	3	7/11/2023 12:27 PM
213	1	7/11/2023 12:12 PM
214	4	7/11/2023 12:05 PM
215	3	7/11/2023 11:48 AM
216	3	7/11/2023 11:45 AM
217	3	7/11/2023 11:41 AM
218	1	7/11/2023 10:53 AM
219	1	7/11/2023 10:53 AM
220	2	7/11/2023 10:44 AM
221	1	7/11/2023 10:28 AM
222	2	7/11/2023 10:14 AM
223	4	7/11/2023 10:05 AM
224	2	7/11/2023 9:53 AM
225	3	7/11/2023 9:40 AM
226	2	7/11/2023 9:40 AM
227	2	7/11/2023 9:38 AM
228	3	7/11/2023 9:33 AM
229	1	7/11/2023 9:29 AM
230	5	7/11/2023 9:22 AM
231	3	7/11/2023 9:21 AM
232	1	7/11/2023 9:14 AM
233	3	7/11/2023 9:07 AM
234	1	7/11/2023 8:59 AM
235	1	7/11/2023 8:54 AM
236	2	7/11/2023 8:50 AM
237	4	7/11/2023 8:47 AM
238	3	7/11/2023 8:45 AM
239	2	7/11/2023 8:44 AM
240	3	7/11/2023 8:42 AM
241	3	7/11/2023 8:42 AM
242	3	7/11/2023 8:41 AM
243	3	7/11/2023 8:40 AM
244	1	7/11/2023 8:39 AM
245	4	7/11/2023 8:37 AM
246	3	7/11/2023 8:37 AM
247	2	7/11/2023 8:32 AM
247		

249		
	3	7/11/2023 8:30 AM
250	3	7/11/2023 8:30 AM
251	3	7/11/2023 8:29 AM
252	4	7/11/2023 8:26 AM
253	2	7/11/2023 8:24 AM
254	3	7/11/2023 8:23 AM
255	3	7/11/2023 8:22 AM
256	3	7/11/2023 8:22 AM
257	1	7/11/2023 8:22 AM
258	2	7/7/2023 3:10 PM
259	3	7/5/2023 8:42 PM
260	3	7/5/2023 7:51 PM
261	3	7/2/2023 9:59 PM
262	3	6/30/2023 8:52 AM
263	3	6/30/2023 7:13 AM
264	2	6/29/2023 8:04 PM
265	2	6/29/2023 4:59 PM
266	2	6/29/2023 3:10 PM
267	2	6/29/2023 1:48 PM
268	3	6/29/2023 12:54 PM
269	4	6/29/2023 12:37 PM
270	5	6/29/2023 12:34 PM
271	3	6/28/2023 1:39 PM
272	1	6/27/2023 11:55 PM
273	1	6/27/2023 11:01 PM
274	2	6/27/2023 10:21 PM
275	3	6/27/2023 6:57 PM
276	2	6/27/2023 5:58 AM
277	1	6/27/2023 5:08 AM
278	2	6/26/2023 9:31 PM
279	5	6/26/2023 8:54 PM
280	3	6/26/2023 7:56 PM
281	1	6/26/2023 6:50 PM
282	2	6/26/2023 5:20 PM
283	2	6/26/2023 4:55 PM
284	3	6/26/2023 4:15 PM
285	2	6/26/2023 4:06 PM
200		

# Q32 Community Event Space





ANSWER CHOICES		AVERAGE NUMBER		TOTAL NUMBER		RESPONSES
			3		991	304
Total Re	espondents: 304					
,,						2475
#						DATE
1	3					2/19/2024 7:23 AM
2	5 					2/17/2024 12:47 PM
3	5					2/16/2024 8:31 PM
4	3					2/15/2024 7:59 PM
5	3					2/15/2024 7:51 PM
6	2					2/15/2024 4:51 PM
7	5					2/15/2024 2:50 PM
8	3					2/15/2024 2:11 AM
9	2					2/15/2024 12:22 AM
10	4					2/14/2024 2:47 PM
11	4					2/14/2024 2:42 PM
12	3					2/14/2024 2:02 PM
13	4					2/14/2024 12:43 PM
14	3					2/12/2024 8:38 PM
15	3					2/7/2024 2:40 PM
16	3					2/7/2024 6:59 AM
17	3					2/5/2024 7:01 PM
18	3					2/5/2024 4:12 PM
19	3					2/5/2024 8:17 AM
20	1					2/5/2024 8:11 AM

		<b></b>
21	2	2/5/2024 6:09 AM
22	4	2/4/2024 9:29 PM
23	3	2/4/2024 8:11 PM
24	3	2/4/2024 4:42 PM
25	1	2/4/2024 3:36 PM
26	3	2/4/2024 3:36 PM
27	5	2/4/2024 3:21 PM
28	3	2/4/2024 3:08 PM
29	4	2/4/2024 3:06 PM
30	3	2/4/2024 2:30 PM
31	3	2/4/2024 2:23 PM
32	3	2/4/2024 1:52 PM
33	4	2/4/2024 1:02 PM
34	3	2/4/2024 12:38 PM
35	3	2/4/2024 12:10 PM
36	3	2/4/2024 12:09 PM
37	3	2/4/2024 11:35 AM
38	3	2/4/2024 11:06 AM
39	3	2/4/2024 10:34 AM
40	3	2/4/2024 10:34 AM
41	3	2/4/2024 10:03 AM
42	3	2/4/2024 9:55 AM
43	3	2/4/2024 9:53 AM
44	4	2/4/2024 9:52 AM
45	3	2/4/2024 9:48 AM
46	3	2/4/2024 9:47 AM
47	3	2/4/2024 9:41 AM
48	5	2/4/2024 9:36 AM
49	2	2/4/2024 9:29 AM
50	4	2/4/2024 9:27 AM
51	4	2/4/2024 9:27 AM
52	3	2/3/2024 2:44 PM
53	3	2/2/2024 6:36 AM
54	3	1/29/2024 4:29 PM
55	4	1/20/2024 9:09 PM
56	3	1/20/2024 12:24 PM
	5	1/18/2024 8:12 PM
57		2, 20, 202 : 0:22 :

59	2	1/17/2024 8:24 AM
60	4	1/11/2024 9:48 PM
61	5	1/8/2024 8:20 AM
62	3	1/7/2024 7:46 PM
63	3	1/7/2024 9:44 AM
64	3	1/5/2024 4:47 PM
65	3	12/30/2023 8:51 PM
66	5	12/29/2023 2:29 PM
67	3	12/18/2023 11:32 AM
68	5	12/14/2023 7:11 PM
69	2	12/2/2023 2:46 PM
70	1	12/1/2023 9:08 PM
71	2	11/25/2023 10:12 AM
72	4	11/20/2023 7:28 PM
73	1	11/13/2023 8:14 PM
74	4	11/1/2023 10:03 AM
75	3	10/31/2023 5:20 PM
76	3	10/31/2023 2:18 PM
77	4	10/30/2023 5:21 PM
78	3	10/29/2023 3:47 PM
79	4	10/28/2023 4:56 PM
80	2	10/28/2023 1:13 PM
81	3	10/28/2023 8:18 AM
82	2	10/27/2023 6:53 PM
83	3	10/27/2023 5:40 PM
84	3	10/26/2023 9:46 PM
85	3	10/26/2023 8:58 PM
86	3	10/26/2023 5:53 PM
87	3	10/26/2023 4:03 PM
88	3	10/13/2023 10:47 PM
89	5	10/9/2023 7:39 PM
90	2	10/9/2023 3:48 PM
91	2	10/5/2023 6:07 PM
92	1	9/29/2023 1:59 PM
93	3	9/29/2023 11:34 AM
94	1	9/28/2023 6:18 PM
95	5	9/28/2023 3:46 PM
96	2	9/28/2023 12:56 PM

97	3	9/28/2023 11:11 AM
98	3	9/28/2023 9:46 AM
99	3	9/28/2023 9:22 AM
100	2	9/28/2023 7:22 AM
101	2	9/27/2023 9:47 PM
102	4	9/27/2023 9:31 PM
103	3	9/27/2023 7:22 PM
104	5	9/27/2023 7:15 PM
105	5	9/27/2023 5:20 PM
106	4	9/27/2023 5:12 PM
107	3	9/27/2023 4:38 PM
108	3	9/27/2023 4:35 PM
109	3	9/27/2023 4:20 PM
110	1	9/27/2023 3:39 PM
111	3	9/27/2023 3:22 PM
112	3	9/27/2023 3:03 PM
113	4	9/27/2023 3:01 PM
114	1	9/27/2023 2:58 PM
115	3	9/27/2023 2:55 PM
116	3	9/27/2023 2:41 PM
117	3	9/25/2023 11:17 AM
118	1	9/24/2023 8:47 PM
119	3	9/23/2023 8:08 AM
120	3	9/20/2023 1:32 PM
121	3	9/20/2023 11:03 AM
122	2	9/19/2023 10:20 AM
123	4	9/19/2023 8:01 AM
124	1	9/18/2023 2:42 PM
125	2	9/18/2023 12:07 PM
126	3	9/16/2023 5:56 PM
127	4	9/16/2023 12:42 PM
128	5	9/16/2023 8:05 AM
129	2	9/15/2023 10:18 PM
130	3	9/15/2023 8:04 PM
131	4	9/15/2023 4:24 PM
132	3	9/15/2023 9:26 AM
133	3	9/12/2023 4:32 PM
134	3	9/12/2023 9:38 AM

135	5	9/12/2023 8:51 AM
136	3	9/10/2023 3:30 PM
137	3	9/9/2023 8:36 PM
138	3	9/8/2023 10:46 PM
139	3	9/8/2023 1:20 PM
140	3	9/8/2023 8:55 AM
141	2	9/8/2023 8:26 AM
142	3	9/8/2023 8:16 AM
143	3	9/8/2023 8:00 AM
144	5	9/8/2023 7:50 AM
145	5	9/8/2023 7:42 AM
146	5	9/8/2023 7:01 AM
147	3	9/8/2023 6:36 AM
148	3	9/8/2023 5:11 AM
149	5	9/7/2023 1:21 PM
150	5	8/30/2023 2:07 PM
151	4	8/29/2023 10:12 PM
152	3	8/29/2023 8:13 AM
153	2	8/28/2023 2:21 PM
154	3	8/28/2023 1:36 PM
155	3	8/23/2023 12:33 PM
156	5	8/23/2023 5:42 AM
157	5	8/16/2023 6:21 PM
158	2	8/16/2023 2:56 PM
159	5	8/14/2023 8:31 AM
160	2	8/8/2023 7:19 PM
161	2	8/7/2023 11:18 PM
162	3	8/7/2023 12:52 PM
163	4	8/6/2023 10:49 AM
164	5	8/5/2023 11:38 AM
165	5	8/3/2023 2:03 PM
166	3	7/31/2023 6:58 PM
167	3	7/31/2023 4:01 PM
168	3	7/29/2023 10:03 AM
169	3	7/28/2023 12:03 AM
170	3	7/27/2023 1:17 PM
171	3	7/27/2023 1:13 PM
	4	7/27/2023 1:13 PM

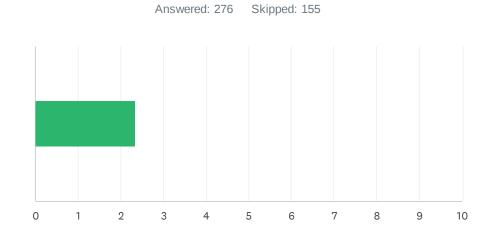
173	5	7/27/2023 1:05 PM
174	3	7/27/2023 1:05 PM
175	3	7/27/2023 11:51 AM
176	3	7/26/2023 12:58 PM
177	3	7/21/2023 3:14 PM
178	3	7/20/2023 7:24 PM
179	2	7/20/2023 7:19 PM
180	5	7/19/2023 7:29 AM
181	4	7/18/2023 7:25 AM
182	3	7/17/2023 1:18 PM
183	3	7/16/2023 8:06 PM
184	3	7/16/2023 7:39 PM
185	1	7/15/2023 7:47 AM
186	4	7/14/2023 9:07 PM
187	3	7/14/2023 7:31 PM
188	3	7/14/2023 11:55 AM
189	2	7/14/2023 10:48 AM
190	2	7/14/2023 7:57 AM
191	2	7/13/2023 8:15 PM
192	4	7/13/2023 1:40 PM
193	3	7/13/2023 1:27 PM
194	4	7/13/2023 9:30 AM
195	1	7/12/2023 8:54 PM
196	3	7/12/2023 7:13 PM
197	5	7/12/2023 2:21 PM
198	4	7/12/2023 2:19 PM
199	3	7/12/2023 1:44 PM
200	3	7/12/2023 10:41 AM
201	3	7/12/2023 9:55 AM
202	4	7/12/2023 8:57 AM
203	3	7/12/2023 8:39 AM
204	5	7/12/2023 8:35 AM
205	3	7/12/2023 8:11 AM
206	5	7/12/2023 8:00 AM
207	5	7/11/2023 9:57 PM
208	3	7/11/2023 9:36 PM
209	5	7/11/2023 8:06 PM
210	5	7/11/2023 7:45 PM

211	4	7/11/2023 6:01 PM
212	5	7/11/2023 5:52 PM
213		7/11/2023 5:49 PM
213	3	7/11/2023 5:49 PW
215	5	7/11/2023 4:33 PM
216	4	7/11/2023 4:30 PM
217	4	7/11/2023 4:28 PM
218	3	7/11/2023 4:13 PM
219	3	7/11/2023 4:10 PM
220	3	7/11/2023 3:21 PM
221	3	7/11/2023 2:38 PM
222	3	7/11/2023 2:16 PM
223	5	7/11/2023 1:49 PM
224	5	7/11/2023 1:38 PM
225	3	7/11/2023 1:01 PM
226	5	7/11/2023 12:57 PM
227	3	7/11/2023 12:40 PM
228	3	7/11/2023 12:27 PM
229	2	7/11/2023 12:12 PM
230	5	7/11/2023 12:05 PM
231	3	7/11/2023 12:03 PM
232	3	7/11/2023 11:48 AM
233	3	7/11/2023 11:45 AM
234	3	7/11/2023 11:41 AM
235	4	7/11/2023 11:34 AM
236	3	7/11/2023 11:10 AM
237	3	7/11/2023 10:53 AM
238	4	7/11/2023 10:53 AM
239	3	7/11/2023 10:44 AM
240	3	7/11/2023 10:28 AM
241	4	7/11/2023 10:14 AM
242	4	7/11/2023 10:05 AM
243	4	7/11/2023 9:53 AM
244	4	7/11/2023 9:40 AM
245	2	7/11/2023 9:40 AM
246	3	7/11/2023 9:33 AM
247		7/11/2023 9:22 AM
248	3	7/11/2023 9:21 AM
		1711/2020 J.Z1 /IVI

249	3	7/11/2023 9:14 AM
250	5	7/11/2023 9:07 AM
251	3	7/11/2023 8:59 AM
252	4	7/11/2023 8:54 AM
253	3	7/11/2023 8:50 AM
254	4	7/11/2023 8:47 AM
255	5	7/11/2023 8:45 AM
256	2	7/11/2023 8:44 AM
257	4	7/11/2023 8:42 AM
258	3	7/11/2023 8:42 AM
259	3	7/11/2023 8:41 AM
260	3	7/11/2023 8:40 AM
261	1	7/11/2023 8:39 AM
262	5	7/11/2023 8:37 AM
263	3	7/11/2023 8:37 AM
264	3	7/11/2023 8:32 AM
265	1	7/11/2023 8:30 AM
266	2	7/11/2023 8:30 AM
267	3	7/11/2023 8:30 AM
268	3	7/11/2023 8:29 AM
269	4	7/11/2023 8:26 AM
270	3	7/11/2023 8:24 AM
271	3	7/11/2023 8:23 AM
272	3	7/11/2023 8:22 AM
273	2	7/11/2023 8:22 AM
274	3	7/11/2023 8:22 AM
275	3	7/7/2023 3:10 PM
276	3	7/5/2023 8:42 PM
277	2	7/5/2023 7:51 PM
278	3	7/2/2023 9:59 PM
279	3	6/30/2023 8:52 AM
280	4	6/30/2023 7:13 AM
281	4	6/29/2023 8:04 PM
282	3	6/29/2023 4:59 PM
283	3	6/29/2023 3:10 PM
284	3	6/29/2023 1:48 PM
285	3	6/29/2023 12:54 PM
286	3	6/29/2023 12:37 PM

287	5	6/29/2023 12:34 PM
288	3	6/28/2023 1:39 PM
289	3	6/27/2023 11:55 PM
290	2	6/27/2023 11:01 PM
291	3	6/27/2023 10:21 PM
292	3	6/27/2023 6:57 PM
293	4	6/27/2023 5:58 AM
294	4	6/27/2023 5:08 AM
295	3	6/26/2023 9:31 PM
296	3	6/26/2023 9:24 PM
297	5	6/26/2023 8:54 PM
298	2	6/26/2023 7:56 PM
299	5	6/26/2023 6:50 PM
300	3	6/26/2023 5:20 PM
301	4	6/26/2023 4:55 PM
302	3	6/26/2023 4:15 PM
303	4	6/26/2023 4:06 PM
304	3	6/26/2023 1:38 PM

## Q33 Recreational Programming and Continuing Education Classes



ANSWE	R CHOICES	AVERAGE NUMBER		TOTAL NUMBER		RESPONSES
			2	(	649	276
Total Re	spondents: 276					
11						DATE
#	2					<b>DATE</b> 2/19/2024 7:23 AM
1						
2	1					2/17/2024 12:47 PM
3	2					2/16/2024 8:31 PM
4	2					2/15/2024 7:59 PM
5	1					2/15/2024 7:51 PM
6	2					2/15/2024 4:51 PM
7	3					2/15/2024 2:50 PM
8	1					2/15/2024 2:11 AM
9	4					2/14/2024 2:47 PM
10	3					2/14/2024 2:02 PM
11	3					2/14/2024 12:43 PM
12	2					2/12/2024 8:38 PM
13	2					2/7/2024 2:40 PM
14	5					2/7/2024 6:59 AM
15	2					2/5/2024 7:01 PM
16	1					2/5/2024 4:12 PM
17	3					2/5/2024 8:17 AM
18	1					2/5/2024 8:11 AM
19	3					2/4/2024 9:29 PM
20	3					2/4/2024 8:11 PM

21	3	2/4/2024 4:42 PM
22	2	2/4/2024 3:36 PM
23	5	2/4/2024 3:21 PM
24	3	2/4/2024 3:08 PM
25	3	2/4/2024 3:06 PM
26	2	2/4/2024 2:30 PM
27	3	2/4/2024 2:23 PM
28	3	2/4/2024 1:52 PM
29	3	2/4/2024 1:02 PM
30	2	2/4/2024 12:38 PM
31	3	2/4/2024 12:10 PM
32	2	2/4/2024 12:09 PM
33	3	2/4/2024 11:35 AM
34	2	2/4/2024 11:06 AM
35	3	2/4/2024 10:34 AM
36	2	2/4/2024 10:34 AM
37	3	2/4/2024 10:18 AM
38	3	2/4/2024 10:03 AM
39	2	2/4/2024 9:53 AM
40	3	2/4/2024 9:52 AM
41	2	2/4/2024 9:48 AM
42	3	2/4/2024 9:47 AM
43	1	2/4/2024 9:41 AM
44	2	2/4/2024 9:36 AM
45	3	2/4/2024 9:29 AM
46	3	2/4/2024 9:27 AM
47	1	2/4/2024 9:27 AM
48	1	2/3/2024 2:44 PM
49	3	2/2/2024 6:36 AM
50	3	1/29/2024 4:29 PM
51	3	1/20/2024 9:09 PM
52	1	1/20/2024 12:24 PM
53	1	1/18/2024 8:12 PM
54	1	1/17/2024 8:59 AM
55	2	1/17/2024 8:24 AM
56	5	1/11/2024 9:48 PM
57	5	1/8/2024 8:20 AM
58	1	1/7/2024 7:46 PM

59	3	12/30/2023 8:51 PM
60	3	12/29/2023 2:29 PM
61	3	12/18/2023 11:32 AM
62	5	12/14/2023 7:11 PM
63	1	12/2/2023 2:46 PM
64	1	12/1/2023 9:08 PM
65	3	11/20/2023 7:28 PM
66	2	11/13/2023 8:14 PM
67	4	11/1/2023 10:03 AM
68	3	10/31/2023 2:18 PM
69	3	10/30/2023 5:21 PM
70	1	10/29/2023 3:47 PM
71	3	10/28/2023 4:56 PM
72	2	10/28/2023 1:13 PM
73	5	10/28/2023 8:18 AM
74	3	10/27/2023 5:40 PM
75	2	10/26/2023 9:46 PM
76	3	10/26/2023 8:58 PM
77	1	10/26/2023 5:53 PM
78	2	10/26/2023 4:03 PM
79	3	10/13/2023 10:47 PM
80	5	10/9/2023 7:39 PM
81	2	10/9/2023 3:48 PM
82	3	10/5/2023 6:07 PM
83	1	9/29/2023 1:59 PM
84	1	9/28/2023 6:18 PM
85	1	9/28/2023 3:46 PM
86	2	9/28/2023 12:56 PM
87	3	9/28/2023 11:11 AM
88	2	9/28/2023 9:46 AM
89	3	9/28/2023 9:22 AM
90	2	9/28/2023 7:22 AM
91	4	9/27/2023 9:31 PM
92	3	9/27/2023 7:22 PM
93	5	9/27/2023 7:15 PM
94	5	9/27/2023 5:20 PM
95	3	9/27/2023 5:12 PM
96	3	9/27/2023 4:38 PM

97	3	9/27/2023 4:35 PM
98	3	9/27/2023 4:20 PM
99	1	9/27/2023 3:39 PM
100	2	9/27/2023 3:22 PM
101	3	9/27/2023 3:03 PM
102	1	9/27/2023 2:58 PM
103	3	9/27/2023 2:55 PM
104	1	9/24/2023 8:47 PM
105	3	9/23/2023 8:08 AM
106	1	9/22/2023 9:42 AM
107	2	9/20/2023 1:32 PM
108	2	9/20/2023 11:03 AM
109	2	9/19/2023 10:20 AM
110	1	9/19/2023 8:01 AM
111	1	9/18/2023 2:42 PM
112	2	9/18/2023 12:07 PM
113	2	9/16/2023 5:56 PM
114	2	9/16/2023 12:42 PM
115	1	9/15/2023 10:18 PM
116	1	9/15/2023 8:04 PM
117	3	9/15/2023 4:24 PM
118	2	9/15/2023 9:26 AM
119	2	9/12/2023 4:32 PM
120	3	9/12/2023 9:38 AM
121	5	9/12/2023 8:51 AM
122	1	9/10/2023 3:30 PM
123	3	9/9/2023 8:36 PM
124	2	9/8/2023 10:46 PM
125	1	9/8/2023 1:20 PM
126	1	9/8/2023 8:55 AM
127	1	9/8/2023 8:26 AM
128	2	9/8/2023 8:16 AM
129	2	9/8/2023 8:00 AM
130	3	9/8/2023 7:50 AM
131	5	9/8/2023 7:42 AM
132	2	9/8/2023 6:36 AM
133	2	9/8/2023 5:11 AM
134	5	9/7/2023 1:21 PM

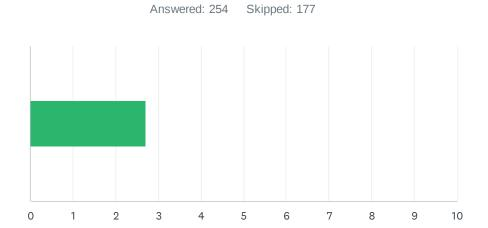
135	3	8/29/2023 10:12 PM
136	1	8/29/2023 8:13 AM
137	1	8/28/2023 1:36 PM
138	2	8/23/2023 12:33 PM
139	5	8/23/2023 5:42 AM
140	1	8/19/2023 12:23 PM
141	3	8/16/2023 6:21 PM
142	2	8/16/2023 2:56 PM
143	3	8/14/2023 8:31 AM
144	1	8/8/2023 7:19 PM
145	3	8/7/2023 12:52 PM
146	2	8/6/2023 10:49 AM
147	5	8/5/2023 11:38 AM
148	2	8/3/2023 2:03 PM
149	4	7/31/2023 6:58 PM
150	1	7/29/2023 10:03 AM
151	2	7/28/2023 12:03 AM
152	3	7/27/2023 1:17 PM
153	1	7/27/2023 1:13 PM
154	4	7/27/2023 1:13 PM
155	3	7/27/2023 1:05 PM
156	2	7/27/2023 1:05 PM
157	1	7/27/2023 11:51 AM
158	3	7/26/2023 12:58 PM
159	2	7/21/2023 3:14 PM
160	2	7/20/2023 7:24 PM
161	2	7/20/2023 7:19 PM
162	5	7/19/2023 7:29 AM
163	3	7/18/2023 7:25 AM
164	3	7/17/2023 1:18 PM
165	1	7/16/2023 8:06 PM
166	2	7/16/2023 7:39 PM
167	1	7/15/2023 7:47 AM
168	3	7/14/2023 9:07 PM
169	1	7/14/2023 7:31 PM
170	1	7/14/2023 11:55 AM
171	1	7/14/2023 10:48 AM
172	2	7/14/2023 7:57 AM

173	2	7/13/2023 8:15 PM
174	4	7/13/2023 1:40 PM
175	1	7/13/2023 1:27 PM
176	2	7/13/2023 9:30 AM
177	1	7/12/2023 8:54 PM
178	1	7/12/2023 7:13 PM
179	3	7/12/2023 2:21 PM
180	3	7/12/2023 2:19 PM
181	1	7/12/2023 1:44 PM
182	3	7/12/2023 10:41 AM
183	1	7/12/2023 9:55 AM
184	2	7/12/2023 8:57 AM
185	1	7/12/2023 8:39 AM
186	4	7/12/2023 8:35 AM
187	2	7/12/2023 8:11 AM
188	3	7/12/2023 8:00 AM
189	3	7/11/2023 9:57 PM
190	2	7/11/2023 9:36 PM
191	1	7/11/2023 8:06 PM
192	3	7/11/2023 6:01 PM
193	1	7/11/2023 5:52 PM
194	3	7/11/2023 5:49 PM
195	3	7/11/2023 4:46 PM
196	3	7/11/2023 4:33 PM
197	3	7/11/2023 4:30 PM
198	1	7/11/2023 4:28 PM
199	3	7/11/2023 4:13 PM
200	3	7/11/2023 4:10 PM
201	2	7/11/2023 3:21 PM
202	1	7/11/2023 2:38 PM
203	1	7/11/2023 2:16 PM
204	3	7/11/2023 1:49 PM
205	2	7/11/2023 1:01 PM
206	3	7/11/2023 12:57 PM
207	1	7/11/2023 12:40 PM
208	3	7/11/2023 12:27 PM
209	2	7/11/2023 12:12 PM
210	4	7/11/2023 12:05 PM

211		7/11/2022 12:02 DM
	2	7/11/2023 12:03 PM
212	3	7/11/2023 11:48 AM
213	3	7/11/2023 11:45 AM
214	3	7/11/2023 11:41 AM
215	1	7/11/2023 10:53 AM
216	2	7/11/2023 10:44 AM
217	1	7/11/2023 10:28 AM
218	3	7/11/2023 10:05 AM
219	3	7/11/2023 9:53 AM
220	3	7/11/2023 9:40 AM
221	1	7/11/2023 9:29 AM
222	3	7/11/2023 9:22 AM
223	1	7/11/2023 9:21 AM
224	2	7/11/2023 9:14 AM
225	3	7/11/2023 9:07 AM
226	3	7/11/2023 8:59 AM
227	1	7/11/2023 8:54 AM
228	1	7/11/2023 8:50 AM
229	2	7/11/2023 8:47 AM
230	2	7/11/2023 8:44 AM
231	4	7/11/2023 8:42 AM
232	2	7/11/2023 8:42 AM
233	2	7/11/2023 8:41 AM
234	3	7/11/2023 8:40 AM
235	1	7/11/2023 8:39 AM
236	3	7/11/2023 8:37 AM
237	3	7/11/2023 8:37 AM
238	2	7/11/2023 8:32 AM
239	1	7/11/2023 8:30 AM
240	1	7/11/2023 8:30 AM
241	2	7/11/2023 8:30 AM
242	3	7/11/2023 8:29 AM
243	2	7/11/2023 8:26 AM
244	2	7/11/2023 8:24 AM
245	4	7/11/2023 8:23 AM
246	3	7/11/2023 8:22 AM
247	2	7/11/2023 8:22 AM
248	1	7/11/2023 8:22 AM
-		

240	1	7/7/2022 2:10 DM
249	1	7/7/2023 3:10 PM
250	3	7/5/2023 8:42 PM
251	2	7/5/2023 7:51 PM
252	3	7/2/2023 9:59 PM
253	3	6/30/2023 8:52 AM
254	3	6/30/2023 7:13 AM
255	1	6/29/2023 8:04 PM
256	2	6/29/2023 4:59 PM
257	3	6/29/2023 3:10 PM
258	2	6/29/2023 1:48 PM
259	3	6/29/2023 12:54 PM
260	3	6/29/2023 12:37 PM
261	5	6/29/2023 12:34 PM
262	3	6/28/2023 1:39 PM
263	2	6/27/2023 11:55 PM
264	1	6/27/2023 11:01 PM
265	1	6/27/2023 10:21 PM
266	3	6/27/2023 6:57 PM
267	2	6/27/2023 5:58 AM
268	3	6/26/2023 9:31 PM
269	3	6/26/2023 8:54 PM
270	2	6/26/2023 7:56 PM
271	1	6/26/2023 6:50 PM
272	2	6/26/2023 5:20 PM
273	2	6/26/2023 4:55 PM
274	2	6/26/2023 4:15 PM
275	2	6/26/2023 4:06 PM
276	2	6/26/2023 1:38 PM

## Q34 Youth Sport League Opportunities



ANSWER	CHOICES	AVERAGE NUMBER		TOTAL NUMBER		RESPONSES	
			3		686		254
Total Res	pondents: 254						
#						DATE	
1	2					2/19/2024 7:23 AM	
2	1					2/17/2024 12:47 PM	
3	1					2/16/2024 8:31 PM	
4	3					2/15/2024 7:59 PM	
5	2					2/15/2024 7:51 PM	
6	2					2/15/2024 4:51 PM	
7	3					2/15/2024 2:50 PM	
8	1					2/15/2024 2:11 AM	
9	3					2/14/2024 2:47 PM	
10	3					2/14/2024 2:02 PM	
11	3					2/14/2024 12:43 PM	
12	1					2/12/2024 8:38 PM	
13	1					2/7/2024 2:40 PM	
14	5					2/7/2024 6:59 AM	
15	2					2/5/2024 7:01 PM	
16	5					2/5/2024 4:12 PM	
17	3					2/5/2024 8:17 AM	
18	1					2/5/2024 8:11 AM	
19	3					2/4/2024 9:29 PM	
20	5					2/4/2024 8:11 PM	

21	5	2/4/2024 3:36 PM
22	3	2/4/2024 3:36 PM
23	5	2/4/2024 3:21 PM
24	2	2/4/2024 3:08 PM
25	3	2/4/2024 3:06 PM
26	2	2/4/2024 2:30 PM
27	3	2/4/2024 2:23 PM
28	3	2/4/2024 12:38 PM
29	4	2/4/2024 12:10 PM
30	3	2/4/2024 12:09 PM
31	4	2/4/2024 11:35 AM
32	1	2/4/2024 11:06 AM
33	3	2/4/2024 10:34 AM
34	3	2/4/2024 10:34 AM
35	3	2/4/2024 9:52 AM
36	3	2/4/2024 9:48 AM
37	3	2/4/2024 9:47 AM
38	3	2/4/2024 9:36 AM
39	2	2/4/2024 9:29 AM
40	4	2/4/2024 9:27 AM
41	1	2/4/2024 9:27 AM
42	1	2/3/2024 2:44 PM
43	3	2/2/2024 6:36 AM
44	3	1/29/2024 4:29 PM
45	1	1/20/2024 9:09 PM
46	3	1/20/2024 12:24 PM
47	1	1/18/2024 8:12 PM
48	1	1/17/2024 8:59 AM
49	3	1/17/2024 8:24 AM
50	5	1/11/2024 9:48 PM
51	5	1/8/2024 8:20 AM
52	1	1/7/2024 7:46 PM
53	1	12/30/2023 8:51 PM
54	1	12/18/2023 11:32 AM
55	3	12/14/2023 7:11 PM
56	2	12/2/2023 2:46 PM
57	1	12/1/2023 9:08 PM
58	2	11/25/2023 10:12 AM

59	3	11/20/2023 7:28 PM
60	3	11/13/2023 8:14 PM
61	3	11/1/2023 10:03 AM
62	3	10/31/2023 2:18 PM
63	3	10/30/2023 5:21 PM
64	2	10/29/2023 3:47 PM
65	2	10/28/2023 4:56 PM
66	3	10/28/2023 1:13 PM
67	5	10/28/2023 8:18 AM
68	4	10/27/2023 5:40 PM
69	3	10/26/2023 9:46 PM
70	3	10/26/2023 8:58 PM
71	1	10/26/2023 5:53 PM
72	3	10/26/2023 4:03 PM
73	3	10/13/2023 10:47 PM
74	5	10/9/2023 7:39 PM
75	2	10/9/2023 3:48 PM
76	3	10/5/2023 6:07 PM
77	1	9/28/2023 6:18 PM
78	1	9/28/2023 12:56 PM
79	4	9/28/2023 11:11 AM
80	2	9/28/2023 9:46 AM
81	3	9/28/2023 9:22 AM
82	3	9/27/2023 9:31 PM
83	3	9/27/2023 7:22 PM
84	5	9/27/2023 5:20 PM
85	3	9/27/2023 5:12 PM
86	3	9/27/2023 4:38 PM
87	3	9/27/2023 4:35 PM
88	3	9/27/2023 4:20 PM
89	3	9/27/2023 3:39 PM
90	3	9/27/2023 3:22 PM
91	3	9/27/2023 3:03 PM
92	2	9/27/2023 2:58 PM
93	3	9/27/2023 2:55 PM
94	3	9/24/2023 8:47 PM
95	4	9/23/2023 8:08 AM
96	3	9/20/2023 1:32 PM

97	3	9/20/2023 11:03 AM
98	3	9/19/2023 10:20 AM
99	2	9/19/2023 8:01 AM
100	1	9/18/2023 2:42 PM
101	3	9/18/2023 12:07 PM
102	3	9/16/2023 5:56 PM
103	3	9/16/2023 12:42 PM
104	1	9/15/2023 8:04 PM
105	3	9/15/2023 4:24 PM
106	3	9/15/2023 9:26 AM
107	3	9/12/2023 4:32 PM
108	5	9/12/2023 8:51 AM
109	1	9/10/2023 3:30 PM
110	3	9/9/2023 8:36 PM
111	3	9/8/2023 10:46 PM
112	3	9/8/2023 8:55 AM
113	2	9/8/2023 8:26 AM
114	3	9/8/2023 8:00 AM
115	3	9/8/2023 7:50 AM
116	3	9/8/2023 7:42 AM
117	3	9/8/2023 7:01 AM
118	2	9/8/2023 6:36 AM
119	2	9/8/2023 5:11 AM
120	5	9/7/2023 1:21 PM
121	2	8/29/2023 10:12 PM
122	3	8/29/2023 8:13 AM
123	2	8/28/2023 2:21 PM
124	1	8/28/2023 1:36 PM
125	3	8/23/2023 12:33 PM
126	5	8/23/2023 5:42 AM
127	3	8/16/2023 6:21 PM
128	1	8/16/2023 2:56 PM
129	1	8/14/2023 8:31 AM
130	3	8/7/2023 12:52 PM
131	3	8/6/2023 10:49 AM
132	5	8/5/2023 11:38 AM
133	3	8/3/2023 2:03 PM
134	2	7/31/2023 6:58 PM

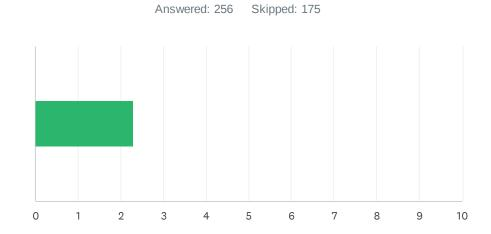
135	2	7/28/2023 12:03 AM
136	2	7/27/2023 1:17 PM
137	2	7/27/2023 1:13 PM
138	3	7/27/2023 1:05 PM
139	3	7/27/2023 11:51 AM
140	3	7/26/2023 12:58 PM
141	3	7/21/2023 3:14 PM
142	3	7/20/2023 7:24 PM
143	3	7/20/2023 7:19 PM
144	5	7/19/2023 7:29 AM
145	4	7/18/2023 7:25 AM
146	2	7/17/2023 1:18 PM
147	1	7/16/2023 8:06 PM
148	2	7/16/2023 7:39 PM
149	1	7/15/2023 7:47 AM
150	3	7/14/2023 9:07 PM
151	3	7/14/2023 7:31 PM
152	3	7/14/2023 11:55 AM
153	2	7/14/2023 7:57 AM
154	2	7/13/2023 8:15 PM
155	4	7/13/2023 1:40 PM
156	3	7/13/2023 1:27 PM
157	2	7/13/2023 9:30 AM
158	1	7/12/2023 8:54 PM
159	1	7/12/2023 7:13 PM
160	1	7/12/2023 2:21 PM
161	3	7/12/2023 2:19 PM
162	3	7/12/2023 1:44 PM
163	3	7/12/2023 10:41 AM
164	3	7/12/2023 9:55 AM
165	1	7/12/2023 8:57 AM
166	1	7/12/2023 8:39 AM
167	3	7/12/2023 8:35 AM
168	3	7/12/2023 8:11 AM
169	3	7/12/2023 8:00 AM
170	3	7/11/2023 9:57 PM
171	5	7/11/2023 9:36 PM
172	1	7/11/2023 8:06 PM

173	2	7/11/2023 6:01 PM
174	1	7/11/2023 5:52 PM
175	3	7/11/2023 5:49 PM
176	5	7/11/2023 4:46 PM
177	3	7/11/2023 4:33 PM
178	3	7/11/2023 4:30 PM
179	4	7/11/2023 4:28 PM
180	3	7/11/2023 4:13 PM
181	3	7/11/2023 4:10 PM
182	2	7/11/2023 3:21 PM
183	3	7/11/2023 2:38 PM
184	1	7/11/2023 2:16 PM
185	3	7/11/2023 1:49 PM
186	3	7/11/2023 1:01 PM
187	3	7/11/2023 12:57 PM
188	1	7/11/2023 12:40 PM
189	4	7/11/2023 12:27 PM
190	5	7/11/2023 12:05 PM
191	3	7/11/2023 12:03 PM
192	4	7/11/2023 11:48 AM
193	3	7/11/2023 11:45 AM
194	3	7/11/2023 11:41 AM
195	5	7/11/2023 11:34 AM
196	1	7/11/2023 10:53 AM
197	1	7/11/2023 10:53 AM
198	2	7/11/2023 10:44 AM
199	3	7/11/2023 10:28 AM
200	4	7/11/2023 10:05 AM
201	1	7/11/2023 9:53 AM
202	4	7/11/2023 9:40 AM
203	3	7/11/2023 9:33 AM
204	3	7/11/2023 9:22 AM
205	3	7/11/2023 9:21 AM
206	1	7/11/2023 9:14 AM
207	5	7/11/2023 9:07 AM
208	5	7/11/2023 8:54 AM
209	3	7/11/2023 8:50 AM
210	1	7/11/2023 8:47 AM

211	3	7/11/2023 8:44 AM
212	4	7/11/2023 8:42 AM
213	1	7/11/2023 8:42 AM
214	2	7/11/2023 8:41 AM
215	5	7/11/2023 8:40 AM
216	1	7/11/2023 8:39 AM
217	3	7/11/2023 8:32 AM
218	1	7/11/2023 8:30 AM
219	3	7/11/2023 8:30 AM
220	3	7/11/2023 8:29 AM
221	3	7/11/2023 8:26 AM
222	2	7/11/2023 8:24 AM
223	3	7/11/2023 8:23 AM
224	3	7/11/2023 8:22 AM
225	2	7/11/2023 8:22 AM
226	1	7/11/2023 8:22 AM
227	1	7/7/2023 3:10 PM
228	2	7/5/2023 8:42 PM
229	1	7/5/2023 7:51 PM
230	2	7/2/2023 9:59 PM
231	4	6/30/2023 8:52 AM
232	2	6/30/2023 7:13 AM
233	1	6/29/2023 8:04 PM
234	2	6/29/2023 4:59 PM
235	3	6/29/2023 3:10 PM
236	3	6/29/2023 12:54 PM
237	3	6/29/2023 12:37 PM
238	5	6/29/2023 12:34 PM
239	4	6/28/2023 1:39 PM
240	2	6/27/2023 11:55 PM
241	1	6/27/2023 11:01 PM
242	1	6/27/2023 10:21 PM
243	3	6/27/2023 6:57 PM
244	5	6/27/2023 1:52 PM
245	5	6/27/2023 5:58 AM
246	2	6/26/2023 9:31 PM
247	3	6/26/2023 8:54 PM
248	4	6/26/2023 7:56 PM

249	4	6/26/2023 6:50 PM
250	2	6/26/2023 5:20 PM
251	2	6/26/2023 4:55 PM
252	3	6/26/2023 4:15 PM
253	3	6/26/2023 4:06 PM
254	2	6/26/2023 1:38 PM

## Q35 Indoor Sports Facilities, Gymnasiums and Fitness Centers



Total Respondents: 256       #     DATE       1     1       2     5       3     1       4     2       5     1       6     2       7     3       8     1	SES
# DATE 1 1 2/19/2024 2 5 2/17/2024 3 1 2/16/2024 4 2 2 2/15/2024 5 1 2/15/2024 6 2 2/15/2024 7 3 3 2/15/2024	256
1       1         2       5         3       1         4       2         5       1         6       2         7       3	
1       1         2       5         3       1         4       2         5       1         6       2         7       3	
2       5         3       1         4       2         5       1         6       2         7       3	
3       1         4       2         5       1         6       2         7       3         2/15/2024         2/15/2024         2/15/2024	
4     2       5     1       6     2       7     3       2/15/2024       2/15/2024       2/15/2024	12:47 PM
5     1       6     2       7     3       2/15/2024       2/15/2024       2/15/2024	8:31 PM
6     2       7     3       2/15/2024       2/15/2024	7:59 PM
7 3 2/15/2024	7:51 PM
	4:51 PM
8 1 2/15/2024	2:50 PM
	2:11 AM
9 2 2/14/2024	2:47 PM
10 3 2/14/2024	2:02 PM
11 1 2/14/2024	12:43 PM
12 2 2/12/2024	8:38 PM
13 1 2/7/2024 2	:40 PM
14 3 2/7/2024 6	:59 AM
15 3 2/5/2024 7	:01 PM
16 3 2/5/2024 4	:12 PM
17 4 2/5/2024 8	:17 AM
18 1 2/5/2024 8	:11 AM
19 2 2/4/2024 9	:29 PM
20 3 2/4/2024 8	:11 PM

21	3	2/4/2024 4:42 PM
22	5	2/4/2024 3:36 PM
23	3	2/4/2024 3:36 PM
24	3	2/4/2024 3:21 PM
25	2	2/4/2024 3:08 PM
26	1	2/4/2024 3:06 PM
27	2	2/4/2024 2:30 PM
28	3	2/4/2024 2:23 PM
29	3	2/4/2024 12:38 PM
30	4	2/4/2024 12:10 PM
31	2	2/4/2024 12:09 PM
32	3	2/4/2024 11:35 AM
33	1	2/4/2024 11:06 AM
34	1	2/4/2024 10:34 AM
35	4	2/4/2024 9:52 AM
36	2	2/4/2024 9:48 AM
37	3	2/4/2024 9:47 AM
38	2	2/4/2024 9:41 AM
39	3	2/4/2024 9:36 AM
40	3	2/4/2024 9:27 AM
41	2	2/4/2024 9:27 AM
42	1	2/3/2024 2:44 PM
43	3	2/2/2024 6:36 AM
44	3	1/29/2024 4:29 PM
45	1	1/20/2024 9:09 PM
46	1	1/18/2024 8:12 PM
47	1	1/17/2024 8:59 AM
48	2	1/17/2024 8:24 AM
49	5	1/11/2024 9:48 PM
50	5	1/8/2024 8:20 AM
51	1	1/7/2024 7:46 PM
52	1	1/7/2024 9:44 AM
53	1	12/30/2023 8:51 PM
54	1	12/18/2023 11:32 AM
55	1	12/2/2023 2:46 PM
56	1	12/1/2023 9:08 PM
57	2	11/25/2023 10:12 AM
58	3	11/20/2023 7:28 PM

59	3	11/1/2023 10:03 AM
60	3	10/31/2023 2:18 PM
61	3	10/30/2023 5:21 PM
62	1	10/29/2023 3:47 PM
63	2	10/28/2023 4:56 PM
64	2	10/28/2023 1:13 PM
65	5	10/28/2023 8:18 AM
66	1	10/27/2023 6:53 PM
67	3	10/27/2023 5:40 PM
		10/26/2023 9:46 PM
68	3	
69	3	10/26/2023 8:58 PM
70	1	10/26/2023 5:53 PM
71	2	10/26/2023 4:03 PM
72	1	10/13/2023 10:47 PM
73	5	10/9/2023 7:39 PM
74	2	10/9/2023 3:48 PM
75	2	10/5/2023 6:07 PM
76	1	9/28/2023 6:18 PM
77	1	9/28/2023 12:56 PM
78	2	9/28/2023 11:11 AM
79	2	9/28/2023 9:46 AM
80	3	9/28/2023 9:22 AM
81	4	9/27/2023 9:31 PM
82	3	9/27/2023 7:22 PM
83	5	9/27/2023 5:20 PM
84	3	9/27/2023 4:38 PM
85	2	9/27/2023 4:35 PM
86	3	9/27/2023 4:20 PM
87	4	9/27/2023 3:39 PM
88	2	9/27/2023 3:22 PM
89	3	9/27/2023 3:03 PM
90	1	9/27/2023 2:58 PM
91	3	9/27/2023 2:55 PM
92	1	9/24/2023 8:47 PM
93	2	9/23/2023 8:08 AM
94	5	9/22/2023 9:42 AM
95	2	9/20/2023 1:32 PM
96	3	9/20/2023 11:03 AM

97	3	9/19/2023 10:20 AM
98	1	9/19/2023 8:01 AM
99	1	9/18/2023 2:42 PM
100	2	9/18/2023 12:07 PM
101	3	9/16/2023 5:56 PM
102	3 3	9/16/2023 12:42 PM
103	1	9/15/2023 8:04 PM
104	4	9/15/2023 4:24 PM
105	2	9/15/2023 9:26 AM
106	2	9/12/2023 4:32 PM
107	5	9/12/2023 8:51 AM
108	1	9/10/2023 3:30 PM
109	3	9/9/2023 8:36 PM
110	1	9/8/2023 10:46 PM
111	1	9/8/2023 1:20 PM
112	1	9/8/2023 8:55 AM
113	2	9/8/2023 8:26 AM
114	2	9/8/2023 8:00 AM
115	3	9/8/2023 7:50 AM
116	3	9/8/2023 7:42 AM
117	3	9/8/2023 7:01 AM
118	3	9/8/2023 6:36 AM
119	2	9/8/2023 5:11 AM
120	5	9/7/2023 1:21 PM
121	1	8/29/2023 8:13 AM
122	3	8/28/2023 2:21 PM
123	1	8/28/2023 1:36 PM
124	2	8/23/2023 12:33 PM
125	3	8/16/2023 6:21 PM
126	1	8/16/2023 2:56 PM
127	1	8/14/2023 8:31 AM
128	3	8/8/2023 7:19 PM
129	3	8/7/2023 12:52 PM
130	2	8/6/2023 10:49 AM
131	5	8/5/2023 11:38 AM
132	2	8/3/2023 2:03 PM
133	2	7/31/2023 6:58 PM
134	2	7/31/2023 4:01 PM

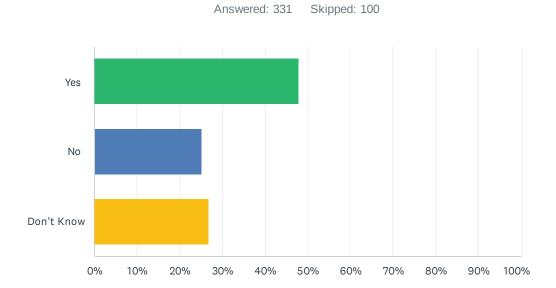
135	1	7/29/2023 10:03 AM
	1	
136	2	7/28/2023 12:03 AM
137	1	7/27/2023 1:13 PM
138	1	7/27/2023 1:05 PM
139	2	7/27/2023 1:05 PM
140	1	7/27/2023 11:51 AM
141	2	7/26/2023 12:58 PM
142	2	7/21/2023 3:14 PM
143	1	7/20/2023 7:24 PM
144	2	7/20/2023 7:19 PM
145	5	7/19/2023 7:29 AM
146	4	7/18/2023 7:25 AM
147	1	7/17/2023 1:18 PM
148	1	7/16/2023 8:06 PM
149	1	7/16/2023 7:39 PM
150	1	7/15/2023 7:47 AM
151	2	7/14/2023 9:07 PM
152	1	7/14/2023 7:31 PM
153	1	7/14/2023 11:55 AM
154	1	7/14/2023 10:48 AM
155	1	7/13/2023 8:15 PM
156	4	7/13/2023 1:40 PM
157	1	7/13/2023 1:27 PM
158	1	7/13/2023 9:30 AM
159	1	7/12/2023 8:54 PM
160	1	7/12/2023 7:13 PM
161	1	7/12/2023 2:21 PM
162	1	7/12/2023 2:19 PM
163	3	7/12/2023 1:44 PM
164	3	7/12/2023 10:41 AM
165	2	7/12/2023 9:55 AM
166	1	7/12/2023 8:39 AM
167	3	7/12/2023 8:35 AM
168	2	7/12/2023 8:11 AM
169	2	7/12/2023 8:00 AM
170	3	7/11/2023 9:57 PM
171	5	7/11/2023 9:36 PM
	1	7/11/2023 8:06 PM

173	3	7/11/2023 6:01 PM
174	1	7/11/2023 5:52 PM
175	3	7/11/2023 5:49 PM
176	4	7/11/2023 4:46 PM
177	1	7/11/2023 4:33 PM
178	3	7/11/2023 4:30 PM
179	3	7/11/2023 4:28 PM
180	4	7/11/2023 4:13 PM
181	3	7/11/2023 4:10 PM
182	3	7/11/2023 3:21 PM
183	3	7/11/2023 2:38 PM
184	1	7/11/2023 2:16 PM
185	4	7/11/2023 1:49 PM
186	2	7/11/2023 1:01 PM
187	3	7/11/2023 12:57 PM
188	1	7/11/2023 12:40 PM
189	4	7/11/2023 12:27 PM
190	1	7/11/2023 12:12 PM
191	5	7/11/2023 12:05 PM
192	3	7/11/2023 12:03 PM
193	2	7/11/2023 11:48 AM
194	3	7/11/2023 11:45 AM
195	3	7/11/2023 11:41 AM
196	1	7/11/2023 10:53 AM
197	1	7/11/2023 10:53 AM
198	2	7/11/2023 10:44 AM
199	2	7/11/2023 10:28 AM
200	3	7/11/2023 10:05 AM
201	1	7/11/2023 9:53 AM
202	4	7/11/2023 9:40 AM
203	2	7/11/2023 9:33 AM
204	3	7/11/2023 9:22 AM
205	4	7/11/2023 9:21 AM
206	1	7/11/2023 9:14 AM
207	5	7/11/2023 9:07 AM
208	4	7/11/2023 8:54 AM
209	1	7/11/2023 8:50 AM
210	1	7/11/2023 8:47 AM

211	3	7/11/2023 8:44 AM
212	4	7/11/2023 8:42 AM
213	1	7/11/2023 8:42 AM
214	2	7/11/2023 8:41 AM
215	3	7/11/2023 8:40 AM
216	1	7/11/2023 8:39 AM
217	3	7/11/2023 8:32 AM
218	2	7/11/2023 8:30 AM
219	1	7/11/2023 8:30 AM
220	3	7/11/2023 8:30 AM
221	2	7/11/2023 8:29 AM
222	4	7/11/2023 8:26 AM
223	2	7/11/2023 8:24 AM
224	3	7/11/2023 8:23 AM
225	3	7/11/2023 8:22 AM
226	2	7/11/2023 8:22 AM
227	2	7/7/2023 3:10 PM
228	2	7/5/2023 8:42 PM
229	1	7/5/2023 7:51 PM
230	3	7/2/2023 9:59 PM
231	5	6/30/2023 8:52 AM
232	2	6/30/2023 7:13 AM
233	1	6/29/2023 8:04 PM
234	1	6/29/2023 4:59 PM
235	3	6/29/2023 3:10 PM
236	1	6/29/2023 1:48 PM
237	3	6/29/2023 12:54 PM
238	2	6/29/2023 12:43 PM
239	3	6/29/2023 12:37 PM
240	5	6/29/2023 12:34 PM
241	3	6/28/2023 1:39 PM
242	1	6/27/2023 11:55 PM
243	1	6/27/2023 11:01 PM
244	1	6/27/2023 10:21 PM
245	4	6/27/2023 1:52 PM
246	5	6/27/2023 5:58 AM
247	2	6/26/2023 9:31 PM
248	1	6/26/2023 9:24 PM

249	3	6/26/2023 8:54 PM
250	4	6/26/2023 7:56 PM
251	3	6/26/2023 6:50 PM
252	1	6/26/2023 5:20 PM
253	2	6/26/2023 4:55 PM
254	1	6/26/2023 4:15 PM
255	2	6/26/2023 4:06 PM
256	1	6/26/2023 1:38 PM

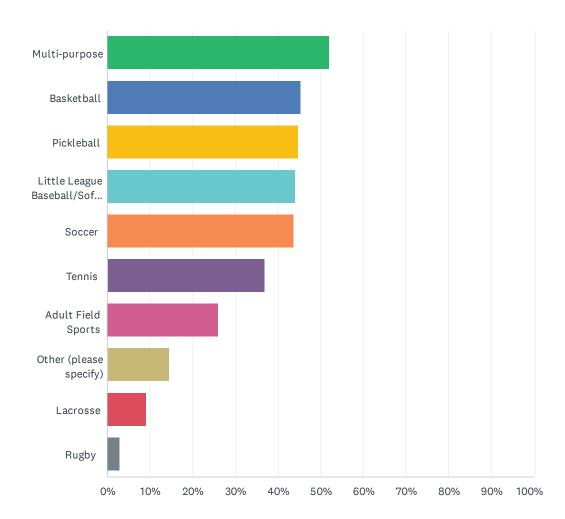
# Q36 Do you think East Fallowfield Township needs more sports fields or courts (soccer, baseball, football, tennis, pickleball, basketball, etc.)?



ANSWER CHOICES	RESPONSES	
Yes	48.04%	159
No	25.08%	83
Don't Know	26.89%	89
TOTAL		331

# Q37 If you answered yes on the previous question, which sports do you feel are in need of fields or courts? (Please check all that apply)





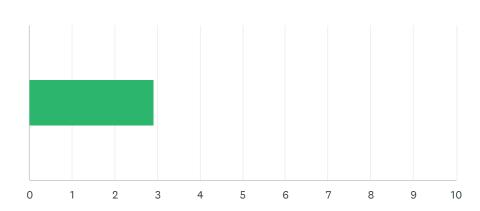
ANSWER CHOICES	RESPONSES	
Multi-purpose	52.12%	86
Basketball	45.45%	75
Pickleball	44.85%	74
Little League Baseball/Softball	44.24%	73
Soccer	43.64%	72
Tennis	36.97%	61
Adult Field Sports	26.06%	43
Other (please specify)	14.55%	24
Lacrosse	9.09%	15
Rugby	3.03%	5
Total Respondents: 165		

#	OTHER (PLEASE SPECIFY)	DATE
1	pool	2/7/2024 6:59 AM
2	Need a township golf course for income	2/5/2024 8:11 AM
3	Grass please for any fields! It's healthier!	2/4/2024 8:11 PM
4	football	1/20/2024 9:09 PM
5	Hockey	1/17/2024 8:59 AM
6	Ice skating/hockey	1/17/2024 8:24 AM
7	Disc golf	12/2/2023 2:46 PM
8	swimming	10/27/2023 6:53 PM
9	mountain bike and hiking trails	10/26/2023 8:58 PM
10	Football	9/27/2023 7:15 PM
11	Literally anything. I have to travel to outside townships for my kids to play sports.	9/18/2023 1:19 PM
12	None	9/12/2023 8:51 AM
13	swimming pool, a huge community pool with toddler pool	9/8/2023 8:26 AM
14	Use the fields at south brandywine middle school for baseball & soccer!!	7/29/2023 10:03 AM
15	no need here	7/19/2023 7:29 AM
16	I	7/18/2023 7:25 AM
17	Biking	7/11/2023 9:57 PM
18	Off road and dirt bike track	7/11/2023 4:13 PM
19	Baseball/softball	7/11/2023 12:12 PM
20	All the above	7/11/2023 10:53 AM
21	The east side of the township, essentially, has no township provided recreational space.	7/11/2023 8:42 AM
22	Pool	7/11/2023 8:36 AM
23	Volleyball	7/11/2023 8:30 AM

24 Dog park 7/11/2023 8:22 AM

### Q38 Zero Depth Water Play / Splash Pad





ANSWER	CHOICES	AVERAGE NUMBER	TOTAL NUMBER	RESPONSES
		3	879	301
Total Resp	oondents: 301			
,,				DATE
#				DATE
1	3			2/19/2024 7:26 AM
2	1			2/17/2024 12:48 PM
3	3			2/16/2024 8:34 PM
4	3			2/15/2024 7:56 PM
5	3			2/15/2024 2:54 PM
6	4			2/15/2024 2:15 AM
7	3			2/15/2024 12:24 AM
8	2			2/14/2024 2:49 PM
9	3			2/14/2024 2:42 PM
10	3			2/14/2024 2:02 PM
11	4			2/14/2024 12:44 PM
12	2			2/12/2024 8:45 PM
13	5			2/7/2024 2:43 PM
14	5			2/7/2024 7:02 AM
15	3			2/6/2024 11:49 AM
16	3			2/5/2024 7:03 PM
17	1			2/5/2024 4:17 PM
18	3			2/5/2024 8:19 AM
19	1			2/5/2024 8:16 AM
20	2			2/5/2024 6:09 AM

21	4	2/4/2024 9:30 PM
22	3	2/4/2024 8:18 PM
23	4	2/4/2024 8:17 PM
24	5	2/4/2024 4:51 PM
25	3	2/4/2024 4:46 PM
26	3	2/4/2024 3:38 PM
27	3	2/4/2024 3:24 PM
28	5	2/4/2024 3:09 PM
29	1	2/4/2024 3:07 PM
30	5	2/4/2024 2:33 PM
31	3	2/4/2024 2:24 PM
32	3	2/4/2024 1:54 PM
33	4	2/4/2024 1:05 PM
34	3	2/4/2024 12:43 PM
35	3	2/4/2024 12:13 PM
36	3	2/4/2024 12:12 PM
37	2	2/4/2024 11:38 AM
38	1	2/4/2024 11:09 AM
39	4	2/4/2024 10:59 AM
40	3	2/4/2024 10:36 AM
41	5	2/4/2024 10:35 AM
42	3	2/4/2024 10:20 AM
43	1	2/4/2024 10:05 AM
44	3	2/4/2024 9:59 AM
45	3	2/4/2024 9:57 AM
46	3	2/4/2024 9:56 AM
47	1	2/4/2024 9:50 AM
48	3	2/4/2024 9:43 AM
49	3	2/4/2024 9:39 AM
50	3	2/4/2024 9:39 AM
51	5	2/4/2024 9:32 AM
52	1	2/4/2024 9:30 AM
53	1	2/4/2024 9:25 AM
54	3	2/3/2024 2:47 PM
55	3	1/29/2024 4:29 PM
56	5	1/20/2024 9:14 PM
57	3	1/18/2024 8:15 PM
58	1	1/17/2024 9:01 AM

59	3	1/17/2024 8:27 AM
60	5	1/11/2024 9:52 PM
61	1	1/8/2024 8:22 AM
62	3	1/7/2024 7:49 PM
63	3	1/7/2024 9:44 AM
64	3	1/5/2024 4:48 PM
65	3	1/4/2024 10:46 PM
66	3	12/30/2023 8:52 PM
67	5	12/29/2023 2:31 PM
68	1	12/18/2023 11:34 AM
69	1	12/14/2023 7:13 PM
70	3	12/2/2023 2:49 PM
71	2	12/1/2023 9:11 PM
72	1	11/27/2023 12:20 PM
73	3	11/25/2023 10:14 AM
74	5	11/20/2023 7:29 PM
75	3	11/13/2023 8:17 PM
76	2	11/1/2023 10:06 AM
77	3	10/31/2023 5:24 PM
78	3	10/31/2023 2:23 PM
79	4	10/30/2023 5:23 PM
80	3	10/29/2023 3:49 PM
81	1	10/28/2023 4:58 PM
82	2	10/28/2023 1:17 PM
83	3	10/28/2023 8:19 AM
84	3	10/27/2023 6:58 PM
85	3	10/27/2023 5:42 PM
86	5	10/26/2023 9:49 PM
87	1	10/26/2023 9:02 PM
88	5	10/26/2023 5:56 PM
89	4	10/26/2023 4:05 PM
90	3	10/13/2023 10:50 PM
91	1	10/9/2023 7:40 PM
92	1	10/5/2023 6:08 PM
93	1	9/29/2023 2:03 PM
94	1	9/29/2023 11:37 AM
95	1	9/28/2023 3:50 PM
96	3	9/28/2023 12:57 PM

97	3	9/28/2023 11:13 AM
98	3	9/28/2023 9:49 AM
99	1	9/28/2023 9:24 AM
100	2	9/28/2023 7:25 AM
	4	9/27/2023 9:48 PM
101		
102	3	9/27/2023 9:33 PM
103	2	9/27/2023 7:45 PM
104	1	9/27/2023 7:25 PM
105	1	9/27/2023 6:18 PM
106	1	9/27/2023 5:22 PM
107	1	9/27/2023 5:17 PM
108	3	9/27/2023 4:40 PM
109	1	9/27/2023 4:37 PM
110	2	9/27/2023 3:42 PM
111	3	9/27/2023 3:24 PM
112	3	9/27/2023 3:04 PM
113	2	9/27/2023 2:58 PM
114	3	9/27/2023 2:41 PM
115	1	9/25/2023 11:22 AM
116	3	9/24/2023 8:50 PM
117	2	9/23/2023 8:09 AM
118	3	9/22/2023 9:56 AM
119	4	9/20/2023 1:36 PM
120	4	9/20/2023 11:10 AM
121	3	9/19/2023 10:25 AM
122	3	9/19/2023 8:03 AM
123	2	9/18/2023 5:30 PM
124	3	9/18/2023 2:44 PM
125	3	9/18/2023 1:20 PM
126	3	9/16/2023 5:58 PM
127	1	9/16/2023 12:45 PM
128	3	9/16/2023 8:08 AM
129	5	9/15/2023 10:20 PM
130	1	9/15/2023 8:06 PM
131	2	9/15/2023 4:26 PM
132	3	9/15/2023 9:29 AM
133	5	9/12/2023 9:39 AM
100	1	9/12/2023 8:58 AM

135	5	9/10/2023 3:34 PM
136	3	9/9/2023 8:38 PM
137	3	9/8/2023 10:53 PM
138	3	9/8/2023 1:24 PM
139	3	9/8/2023 8:57 AM
140	5	9/8/2023 8:29 AM
141	5	9/8/2023 8:17 AM
142	4	9/8/2023 8:02 AM
143	2	9/8/2023 7:52 AM
144	4	9/8/2023 7:44 AM
145	1	9/8/2023 7:02 AM
146	1	9/8/2023 6:40 AM
147	5	9/8/2023 5:14 AM
148	1	9/7/2023 1:23 PM
149	4	8/29/2023 10:13 PM
150	1	8/29/2023 8:17 AM
151	4	8/28/2023 2:24 PM
152	1	8/28/2023 1:41 PM
153	5	8/23/2023 12:34 PM
154	5	8/23/2023 5:45 AM
155	2	8/19/2023 12:27 PM
156	1	8/16/2023 6:27 PM
157	5	8/16/2023 2:59 PM
158	1	8/14/2023 8:33 AM
159	5	8/8/2023 7:24 PM
160	5	8/7/2023 11:23 PM
161	3	8/7/2023 12:55 PM
162	1	8/5/2023 11:43 AM
163	3	8/3/2023 2:05 PM
164	5	7/31/2023 7:02 PM
165	5	7/31/2023 4:09 PM
166	1	7/29/2023 10:09 AM
167	3	7/28/2023 12:05 AM
168	3	7/27/2023 1:16 PM
169	5	7/27/2023 1:15 PM
170	5	7/27/2023 1:10 PM
171	3	7/27/2023 1:09 PM
172	5	7/27/2023 11:57 AM

173	1	7/21/2023 3:17 PM
174	3	7/20/2023 7:27 PM
175	2	7/20/2023 7:21 PM
176	1	7/19/2023 7:31 AM
177	3	7/18/2023 7:27 AM
178	4	7/17/2023 1:20 PM
179	3	7/16/2023 8:09 PM
180		7/16/2023 7:41 PM
181	3	7/15/2023 7:49 AM
182	1	7/14/2023 9:09 PM
183	3	7/14/2023 7:35 PM
184	1	7/14/2023 12:01 PM
185	5	7/14/2023 10:52 AM
186	3	7/14/2023 7:59 AM
187	1	7/13/2023 8:17 PM
188	5	7/13/2023 1:41 PM
189	1	7/13/2023 1:28 PM
190	3	7/13/2023 9:32 AM
191	5	7/12/2023 8:57 PM
192	3	7/12/2023 7:16 PM
193	5	7/12/2023 2:22 PM
194	4	7/12/2023 2:21 PM
195	3	7/12/2023 1:47 PM
196	5	7/12/2023 12:49 PM
197	2	7/12/2023 10:43 AM
198	3	7/12/2023 9:59 AM
199	1	7/12/2023 9:31 AM
200	2	7/12/2023 9:00 AM
201	3	7/12/2023 8:41 AM
202	1	7/12/2023 8:39 AM
203	3	7/12/2023 8:15 AM
204	5	7/12/2023 8:01 AM
205	3	7/11/2023 9:59 PM
206	1	7/11/2023 9:38 PM
207	3	7/11/2023 8:09 PM
208	3	7/11/2023 7:46 PM
209	3	7/11/2023 6:03 PM
210	5	7/11/2023 5:54 PM

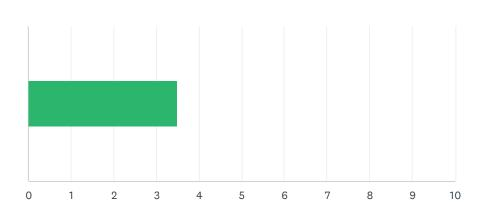
211	5	7/11/2023 5:54 PM
212	3	7/11/2023 5:16 PM
213	2	7/11/2023 4:43 PM
214	2	7/11/2023 4:40 PM
215	3	7/11/2023 4:32 PM
216	1	7/11/2023 4:23 PM
217	5	7/11/2023 4:14 PM
218	5	7/11/2023 3:23 PM
219	3	7/11/2023 2:54 PM
220	5	7/11/2023 2:42 PM
221	2	7/11/2023 2:18 PM
222	3	7/11/2023 1:58 PM
223	3	7/11/2023 1:51 PM
224	1	7/11/2023 1:40 PM
225	3	7/11/2023 1:02 PM
226	5	7/11/2023 1:01 PM
227	4	7/11/2023 12:41 PM
228	3	7/11/2023 12:17 PM
229	4	7/11/2023 12:07 PM
230	1	7/11/2023 11:45 AM
231	1	7/11/2023 11:44 AM
232	1	7/11/2023 11:11 AM
233	5	7/11/2023 11:00 AM
234	1	7/11/2023 10:57 AM
235	2	7/11/2023 10:47 AM
236	3	7/11/2023 10:31 AM
237	5	7/11/2023 10:16 AM
238	3	7/11/2023 10:07 AM
239	3	7/11/2023 9:55 AM
240	2	7/11/2023 9:43 AM
241	3	7/11/2023 9:42 AM
242	4	7/11/2023 9:42 AM
243	1	7/11/2023 9:30 AM
244	3	7/11/2023 9:24 AM
245	3	7/11/2023 9:17 AM
246	1	7/11/2023 9:10 AM
247	1	7/11/2023 8:57 AM
248	1	7/11/2023 8:53 AM

249	4	7/11/2022 0:52 444
	4	7/11/2023 8:52 AM
250	1	7/11/2023 8:50 AM
251	4	7/11/2023 8:46 AM
252	3	7/11/2023 8:45 AM
253	3	7/11/2023 8:44 AM
254	2	7/11/2023 8:44 AM
255	5	7/11/2023 8:44 AM
256	5	7/11/2023 8:42 AM
257	4	7/11/2023 8:39 AM
258	4	7/11/2023 8:38 AM
259	5	7/11/2023 8:36 AM
260	1	7/11/2023 8:33 AM
261	2	7/11/2023 8:32 AM
262	4	7/11/2023 8:32 AM
263	2	7/11/2023 8:31 AM
264	5	7/11/2023 8:31 AM
265	5	7/11/2023 8:30 AM
266	4	7/11/2023 8:26 AM
267	3	7/11/2023 8:24 AM
268	4	7/11/2023 8:24 AM
269	2	7/11/2023 8:23 AM
270	4	7/7/2023 3:16 PM
271	1	7/5/2023 8:44 PM
272	3	7/5/2023 7:55 PM
273	4	7/2/2023 10:02 PM
274	5	6/30/2023 8:56 AM
275	3	6/30/2023 7:20 AM
276	5	6/29/2023 8:08 PM
277	5	6/29/2023 5:01 PM
278	3	6/29/2023 3:14 PM
279	3	6/29/2023 1:52 PM
280	3	6/29/2023 12:57 PM
281	3	6/29/2023 12:47 PM
282	1	6/29/2023 12:39 PM
283	5	6/29/2023 12:36 PM
284	3	6/28/2023 1:40 PM
285	2	6/28/2023 12:00 AM
286	3	6/27/2023 11:03 PM

287	1	6/27/2023 10:24 PM
288	5	6/27/2023 6:59 PM
289	4	6/27/2023 1:54 PM
290	1	6/27/2023 5:59 AM
291	5	6/27/2023 5:13 AM
292	5	6/26/2023 9:34 PM
293	4	6/26/2023 9:26 PM
294	1	6/26/2023 8:56 PM
295	4	6/26/2023 8:00 PM
296	1	6/26/2023 6:52 PM
297	3	6/26/2023 5:22 PM
298	3	6/26/2023 4:58 PM
299	3	6/26/2023 4:17 PM
300	4	6/26/2023 4:07 PM
301	1	6/26/2023 1:39 PM

### Q39 Inclusive-Play/ ADA-Accessible Playground





ANSWE	R CHOICES	AVERAGE NUMBER	TOTAL NUMBER		RESPONSES
			3	1,060	30
Total Re	spondents: 303				
#	_				DATE
1	5				2/19/2024 7:26 AM
2	3				2/17/2024 12:48 PM
3	5				2/16/2024 8:34 PM
4	2				2/15/2024 8:01 PM
5	4				2/15/2024 7:56 PM
6	3				2/15/2024 4:54 PM
7	4				2/15/2024 2:54 PM
8	3				2/15/2024 2:15 AM
9	5				2/15/2024 12:24 AM
10	3				2/14/2024 2:49 PM
11	4				2/14/2024 2:42 PM
12	3				2/14/2024 2:02 PM
13	4				2/14/2024 12:44 PM
14	4				2/12/2024 8:45 PM
15	4				2/7/2024 2:43 PM
16	3				2/7/2024 7:02 AM
17	2				2/6/2024 11:49 AM
18	3				2/5/2024 7:03 PM
19	3				2/5/2024 4:17 PM
20	5				2/5/2024 8:19 AM

21	1	2/5/2024 8:16 AM
22	2	2/5/2024 6:09 AM
23	3	2/4/2024 9:30 PM
24	4	2/4/2024 8:18 PM
25	4	2/4/2024 8:17 PM
26	3	2/4/2024 4:51 PM
27	5	2/4/2024 4:46 PM
28	5	2/4/2024 3:38 PM
29	3	2/4/2024 3:24 PM
30	1	2/4/2024 3:09 PM
31	1	2/4/2024 3:07 PM
32	5	2/4/2024 2:33 PM
33	3	2/4/2024 2:24 PM
34	3	2/4/2024 1:54 PM
35	4	2/4/2024 1:05 PM
36	2	2/4/2024 12:43 PM
37	3	2/4/2024 12:13 PM
38	5	2/4/2024 12:12 PM
39	2	2/4/2024 11:38 AM
40	5	2/4/2024 11:09 AM
41	3	2/4/2024 10:59 AM
42	3	2/4/2024 10:36 AM
43	5	2/4/2024 10:35 AM
44	3	2/4/2024 10:20 AM
45	4	2/4/2024 10:05 AM
46	3	2/4/2024 9:59 AM
47	4	2/4/2024 9:57 AM
48	3	2/4/2024 9:56 AM
49	2	2/4/2024 9:50 AM
50	4	2/4/2024 9:43 AM
51	3	2/4/2024 9:39 AM
52	3	2/4/2024 9:39 AM
53	5	2/4/2024 9:32 AM
54	3	2/4/2024 9:30 AM
55	1	2/4/2024 9:25 AM
56	5	2/3/2024 2:47 PM
57	3	1/29/2024 4:29 PM
58	3	1/20/2024 9:14 PM

59	3	1/18/2024 8:15 PM
60	1	1/17/2024 9:01 AM
61	3	1/17/2024 8:27 AM
62	5	1/11/2024 9:52 PM
63	1	1/8/2024 8:22 AM
64	3	1/7/2024 7:49 PM
65	3	1/7/2024 9:44 AM
66	3	1/5/2024 4:48 PM
67	3	12/30/2023 8:52 PM
		12/29/2023 2:31 PM
68	5	
69	1	12/18/2023 11:34 AM
70	3	12/14/2023 7:13 PM
71	3	12/2/2023 2:49 PM
72	5	12/1/2023 9:11 PM
73	1	11/27/2023 12:20 PM
74	3	11/25/2023 10:14 AM
75	5	11/20/2023 7:29 PM
76	3	11/13/2023 8:17 PM
77	3	11/1/2023 10:06 AM
78	5	10/31/2023 5:24 PM
79	3	10/31/2023 2:23 PM
80	5	10/30/2023 5:23 PM
81	5	10/29/2023 3:49 PM
82	4	10/28/2023 4:58 PM
83	4	10/28/2023 1:17 PM
84	3	10/28/2023 8:19 AM
85	3	10/27/2023 6:58 PM
86	3	10/27/2023 5:42 PM
87	5	10/26/2023 9:49 PM
88	4	10/26/2023 9:02 PM
89	3	10/26/2023 5:56 PM
90	4	10/26/2023 4:05 PM
91	3	10/13/2023 10:50 PM
92	1	10/9/2023 7:40 PM
93	3	10/5/2023 6:08 PM
94	3	9/29/2023 2:03 PM
95	3	9/29/2023 11:37 AM
96	3	9/28/2023 3:50 PM

97	3	9/28/2023 12:57 PM
98	3	9/28/2023 11:13 AM
99	5	9/28/2023 9:49 AM
100	3	9/28/2023 9:24 AM
101	4	9/28/2023 7:25 AM
102	3	9/27/2023 9:48 PM
103	3	9/27/2023 9:33 PM
104	4	9/27/2023 7:45 PM
105	3	9/27/2023 7:25 PM
106	3	9/27/2023 6:18 PM
107	5	9/27/2023 5:22 PM
108	5	9/27/2023 5:17 PM
109	4	9/27/2023 4:40 PM
110	3	9/27/2023 4:37 PM
111	3	9/27/2023 3:42 PM
112	4	9/27/2023 3:24 PM
113	3	9/27/2023 3:04 PM
114	5	9/27/2023 3:03 PM
115	2	9/27/2023 2:58 PM
116	5	9/27/2023 2:41 PM
117	5	9/25/2023 11:22 AM
118	3	9/24/2023 8:50 PM
119	3	9/23/2023 8:09 AM
120	4	9/22/2023 9:56 AM
121	4	9/20/2023 1:36 PM
122	5	9/20/2023 11:10 AM
123	3	9/19/2023 10:25 AM
124	4	9/19/2023 8:03 AM
125	4	9/18/2023 5:30 PM
126	3	9/18/2023 2:44 PM
127	3	9/18/2023 1:20 PM
128	5	9/16/2023 5:58 PM
129	4	9/16/2023 12:45 PM
130	4	9/16/2023 8:08 AM
131	5	9/15/2023 10:20 PM
132	1	9/15/2023 8:06 PM
133	4	9/15/2023 4:26 PM
134	3	9/15/2023 9:29 AM

135	5	9/12/2023 4:34 PM
136	3	9/12/2023 9:39 AM
137	3	9/12/2023 8:58 AM
138	5	9/10/2023 5:04 PM
139	5	9/10/2023 3:34 PM
140	3	9/9/2023 8:38 PM
141	2	9/8/2023 10:53 PM
142	5	9/8/2023 1:24 PM
143	3	9/8/2023 8:57 AM
144	3	9/8/2023 8:29 AM
145	4	9/8/2023 8:17 AM
146	4	9/8/2023 8:02 AM
147	3	9/8/2023 7:52 AM
148	4	9/8/2023 7:44 AM
149	1	9/8/2023 7:02 AM
150	5	9/8/2023 5:14 AM
151	1	9/7/2023 1:23 PM
152	3	8/29/2023 10:13 PM
153	1	8/29/2023 8:17 AM
154	4	8/28/2023 2:24 PM
155	3	8/28/2023 1:41 PM
156	4	8/23/2023 12:34 PM
157	5	8/23/2023 5:45 AM
158	4	8/19/2023 12:27 PM
		8/16/2023 12:27 PM 8/16/2023 6:27 PM
159	3	
160	5	8/16/2023 2:59 PM
161	5	8/14/2023 8:33 AM
162	5	8/8/2023 7:24 PM
163	4	8/7/2023 11:23 PM
164	3	8/7/2023 12:55 PM
165	1	8/5/2023 11:43 AM
166	3	8/3/2023 2:05 PM
167	3	7/31/2023 7:02 PM
168	5	7/31/2023 4:09 PM
169	3	7/29/2023 10:09 AM
170	5	7/28/2023 12:05 AM
171	3	7/27/2023 1:16 PM
172	4	7/27/2023 1:15 PM

173	5	7/27/2023 1:10 PM
174	3	7/27/2023 1:09 PM
175	3	7/27/2023 11:57 AM
176	3	7/26/2023 1:00 PM
177	3	7/21/2023 3:17 PM
178	3	7/20/2023 7:27 PM
179	4	7/20/2023 7:21 PM
180	1	7/19/2023 7:31 AM
181	3	7/18/2023 7:27 AM
182	5	7/17/2023 1:20 PM
183	5	7/16/2023 8:09 PM
184	3	7/16/2023 7:41 PM
185	4	7/15/2023 7:49 AM
186	4	7/14/2023 9:09 PM
187	3	7/14/2023 7:35 PM
188	3	7/14/2023 12:01 PM
189	5	7/14/2023 10:52 AM
190	3	7/14/2023 7:59 AM
191	1	7/13/2023 8:17 PM
192	5	7/13/2023 1:41 PM
193	4	7/13/2023 1:28 PM
194	5	7/13/2023 9:32 AM
195	5	7/12/2023 8:57 PM
196	5	7/12/2023 7:16 PM
197	3	7/12/2023 2:22 PM
198	5	7/12/2023 2:21 PM
199	5	7/12/2023 1:47 PM
200	3	7/12/2023 12:49 PM
201	4	7/12/2023 10:43 AM
202	3	7/12/2023 9:59 AM
203	4	7/12/2023 9:31 AM
204	2	7/12/2023 9:00 AM
205	3	7/12/2023 8:41 AM
206	1	7/12/2023 8:39 AM
207	3	7/12/2023 8:15 AM
208	3	7/12/2023 8:01 AM
209	3	7/11/2023 9:59 PM
210	3	7/11/2023 9:38 PM

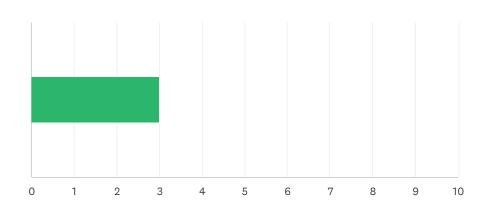
044	_	7/44/0000 7 40 704
211	5	7/11/2023 7:46 PM
212	3	7/11/2023 6:03 PM
213	4	7/11/2023 5:54 PM
214	5	7/11/2023 5:54 PM
215	3	7/11/2023 5:16 PM
216	5	7/11/2023 4:43 PM
217	5	7/11/2023 4:40 PM
218	5	7/11/2023 4:32 PM
219	1	7/11/2023 4:23 PM
220	3	7/11/2023 4:14 PM
221	3	7/11/2023 3:23 PM
222	5	7/11/2023 2:54 PM
223	5	7/11/2023 2:42 PM
224	4	7/11/2023 2:18 PM
225	3	7/11/2023 1:58 PM
226	3	7/11/2023 1:51 PM
227	3	7/11/2023 1:40 PM
228	2	7/11/2023 1:02 PM
229	4	7/11/2023 1:01 PM
230	5	7/11/2023 12:41 PM
231	5	7/11/2023 12:17 PM
232	5	7/11/2023 12:07 PM
233	1	7/11/2023 11:45 AM
234	2	7/11/2023 11:44 AM
235	3	7/11/2023 11:00 AM
236	5	7/11/2023 10:57 AM
237	3	7/11/2023 10:47 AM
238	3	7/11/2023 10:31 AM
239	3	7/11/2023 10:16 AM
240	3	7/11/2023 10:07 AM
241	3	7/11/2023 9:55 AM
242	4	7/11/2023 9:43 AM
243	5	7/11/2023 9:42 AM
244	4	7/11/2023 9:42 AM
245	1	7/11/2023 9:30 AM
246	3	7/11/2023 9:24 AM
247	5	7/11/2023 9:17 AM
248	1	7/11/2023 9:10 AM

249	1	7/11/2023 8:57 AM
250	2	7/11/2023 8:53 AM
251	3	7/11/2023 8:52 AM
252	5	7/11/2023 8:50 AM
253	3	7/11/2023 8:46 AM
254	5	7/11/2023 8:45 AM
255	3	7/11/2023 8:44 AM
256	4	7/11/2023 8:44 AM
257	5	7/11/2023 8:44 AM
258	3	7/11/2023 8:42 AM
259	4	7/11/2023 8:39 AM
260	4	7/11/2023 8:38 AM
261	3	7/11/2023 8:36 AM
262	3	7/11/2023 8:33 AM
263	5	7/11/2023 8:32 AM
264	2	7/11/2023 8:32 AM
265	4	7/11/2023 8:31 AM
266	4	7/11/2023 8:31 AM
267	5	7/11/2023 8:30 AM
268	4	7/11/2023 8:26 AM
269	3	7/11/2023 8:24 AM
270	3	7/11/2023 8:24 AM
271	4	7/11/2023 8:23 AM
272	5	7/7/2023 3:16 PM
273	3	7/5/2023 8:44 PM
274	4	7/5/2023 7:55 PM
275	4	7/2/2023 10:02 PM
276	5	6/30/2023 8:56 AM
277	3	6/30/2023 7:20 AM
278	5	6/29/2023 8:08 PM
279	5	6/29/2023 5:01 PM
280	4	6/29/2023 3:14 PM
281	3	6/29/2023 1:52 PM
282	5	6/29/2023 12:57 PM
283	3	6/29/2023 12:47 PM
284	2	6/29/2023 12:39 PM
285	5	6/29/2023 12:36 PM
286	3	6/28/2023 1:40 PM

287	3	6/28/2023 12:00 AM
288	3	6/27/2023 11:03 PM
289	3	6/27/2023 10:24 PM
290	4	6/27/2023 6:59 PM
291	4	6/27/2023 1:54 PM
292	1	6/27/2023 5:59 AM
293	2	6/27/2023 5:13 AM
294	3	6/26/2023 9:34 PM
295	5	6/26/2023 9:26 PM
296	2	6/26/2023 8:56 PM
297	2	6/26/2023 8:00 PM
298	4	6/26/2023 6:52 PM
299	5	6/26/2023 5:22 PM
300	4	6/26/2023 4:58 PM
301	4	6/26/2023 4:17 PM
302	4	6/26/2023 4:07 PM
303	3	6/26/2023 1:39 PM

## Q40 Pickleball Courts





ANSWE	RCHOICES	AVERAGE NUMBER		TOTAL NUMBER		RESPONSES
			3		904	300
Total Res	spondents: 300					
#						DATE
1	5					2/19/2024 7:26 AM
2	3					2/17/2024 12:48 PM
3	3					2/16/2024 8:34 PM
4	4					2/15/2024 8:01 PM
5	3					2/15/2024 7:56 PM
6	4					2/15/2024 4:54 PM
7	4					2/15/2024 2:54 PM
8	3					2/15/2024 2:15 AM
9	1					2/15/2024 12:24 AM
10	5					2/14/2024 2:49 PM
11	3					2/14/2024 2:42 PM
12	3					2/14/2024 2:02 PM
13	4					2/14/2024 12:44 PM
14	3					2/12/2024 8:45 PM
15	4					2/7/2024 2:43 PM
16	3					2/7/2024 7:02 AM
17	2					2/6/2024 11:49 AM
18	3					2/5/2024 7:03 PM
19	3					2/5/2024 4:17 PM
20	3					2/5/2024 8:19 AM

		_,
21	5	2/5/2024 8:16 AM
22	2	2/5/2024 6:09 AM
23	4	2/4/2024 9:30 PM
24	3	2/4/2024 8:18 PM
25	3	2/4/2024 8:17 PM
26	3	2/4/2024 4:51 PM
27	3	2/4/2024 4:46 PM
28	4	2/4/2024 3:38 PM
29	3	2/4/2024 3:24 PM
30	3	2/4/2024 3:09 PM
31	5	2/4/2024 3:07 PM
32	5	2/4/2024 2:33 PM
33	3	2/4/2024 2:24 PM
34	3	2/4/2024 1:54 PM
35	3	2/4/2024 1:05 PM
36	2	2/4/2024 12:43 PM
37	1	2/4/2024 12:13 PM
38	3	2/4/2024 12:12 PM
39	1	2/4/2024 11:38 AM
40	5	2/4/2024 11:09 AM
41	4	2/4/2024 10:59 AM
42	1	2/4/2024 10:36 AM
43	3	2/4/2024 10:20 AM
44	3	2/4/2024 10:05 AM
45	3	2/4/2024 9:59 AM
46	3	2/4/2024 9:57 AM
47	5	2/4/2024 9:56 AM
48	1	2/4/2024 9:50 AM
49	4	2/4/2024 9:43 AM
50	3	2/4/2024 9:39 AM
51	3	2/4/2024 9:39 AM
52	5	2/4/2024 9:32 AM
53	3	2/4/2024 9:30 AM
54	1	2/4/2024 9:25 AM
55	1	2/3/2024 2:47 PM
56	3	1/29/2024 4:29 PM
57	3	1/20/2024 9:14 PM
58	3	1/18/2024 8:15 PM

59	1	1/17/2024 9:01 AM
60	3	1/17/2024 8:27 AM
61	5	1/11/2024 9:52 PM
62	1	1/8/2024 8:22 AM
63	4	1/7/2024 7:49 PM
64	3	1/7/2024 9:44 AM
65	3	1/5/2024 4:48 PM
66	5	12/30/2023 8:52 PM
67	1	12/29/2023 2:31 PM
68	1	12/18/2023 11:34 AM
69	1	12/14/2023 7:13 PM
70	1	12/2/2023 2:49 PM
71	5	12/1/2023 9:11 PM
72	1	11/27/2023 12:20 PM
73	1	11/25/2023 10:14 AM
74	3	11/20/2023 7:29 PM
75	2	11/13/2023 8:17 PM
76	3	11/1/2023 10:06 AM
77	3	10/31/2023 5:24 PM
78	3	10/31/2023 2:23 PM
79	3	10/30/2023 5:23 PM
80	3	10/29/2023 3:49 PM
81	4	10/28/2023 4:58 PM
82	5	10/28/2023 1:17 PM
83	1	10/28/2023 8:19 AM
84	1	10/27/2023 6:58 PM
85	4	10/27/2023 5:42 PM
86	4	10/26/2023 9:49 PM
87	1	10/26/2023 9:02 PM
88	1	10/26/2023 5:56 PM
89	5	10/26/2023 4:05 PM
90	3	10/13/2023 10:50 PM
91	1	10/9/2023 7:40 PM
92	4	10/5/2023 6:08 PM
93	5	9/29/2023 2:03 PM
94	4	9/29/2023 11:37 AM
95	1	9/28/2023 3:50 PM
96	5	9/28/2023 12:57 PM

97	4	9/28/2023 11:13 AM
98	4	9/28/2023 9:49 AM
99	1	9/28/2023 9:24 AM
100	3	9/28/2023 7:25 AM
101	5	9/27/2023 9:48 PM
102	3	9/27/2023 9:33 PM
103	3	9/27/2023 7:45 PM
104	5	9/27/2023 7:25 PM
105	3	9/27/2023 6:18 PM
106	3	9/27/2023 5:22 PM
107	5	9/27/2023 5:17 PM
108	3	9/27/2023 4:40 PM
109	3	9/27/2023 4:37 PM
110	3	9/27/2023 3:42 PM
111	4	9/27/2023 3:24 PM
112	3	9/27/2023 3:04 PM
113	4	9/27/2023 3:03 PM
114	4	9/27/2023 2:59 PM
115	1	9/27/2023 2:58 PM
116	1	9/27/2023 2:41 PM
117	1	9/25/2023 11:22 AM
118	3	9/24/2023 8:50 PM
119	4	9/23/2023 8:09 AM
120	3	9/22/2023 9:56 AM
121	3	9/20/2023 1:36 PM
122	4	9/20/2023 11:10 AM
123	1	9/19/2023 8:03 AM
124	3	9/18/2023 5:30 PM
125	1	9/18/2023 2:44 PM
126	3	9/18/2023 1:20 PM
127	4	9/16/2023 5:58 PM
128	5	9/16/2023 12:45 PM
129	3	9/16/2023 8:08 AM
130	3	9/15/2023 10:20 PM
131	3	9/15/2023 8:06 PM
132	2	9/15/2023 4:26 PM
133	5	9/15/2023 9:29 AM
100	1	9/12/2023 4:34 PM

135	3	9/12/2023 9:39 AM
136	1	9/12/2023 8:58 AM
137	3	9/10/2023 3:34 PM
138	3	9/9/2023 8:38 PM
139	1	9/8/2023 10:53 PM
140	3	9/8/2023 1:24 PM
141	3	9/8/2023 8:57 AM
142	3	9/8/2023 8:29 AM
143	4	9/8/2023 8:17 AM
144	4	9/8/2023 8:02 AM
145	3	9/8/2023 7:52 AM
146	3	9/8/2023 7:44 AM
147	4	9/8/2023 7:02 AM
148	3	9/8/2023 5:14 AM
149	1	9/7/2023 1:23 PM
150	5	8/29/2023 10:13 PM
151	1	8/29/2023 8:17 AM
152	5	8/28/2023 2:24 PM
153	1	8/28/2023 1:41 PM
154	3	8/23/2023 12:34 PM
155	5	8/23/2023 5:45 AM
156	3	8/19/2023 12:27 PM
157	3	8/16/2023 6:27 PM
158	5	8/16/2023 2:59 PM
159	1	8/14/2023 8:33 AM
160	4	8/8/2023 7:24 PM
161	3	8/7/2023 11:23 PM
162	4	8/7/2023 12:55 PM
163	1	8/5/2023 11:43 AM
164	3	7/31/2023 7:02 PM
165	3	7/31/2023 4:09 PM
166	1	7/29/2023 10:09 AM
167	3	7/28/2023 12:05 AM
168	3	7/27/2023 1:16 PM
169	5	7/27/2023 1:15 PM
170	3	7/27/2023 1:10 PM
171	3	7/27/2023 1:09 PM
172	1	7/27/2023 11:57 AM

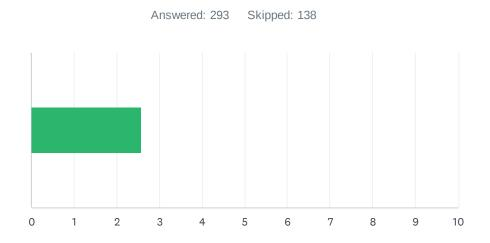
173	2	7/26/2023 1:00 PM
174	3	7/21/2023 3:17 PM
175	3	7/20/2023 7:27 PM
176	2	7/20/2023 7:21 PM
177	1	7/19/2023 7:31 AM
178	5	7/17/2023 1:20 PM
179	5	7/16/2023 8:09 PM
180	4	7/16/2023 7:41 PM
181	4	7/15/2023 7:49 AM
182	2	7/14/2023 9:09 PM
183	3	7/14/2023 7:35 PM
184	1	7/14/2023 12:01 PM
185	3	7/14/2023 10:52 AM
186	3	7/14/2023 7:59 AM
187	1	7/13/2023 8:17 PM
188	3	7/13/2023 1:41 PM
189	3	7/13/2023 1:28 PM
190	5	7/13/2023 9:32 AM
191	1	7/12/2023 8:57 PM
192	5	7/12/2023 7:16 PM
193	1	7/12/2023 2:22 PM
194	3	7/12/2023 2:21 PM
195	5	7/12/2023 1:47 PM
196	1	7/12/2023 12:49 PM
197	4	7/12/2023 10:43 AM
198	3	7/12/2023 9:59 AM
199	1	7/12/2023 9:31 AM
200	1	7/12/2023 8:41 AM
201	1	7/12/2023 8:39 AM
202	4	7/12/2023 8:15 AM
203	3	7/12/2023 8:01 AM
204	3	7/11/2023 9:59 PM
205	3	7/11/2023 9:38 PM
206	4	7/11/2023 8:09 PM
207	4	7/11/2023 7:46 PM
208	5	7/11/2023 6:03 PM
209	5	7/11/2023 5:54 PM
210	3	7/11/2023 5:54 PM

211	3	7/11/2023 5:16 PM
212	2	7/11/2023 4:43 PM
213	5	7/11/2023 4:40 PM
214	5	7/11/2023 4:32 PM
215	1	7/11/2023 4:23 PM
216	3	7/11/2023 3:23 PM
217	3	7/11/2023 2:54 PM
218	3	7/11/2023 2:42 PM
219	3	7/11/2023 2:18 PM
220	3	7/11/2023 1:58 PM
221	4	7/11/2023 1:51 PM
222	5	7/11/2023 1:40 PM
223	2	7/11/2023 1:02 PM
224	1	7/11/2023 1:01 PM
225	3	7/11/2023 12:41 PM
226	3	7/11/2023 12:17 PM
227	3	7/11/2023 12:07 PM
228	1	7/11/2023 11:45 AM
229	5	7/11/2023 11:44 AM
230	2	7/11/2023 11:11 AM
231	4	7/11/2023 11:00 AM
232	3	7/11/2023 10:57 AM
233	4	7/11/2023 10:47 AM
234	4	7/11/2023 10:31 AM
235	5	7/11/2023 10:16 AM
236	3	7/11/2023 10:07 AM
237	3	7/11/2023 9:55 AM
238	2	7/11/2023 9:43 AM
239	3	7/11/2023 9:42 AM
240	3	7/11/2023 9:42 AM
241	3	7/11/2023 9:30 AM
242	1	7/11/2023 9:24 AM
243	3	7/11/2023 9:17 AM
244	1	7/11/2023 9:10 AM
245	5	7/11/2023 8:59 AM
246	1	7/11/2023 8:57 AM
247	1	7/11/2023 8:53 AM
248	3	7/11/2023 8:52 AM

249	1	7/11/2023 8:50 AM
250	3	7/11/2023 8:46 AM
251	1	7/11/2023 8:45 AM
252	3	7/11/2023 8:44 AM
253	3	7/11/2023 8:44 AM
254	5	7/11/2023 8:44 AM
255	4	7/11/2023 8:42 AM
256	4	7/11/2023 8:39 AM
257	5	7/11/2023 8:38 AM
258	4	7/11/2023 8:36 AM
259	1	7/11/2023 8:33 AM
260	4	7/11/2023 8:32 AM
261	2	7/11/2023 8:32 AM
262	1	7/11/2023 8:31 AM
263	4	7/11/2023 8:31 AM
264	5	7/11/2023 8:30 AM
265	3	7/11/2023 8:26 AM
266	3	7/11/2023 8:24 AM
267	5	7/11/2023 8:24 AM
268	3	7/11/2023 8:23 AM
269	5	7/7/2023 3:16 PM
270	5	7/5/2023 8:44 PM
271	2	7/5/2023 7:55 PM
272	1	7/2/2023 10:02 PM
273	3	6/30/2023 8:56 AM
274	3	6/30/2023 7:20 AM
275	5	6/29/2023 8:08 PM
276	2	6/29/2023 5:01 PM
277	3	6/29/2023 3:14 PM
278	3	6/29/2023 1:52 PM
279	3	6/29/2023 12:57 PM
280	3	6/29/2023 12:47 PM
281	1	6/29/2023 12:39 PM
282	1	6/29/2023 12:36 PM
283	2	6/28/2023 1:40 PM
284	4	6/28/2023 12:00 AM
285	4	6/27/2023 11:03 PM
286	3	6/27/2023 10:24 PM

288 3 6/27/2023	1:54 PM
289 1 6/27/2023	5:59 AM
290 2 6/27/2023	5:13 AM
291 2 6/26/2023	9:34 PM
292 5 6/26/2023	9:26 PM
293 3 6/26/2023	8:56 PM
294 5 6/26/2023	8:00 PM
295 2 6/26/2023	6:52 PM
296 4 6/26/2023	5:22 PM
297 2 6/26/2023	4:58 PM
298 5 6/26/2023	4:17 PM
299 5 6/26/2023	4:07 PM
300 5 6/26/2023	1:39 PM

Q41 Destination Playground / Themed Playground (Note: A destination or themed playground is a playground that provides a play experience focused on a particular theme, such as animals, sports, storybooks, space, etc.)



ANSWER CHOICES		AVERAGE NUMBER	TOTAL NUMBER	RESPONSES
		3	75	4 293
Total Res	spondents: 293			
,,				DATE
#	_			DATE
1	3			2/19/2024 7:26 AM
2	1			2/17/2024 12:48 PM
3	3			2/16/2024 8:34 PM
4	3			2/15/2024 8:01 PM
5	3			2/15/2024 7:56 PM
6	3			2/15/2024 4:54 PM
7	3			2/15/2024 2:54 PM
8	3			2/15/2024 2:15 AM
9	2			2/15/2024 12:24 AM
10	4			2/14/2024 2:49 PM
11	4			2/14/2024 2:42 PM
12	3			2/14/2024 2:02 PM
13	3			2/14/2024 12:44 PM
14	1			2/12/2024 8:45 PM
15	4			2/7/2024 2:43 PM
16	5			2/7/2024 7:02 AM
17	3			2/5/2024 7:03 PM

18	5	2/5/2024 4:17 PM
19	5	2/5/2024 8:19 AM
20	1	2/5/2024 8:16 AM
21	3	2/4/2024 9:30 PM
22	2	2/4/2024 8:18 PM
23	3	2/4/2024 8:17 PM
24	1	2/4/2024 4:51 PM
25	3	2/4/2024 4:46 PM
26	3	2/4/2024 3:38 PM
27	3	2/4/2024 3:24 PM
28	5	2/4/2024 3:09 PM
29	3	2/4/2024 3:07 PM
30	3	2/4/2024 2:33 PM
31	3	2/4/2024 2:24 PM
32	3	2/4/2024 1:54 PM
33	5	2/4/2024 1:05 PM
34	1	2/4/2024 12:43 PM
35	3	2/4/2024 12:13 PM
36	4	2/4/2024 12:12 PM
37	1	2/4/2024 11:38 AM
38	3	2/4/2024 11:09 AM
39	2	2/4/2024 10:59 AM
40	2	2/4/2024 10:36 AM
41	5	2/4/2024 10:35 AM
42	3	2/4/2024 10:20 AM
43	4	2/4/2024 9:59 AM
44	3	2/4/2024 9:57 AM
45	1	2/4/2024 9:56 AM
46	1	2/4/2024 9:50 AM
47	3	2/4/2024 9:43 AM
48	1	2/4/2024 9:39 AM
49	4	2/4/2024 9:39 AM
50	3	2/4/2024 9:32 AM
51	2	2/4/2024 9:30 AM
52	1	2/4/2024 9:25 AM
53	1	2/3/2024 2:47 PM
54	3	1/29/2024 4:29 PM
55	1	1/20/2024 9:14 PM

56	3	1/18/2024 8:15 PM
57	1	1/17/2024 9:01 AM
58	1	1/17/2024 8:27 AM
 59	3	1/11/2024 9:52 PM
60	1	1/8/2024 8:22 AM
61	4	1/7/2024 7:49 PM
62	4	1/7/2024 9:44 AM
63	3	1/5/2024 4:48 PM
64	3	12/30/2023 8:52 PM
65	1	12/29/2023 2:31 PM
66	1	12/18/2023 11:34 AM
67	1	12/14/2023 7:13 PM
68	1	12/2/2023 2:49 PM
69	2	12/1/2023 9:11 PM
70	1	11/27/2023 12:20 PM
71	2	11/25/2023 10:14 AM
72	5	11/20/2023 7:29 PM
73	1	11/1/2023 10:06 AM
74	3	10/31/2023 5:24 PM
75	3	10/31/2023 2:23 PM
76	3	10/30/2023 5:23 PM
77	3	10/29/2023 3:49 PM
78	1	10/28/2023 4:58 PM
79	4	10/28/2023 1:17 PM
80	1	10/28/2023 8:19 AM
81	1	10/27/2023 6:58 PM
82	2	10/27/2023 5:42 PM
83	5	10/26/2023 9:49 PM
84	1	10/26/2023 9:02 PM
85	1	10/26/2023 5:56 PM
86	3	10/26/2023 4:05 PM
87	3	10/13/2023 10:50 PM
88	1	10/9/2023 7:40 PM
89	3	10/5/2023 6:08 PM
90	3	9/29/2023 2:03 PM
91	1	9/29/2023 11:37 AM
92	1	9/28/2023 3:50 PM
93	1	9/28/2023 12:57 PM
		3/20/2023 12.37 1 WI

94	3	9/28/2023 11:13 AM
95	4	9/28/2023 9:49 AM
96	1	9/28/2023 9:24 AM
97	3	9/27/2023 9:48 PM
98	3	9/27/2023 9:33 PM
99	3	9/27/2023 7:45 PM
100	3	9/27/2023 7:25 PM
101	3	9/27/2023 6:18 PM
102	3	9/27/2023 5:22 PM
103	1	9/27/2023 5:17 PM
104	4	9/27/2023 4:40 PM
105	1	9/27/2023 4:37 PM
106	3	9/27/2023 3:42 PM
107	3	9/27/2023 3:24 PM
108	3	9/27/2023 3:04 PM
109	1	9/27/2023 2:58 PM
110	3	9/27/2023 2:41 PM
111	1	9/25/2023 11:22 AM
112	3	9/24/2023 8:50 PM
113	3	9/23/2023 8:09 AM
114	3	9/22/2023 9:56 AM
115	3	9/20/2023 1:36 PM
116	4	9/20/2023 11:10 AM
117	2	9/19/2023 8:03 AM
118	4	9/18/2023 5:30 PM
119	3	9/18/2023 2:44 PM
120	5	9/18/2023 1:20 PM
121	3	9/16/2023 5:58 PM
122	1	9/16/2023 12:45 PM
123	4	9/16/2023 8:08 AM
124	3	9/15/2023 10:20 PM
125	3	9/15/2023 8:06 PM
126	1	9/15/2023 4:26 PM
127	3	9/15/2023 9:29 AM
128	3	9/12/2023 9:39 AM
129	1	9/12/2023 8:58 AM
130	1	9/10/2023 5:04 PM
±00	<del>-</del>	31 101 2023 J.U4 F IVI

100		0/0/2022 0:20 554
132	3	9/9/2023 8:38 PM
133	1	9/8/2023 10:53 PM
134	5	9/8/2023 1:24 PM
135	3	9/8/2023 8:57 AM
136	3	9/8/2023 8:29 AM
137	5	9/8/2023 8:17 AM
138	3	9/8/2023 8:02 AM
139	2	9/8/2023 7:52 AM
140	3	9/8/2023 7:44 AM
141	3	9/8/2023 7:02 AM
142	3	9/8/2023 5:14 AM
143	1	9/7/2023 1:23 PM
144	4	8/29/2023 10:13 PM
145	1	8/29/2023 8:17 AM
146	3	8/28/2023 2:24 PM
147	1	8/28/2023 1:41 PM
148	3	8/23/2023 12:34 PM
149	5	8/23/2023 5:45 AM
150	3	8/19/2023 12:27 PM
151	1	8/16/2023 6:27 PM
152	3	8/16/2023 2:59 PM
153	5	8/14/2023 8:33 AM
154	3	8/8/2023 7:24 PM
155	3	8/7/2023 11:23 PM
156	2	8/7/2023 12:55 PM
157	1	8/5/2023 11:43 AM
158	3	8/3/2023 2:05 PM
159	5	7/31/2023 7:02 PM
160	3	7/31/2023 4:09 PM
161	1	7/29/2023 10:09 AM
162	3	7/28/2023 12:05 AM
163	1	7/27/2023 1:16 PM
164	3	7/27/2023 1:15 PM
165	3	7/27/2023 1:10 PM
166	3	7/27/2023 1:09 PM
167	3	7/27/2023 11:57 AM
168	2	7/21/2023 3:17 PM
169	2	7/20/2023 7:27 PM
-		

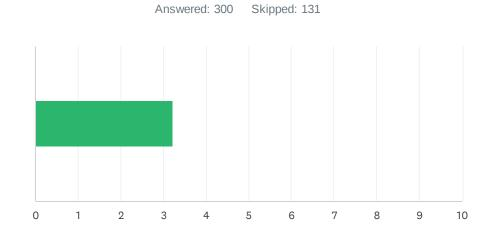
170	2	7/20/2023 7:21 PM
171	1	7/19/2023 7:31 AM
172	3	7/17/2023 1:20 PM
173	3	7/16/2023 8:09 PM
174	2	7/16/2023 7:41 PM
175	3	7/15/2023 7:49 AM
176	3	7/14/2023 9:09 PM
177	3	7/14/2023 7:35 PM
178	1	7/14/2023 12:01 PM
179	1	7/14/2023 10:52 AM
180	3	7/14/2023 7:59 AM
181	1	7/13/2023 8:17 PM
182	3	7/13/2023 1:41 PM
183	3	7/13/2023 1:28 PM
184	3	7/13/2023 9:32 AM
185	2	7/12/2023 8:57 PM
186	3	7/12/2023 7:16 PM
187	1	7/12/2023 2:22 PM
188	4	7/12/2023 2:21 PM
189	3	7/12/2023 1:47 PM
190	1	7/12/2023 12:49 PM
191	2	7/12/2023 10:43 AM
192	3	7/12/2023 9:59 AM
193	1	7/12/2023 9:31 AM
194	2	7/12/2023 9:00 AM
195	1	7/12/2023 8:41 AM
196	1	7/12/2023 8:39 AM
197	3	7/12/2023 8:15 AM
198	1	7/12/2023 8:01 AM
199	3	7/11/2023 9:59 PM
200	2	7/11/2023 9:38 PM
201	1	7/11/2023 8:09 PM
202	3	7/11/2023 7:46 PM
203	4	7/11/2023 6:03 PM
204	1	7/11/2023 5:54 PM
205	2	7/11/2023 5:54 PM
206	4	7/11/2023 5:28 PM
207	3	7/11/2023 5:16 PM

208	1	7/11/2023 4:43 PM
209	1	7/11/2023 4:40 PM
210	3	7/11/2023 4:32 PM
211	1	7/11/2023 4:23 PM
212	3	7/11/2023 4:14 PM
213	2	7/11/2023 3:23 PM
214	3	7/11/2023 2:54 PM
215	3	7/11/2023 2:42 PM
216	4	7/11/2023 2:18 PM
217	3	7/11/2023 1:58 PM
218	3	7/11/2023 1:51 PM
219	5	7/11/2023 1:40 PM
220	2	7/11/2023 1:02 PM
221	3	7/11/2023 1:01 PM
222	4	7/11/2023 12:41 PM
223	3	7/11/2023 12:17 PM
224	3	7/11/2023 12:07 PM
225	1	7/11/2023 11:45 AM
226	2	7/11/2023 11:44 AM
227	3	7/11/2023 11:00 AM
228	3	7/11/2023 10:57 AM
229	3	7/11/2023 10:47 AM
230	3	7/11/2023 10:31 AM
231	3	7/11/2023 10:16 AM
232	1	7/11/2023 10:07 AM
233	3	7/11/2023 9:55 AM
234	1	7/11/2023 9:43 AM
235	3	7/11/2023 9:42 AM
236	4	7/11/2023 9:42 AM
237	4	7/11/2023 9:30 AM
238	3	7/11/2023 9:24 AM
239	2	7/11/2023 9:17 AM
240	1	7/11/2023 9:10 AM
241	1	7/11/2023 8:57 AM
242	1	7/11/2023 8:53 AM
243	1	7/11/2023 8:50 AM
244	3	7/11/2023 8:46 AM
245	3	7/11/2023 8:45 AM

246	1	7/11/2023 8:44 AM
247	3	7/11/2023 8:44 AM
248	5	7/11/2023 8:44 AM
249	4	7/11/2023 8:42 AM
250	4	7/11/2023 8:39 AM
251	3	7/11/2023 8:38 AM
252	4	7/11/2023 8:36 AM
253	1	7/11/2023 8:33 AM
254	3	7/11/2023 8:32 AM
255	1	7/11/2023 8:32 AM
256	3	7/11/2023 8:31 AM
257	4	7/11/2023 8:31 AM
258	1	7/11/2023 8:30 AM
259	3	7/11/2023 8:26 AM
260	3	7/11/2023 8:24 AM
261	3	7/11/2023 8:24 AM
262	3	7/11/2023 8:23 AM
263	2	7/7/2023 3:16 PM
264	3	7/5/2023 8:44 PM
265	2	7/5/2023 7:55 PM
266	2	7/2/2023 10:02 PM
267	3	6/30/2023 8:56 AM
268	2	6/30/2023 7:20 AM
269	5	6/29/2023 8:08 PM
270	2	6/29/2023 5:01 PM
271	3	6/29/2023 3:14 PM
272	1	6/29/2023 1:52 PM
273	3	6/29/2023 12:57 PM
274	3	6/29/2023 12:47 PM
275	2	6/29/2023 12:39 PM
276	1	6/29/2023 12:36 PM
277	3	6/28/2023 1:40 PM
278	1	6/28/2023 12:00 AM
279	3	6/27/2023 11:03 PM
280	3	6/27/2023 10:24 PM
281	4	6/27/2023 6:59 PM
282	1	6/27/2023 5:59 AM
283	2	6/27/2023 5:13 AM

284	3	6/26/2023 9:34 PM
285	3	6/26/2023 9:26 PM
286	3	6/26/2023 8:56 PM
287	3	6/26/2023 8:00 PM
288	3	6/26/2023 6:52 PM
289	2	6/26/2023 5:22 PM
290	2	6/26/2023 4:58 PM
291	2	6/26/2023 4:17 PM
292	3	6/26/2023 4:07 PM
293	5	6/26/2023 1:39 PM

### Q42 Yard Games (Bocce, Cornhole, Volleyball, etc.)



ANSWE	R CHOICES	AVERAGE NUMBER		TOTAL NUMBER		RESPONSES
			3		964	300
Total Re	espondents: 300					
,,						2.475
#						DATE
1	3					2/19/2024 7:26 AM
2	1					2/17/2024 12:48 PM
3	4					2/16/2024 8:34 PM
4	5					2/15/2024 8:01 PM
5	4					2/15/2024 7:56 PM
6	4					2/15/2024 4:54 PM
7	4					2/15/2024 2:54 PM
8	5					2/15/2024 2:15 AM
9	2					2/15/2024 12:24 AM
10	4					2/14/2024 2:49 PM
11	4					2/14/2024 2:42 PM
12	3					2/14/2024 2:02 PM
13	4					2/14/2024 12:44 PM
14	3					2/12/2024 8:45 PM
15	5					2/7/2024 2:43 PM
16	3					2/7/2024 7:02 AM
17	4					2/6/2024 11:49 AM
18	3					2/5/2024 7:03 PM
19	3					2/5/2024 4:17 PM
20	3					2/5/2024 8:19 AM

21	1	2/5/2024 8:16 AM
22	2	2/5/2024 6:09 AM
23	4	2/4/2024 9:30 PM
24	2	2/4/2024 8:18 PM
25	4	2/4/2024 8:17 PM
26	3	2/4/2024 4:51 PM
27	5	2/4/2024 4:46 PM
28	4	2/4/2024 3:38 PM
29	3	2/4/2024 3:24 PM
30	4	2/4/2024 3:09 PM
31	3	2/4/2024 3:07 PM
32	3	2/4/2024 2:33 PM
33	3	2/4/2024 2:24 PM
34	3	2/4/2024 1:54 PM
35	4	2/4/2024 1:05 PM
36	3	2/4/2024 12:43 PM
37	3	2/4/2024 12:13 PM
38	5	2/4/2024 12:12 PM
39	1	2/4/2024 11:38 AM
40	4	2/4/2024 11:09 AM
41	2	2/4/2024 10:59 AM
42	3	2/4/2024 10:36 AM
43	5	2/4/2024 10:35 AM
44	3	2/4/2024 10:20 AM
45	3	2/4/2024 10:05 AM
46	1	2/4/2024 9:59 AM
47	2	2/4/2024 9:57 AM
48	3	2/4/2024 9:56 AM
49	3	2/4/2024 9:50 AM
50	3	2/4/2024 9:43 AM
51	3	2/4/2024 9:39 AM
52	4	2/4/2024 9:39 AM
53	5	2/4/2024 9:32 AM
54	5	2/4/2024 9:30 AM
55	1	2/4/2024 9:25 AM
56	3	2/3/2024 2:47 PM
57	3	1/29/2024 4:29 PM
31		

59	5	1/18/2024 8:15 PM
60	1	1/17/2024 9:01 AM
61	4	1/17/2024 8:27 AM
62	4	1/11/2024 9:52 PM
63	1	1/8/2024 8:22 AM
64	3	1/7/2024 7:49 PM
65	4	1/7/2024 9:44 AM
66	3	1/5/2024 4:48 PM
67	3	12/30/2023 8:52 PM
68	2	12/29/2023 2:31 PM
69	1	12/18/2023 11:34 AM
70	1	12/14/2023 7:13 PM
71	5	12/2/2023 2:49 PM
72	4	12/1/2023 9:11 PM
73	1	11/27/2023 12:20 PM
74	3	11/25/2023 10:14 AM
75	3	11/20/2023 7:29 PM
76	4	11/13/2023 8:17 PM
77	3	11/1/2023 10:06 AM
78	3	10/31/2023 5:24 PM
79	3	10/31/2023 2:23 PM
80	3	10/30/2023 5:23 PM
81	5	10/29/2023 3:49 PM
82	3	10/28/2023 4:58 PM
83	3	10/28/2023 1:17 PM
84	1	10/28/2023 8:19 AM
85	5	10/27/2023 6:58 PM
86	3	10/27/2023 5:42 PM
87	5	10/26/2023 9:49 PM
88	1	10/26/2023 9:02 PM
89	1	10/26/2023 5:56 PM
90	4	10/26/2023 4:05 PM
91	3	10/13/2023 10:50 PM
92	1	10/9/2023 7:40 PM
93	3	10/5/2023 6:08 PM
94	3	9/29/2023 2:03 PM
95	3	9/29/2023 11:37 AM
96	1	9/28/2023 3:50 PM
	<del>-</del>	3/20/2020 0.00 1 W

97	4	9/28/2023 12:57 PM
98	3	9/28/2023 11:13 AM
99	3	9/28/2023 9:49 AM
100	3	9/28/2023 9:24 AM
101	4	9/27/2023 9:48 PM
102	3	9/27/2023 9:33 PM
103	3	9/27/2023 7:45 PM
104	4	9/27/2023 7:25 PM
105	3	9/27/2023 6:18 PM
106	3	9/27/2023 5:22 PM
107	4	9/27/2023 5:17 PM
108	3	9/27/2023 4:40 PM
109	4	9/27/2023 4:37 PM
110	3	9/27/2023 3:42 PM
111	4	9/27/2023 3:24 PM
112	3	9/27/2023 3:04 PM
113	3	9/27/2023 3:03 PM
114	4	9/27/2023 2:59 PM
115	1	9/27/2023 2:58 PM
116	3	9/27/2023 2:41 PM
117	4	9/25/2023 11:22 AM
118	3	9/24/2023 8:50 PM
119	3	9/23/2023 8:09 AM
120	3	9/22/2023 9:56 AM
121	4	9/20/2023 1:36 PM
122	4	9/20/2023 11:10 AM
123	3	9/19/2023 8:03 AM
124	3	9/18/2023 5:30 PM
125	4	9/18/2023 2:44 PM
126	2	9/18/2023 1:20 PM
127	5	9/16/2023 5:58 PM
128	4	9/16/2023 12:45 PM
129	3	9/16/2023 8:08 AM
130	3	9/15/2023 10:20 PM
131	4	9/15/2023 8:06 PM
132	4	9/15/2023 9:29 AM
133	5	9/12/2023 4:34 PM
134	4	9/12/2023 9:39 AM

135	1	9/12/2023 8:58 AM
136	3	9/10/2023 3:34 PM
137	3	9/9/2023 8:38 PM
138	2	9/8/2023 10:53 PM
139	5	9/8/2023 1:24 PM
140	3	9/8/2023 8:57 AM
141	3	9/8/2023 8:29 AM
142	4	9/8/2023 8:17 AM
143	3	9/8/2023 8:02 AM
144	4	9/8/2023 7:52 AM
145	3	9/8/2023 7:44 AM
146	3	9/8/2023 7:02 AM
147	4	9/8/2023 5:14 AM
148	1	9/7/2023 1:23 PM
149	4	8/29/2023 10:13 PM
150	1	8/29/2023 8:17 AM
151	5	8/28/2023 2:24 PM
152	3	8/28/2023 1:41 PM
153	4	8/23/2023 12:34 PM
154	5	8/23/2023 5:45 AM
155	4	8/19/2023 12:27 PM
156	5	8/16/2023 6:27 PM
157	4	8/16/2023 2:59 PM
158	1	8/14/2023 8:33 AM
159	5	8/8/2023 7:24 PM
160	2	8/7/2023 11:23 PM
161	3	8/7/2023 12:55 PM
162	1	8/5/2023 11:43 AM
163	3	8/3/2023 2:05 PM
164	3	7/31/2023 7:02 PM
165	5	7/31/2023 4:09 PM
166	5	7/29/2023 10:09 AM
167	3	7/28/2023 12:05 AM
168	1	7/27/2023 1:16 PM
169	3	7/27/2023 1:15 PM
170	4	7/27/2023 1:10 PM
171	3	7/27/2023 1:09 PM
172	3	7/27/2023 11:57 AM

173	5	7/26/2023 1:00 PM
174	3	7/21/2023 3:17 PM
175	4	7/20/2023 7:27 PM
176	3	7/20/2023 7:21 PM
177	1	7/19/2023 7:31 AM
178	4	7/17/2023 1:20 PM
179	3	7/16/2023 8:09 PM
180	2	7/16/2023 7:41 PM
181	3	7/15/2023 7:49 AM
182	4	7/14/2023 9:09 PM
183	3	7/14/2023 7:35 PM
184	5	7/14/2023 12:01 PM
185	3	7/14/2023 10:52 AM
186	3	7/14/2023 7:59 AM
187	1	7/13/2023 8:17 PM
188	3	7/13/2023 1:41 PM
189	3	7/13/2023 1:28 PM
190	4	7/13/2023 9:32 AM
191	1	7/12/2023 8:57 PM
192	5	7/12/2023 7:16 PM
193	3	7/12/2023 2:22 PM
194	4	7/12/2023 2:21 PM
195	5	7/12/2023 1:47 PM
196	1	7/12/2023 12:49 PM
197	4	7/12/2023 10:43 AM
198	3	7/12/2023 9:59 AM
199	1	7/12/2023 9:31 AM
200	3	7/12/2023 9:00 AM
201	1	7/12/2023 8:41 AM
202	1	7/12/2023 8:39 AM
203	3	7/12/2023 8:15 AM
204	3	7/12/2023 8:01 AM
205	1	7/11/2023 9:59 PM
206	2	7/11/2023 9:38 PM
207	4	7/11/2023 8:09 PM
208	4	7/11/2023 7:46 PM
209	3	7/11/2023 6:03 PM
210	4	7/11/2023 5:54 PM

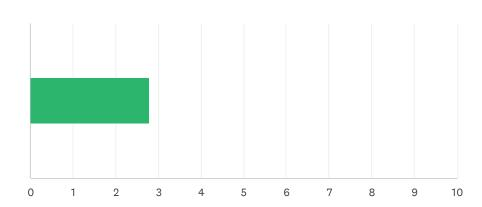
211	3	7/11/2023 5:54 PM
212	3	7/11/2023 5:16 PM
213	5	7/11/2023 4:43 PM
214	5	7/11/2023 4:40 PM
215	5	7/11/2023 4:32 PM
216	1	7/11/2023 4:23 PM
217	3	7/11/2023 4:14 PM
218	4	7/11/2023 3:23 PM
219	3	7/11/2023 2:54 PM
220	3	7/11/2023 2:42 PM
221	3	7/11/2023 2:18 PM
222	3	7/11/2023 1:58 PM
223	3	7/11/2023 1:51 PM
224	3	7/11/2023 1:40 PM
225	3	7/11/2023 1:02 PM
226	5	7/11/2023 1:01 PM
227	5	7/11/2023 12:41 PM
228	4	7/11/2023 12:17 PM
229	4	7/11/2023 12:07 PM
230	1	7/11/2023 11:45 AM
231	3	7/11/2023 11:44 AM
232	4	7/11/2023 11:00 AM
233	5	7/11/2023 10:57 AM
234	4	7/11/2023 10:47 AM
235	3	7/11/2023 10:31 AM
236	5	7/11/2023 10:16 AM
237	2	7/11/2023 10:07 AM
238	2	7/11/2023 9:55 AM
239	4	7/11/2023 9:43 AM
240	4	7/11/2023 9:42 AM
241	3	7/11/2023 9:42 AM
242	3	7/11/2023 9:30 AM
243	3	7/11/2023 9:24 AM
244	3	7/11/2023 9:17 AM
245	3	7/11/2023 9:10 AM
246	1	7/11/2023 8:57 AM
247	1	7/11/2023 8:53 AM
248	4	7/11/2023 8:52 AM

249	1	7/11/2023 8:50 AM
250	3	7/11/2023 8:46 AM
251	3	7/11/2023 8:45 AM
252	4	7/11/2023 8:44 AM
253	2	7/11/2023 8:44 AM
254	5	7/11/2023 8:44 AM
255	5	7/11/2023 8:42 AM
256	3	7/11/2023 8:39 AM
257	4	7/11/2023 8:38 AM
258	4	7/11/2023 8:36 AM
259	3	7/11/2023 8:33 AM
260	3	7/11/2023 8:32 AM
261	3	7/11/2023 8:32 AM
262	3	7/11/2023 8:31 AM
263	4	7/11/2023 8:31 AM
264	3	7/11/2023 8:30 AM
265	3	7/11/2023 8:26 AM
266	3	7/11/2023 8:24 AM
267	4	7/11/2023 8:24 AM
268	4	7/11/2023 8:23 AM
269	5	7/7/2023 3:16 PM
270	5	7/5/2023 8:44 PM
271	3	7/5/2023 7:55 PM
272	1	7/2/2023 10:02 PM
273	3	6/30/2023 8:56 AM
274	3	6/30/2023 7:20 AM
275	3	6/29/2023 8:08 PM
276	3	6/29/2023 5:01 PM
277	3	6/29/2023 3:14 PM
278	4	6/29/2023 1:52 PM
279	4	6/29/2023 12:57 PM
280	3	6/29/2023 12:47 PM
281	3	6/29/2023 12:39 PM
282	1	6/29/2023 12:36 PM
283	2	6/28/2023 1:40 PM
284	2	6/28/2023 12:00 AM
285	5	6/27/2023 11:03 PM
286	5	6/27/2023 10:24 PM

288 4 6/27/2023 1:54 P 289 3 6/27/2023 5:59 A 290 4 6/27/2023 5:13 A	Л
	Л
290 4 6/27/2023 5·13 A	Л
250 4	Л
291 5 6/26/2023 9:34 P	Л
292 3 6/26/2023 9:26 P	Л
293 2 6/26/2023 8:56 P	Л
294 2 6/26/2023 8:00 P	Л
295 3 6/26/2023 6:52 P	Л
296 3 6/26/2023 5:22 P	Л
297 2 6/26/2023 4:58 P	Л
298 4 6/26/2023 4:17 P	Л
299 5 6/26/2023 4:07 P	Л
300 5 6/26/2023 1:39 P	Л

### Q43 Disc Golf Course





3         837         299           Total Resporter: 299         DATE           #         DATE           1         4         2/19/2024 7:26 AM         2/19/2024 7:26 AM           2         1         2/17/2024 12:48 PM         2/15/2024 8:34 PM           3         3         2/15/2024 8:34 PM         2/15/2024 4:54 PM           5         3         2/15/2024 2:54 PM         2/15/2024 2:54 PM           6         2         2/15/2024 2:54 PM         2/15/2024 2:54 PM           8         2         2/15/2024 2:49 PM         2/15/2024 2:49 PM           10         5         2/14/2024 2:49 PM         2/14/2024 2:49 PM           12         3         2/14/2024 2:42 PM         2/14/2024 2:42 PM           12         3         2/14/2024 2:42 PM         2/14/2024 2:42 PM           13         3         2/14/2024 2:42 PM         2/14/2024 2:42 PM           14         3         2/12/2024 8:45 PM         2/12/2024 2:43 PM           15         1         2/17/2024 1:43 PM         2/15/2024 2:43 PM           16         3         2/15/2024 2:43 PM         2/15/2024 2:43 PM           16         3         2/15/2024 2:43 PM         2/15/2024	ANSWER	CHOICES	AVERAGE NUMBER	TOTAL NUMBER	RESPONSES
#         DATE           1         4         2/19/2024 7:26 AM           2         1         2/17/2024 12:48 PM           3         3         2/16/2024 8:34 PM           4         3         2/15/2024 8:01 PM           5         3         2/15/2024 7:56 PM           6         2         2/15/2024 2:54 PM           7         3         2/15/2024 2:54 PM           8         2         2/15/2024 2:45 PM           9         1         2/15/2024 2:49 PM           11         4         2/14/2024 2:49 PM           12         3         2/14/2024 2:42 PM           13         3         2/14/2024 2:42 PM           14         3         2/14/2024 2:42 PM           15         1         2/17/2024 2:43 PM           16         3         2/17/2024 2:43 PM           16         3         2/17/2024 2:43 PM           17         2         2/16/2024 11:49 AM           18         3         2/16/2024 7:03 PM           18         3         2/15/2024 7:03 PM			3	837	299
1       4       2/19/2024 7:26 AM         2       1       2/17/2024 12:48 PM         3       3       2/16/2024 8:34 PM         4       3       2/15/2024 8:01 PM         5       3       2/15/2024 7:56 PM         6       2       2/15/2024 4:54 PM         7       3       2/15/2024 2:54 PM         8       2       2/15/2024 2:45 AM         9       1       2/15/2024 12:24 AM         10       5       2/14/2024 2:49 PM         11       4       2/14/2024 2:42 PM         12       3       2/14/2024 2:02 PM         13       3       2/14/2024 12:44 PM         14       3       2/12/2024 8:45 PM         15       1       2/17/2024 2:43 PM         16       3       2/17/2024 7:02 AM         17       2       2/6/2024 11:49 AM         18       3       2/5/2024 7:03 PM         19       1       2/5/2024 4:17 PM	Total Res	pondents: 299			
1       4       2/19/2024 7:26 AM         2       1       2/17/2024 12:48 PM         3       3       2/16/2024 8:34 PM         4       3       2/15/2024 8:01 PM         5       3       2/15/2024 7:56 PM         6       2       2/15/2024 4:54 PM         7       3       2/15/2024 2:54 PM         8       2       2/15/2024 2:45 AM         9       1       2/15/2024 12:24 AM         10       5       2/14/2024 2:49 PM         11       4       2/14/2024 2:42 PM         12       3       2/14/2024 2:02 PM         13       3       2/14/2024 12:44 PM         14       3       2/12/2024 8:45 PM         15       1       2/17/2024 2:43 PM         16       3       2/17/2024 7:02 AM         17       2       2/6/2024 11:49 AM         18       3       2/5/2024 7:03 PM         19       1       2/5/2024 4:17 PM					
2       1       2/17/2024 12:48 PM         3       3       2/16/2024 8:34 PM         4       3       2/15/2024 8:01 PM         5       3       2/15/2024 7:56 PM         6       2       2/15/2024 4:54 PM         7       3       2/15/2024 2:54 PM         8       2       2/15/2024 2:15 AM         9       1       2/15/2024 2:49 PM         10       5       2/14/2024 2:49 PM         11       4       2/14/2024 2:42 PM         12       3       2/14/2024 2:42 PM         13       3       2/14/2024 1:44 PM         14       3       2/11/2024 8:45 PM         15       1       2/17/2024 1:49 PM         16       3       2/17/2024 7:02 AM         17       2       2/16/2024 1:49 AM         18       3       2/15/2024 7:03 PM         18       3       2/15/2024 7:03 PM         19       1       2/15/2024 4:17 PM					
3       3       2/16/2024 8:34 PM         4       3       2/15/2024 8:01 PM         5       3       2/15/2024 7:56 PM         6       2       2/15/2024 4:54 PM         7       3       2/15/2024 2:54 PM         8       2       2/15/2024 2:15 AM         9       1       2/14/2024 2:49 PM         10       5       2/14/2024 2:49 PM         11       4       2/14/2024 2:42 PM         12       3       2/14/2024 2:02 PM         13       3       2/14/2024 2:02 PM         14       3       2/12/2024 8:45 PM         15       1       2/17/2024 2:43 PM         16       3       2/17/2024 7:02 AM         17       2       2/6/2024 11:49 AM         18       3       2/5/2024 7:03 PM         19       1       2/5/2024 4:17 PM		4			
4       3       2/15/2024 8:01 PM         5       3       2/15/2024 7:56 PM         6       2       2/15/2024 4:54 PM         7       3       2/15/2024 2:54 PM         8       2       2/15/2024 2:15 AM         9       1       2/15/2024 12:24 AM         10       5       2/14/2024 2:49 PM         11       4       2/14/2024 2:42 PM         12       3       2/14/2024 2:02 PM         13       3       2/12/2024 8:45 PM         14       3       2/12/2024 8:45 PM         15       1       2/7/2024 7:02 AM         16       3       2/7/2024 7:02 AM         17       2       2/6/2024 11:49 AM         18       3       2/5/2024 7:03 PM         19       1       2/5/2024 4:17 PM	2	1			2/17/2024 12:48 PM
5       3       2/15/2024 7:56 PM         6       2       2/15/2024 4:54 PM         7       3       2/15/2024 2:54 PM         8       2       2/15/2024 2:15 AM         9       1       2/15/2024 12:24 AM         10       5       2/14/2024 2:49 PM         11       4       2/14/2024 2:42 PM         12       3       2/14/2024 2:02 PM         13       3       2/14/2024 2:02 PM         14       3       2/12/2024 8:45 PM         15       1       2/7/2024 2:43 PM         16       3       2/7/2024 7:02 AM         17       2       2/6/2024 11:49 AM         18       3       2/5/2024 7:03 PM         19       1       2/5/2024 7:03 PM	3	3			2/16/2024 8:34 PM
6       2         7       3       2/15/2024 2:54 PM         8       2       2/15/2024 2:15 AM         9       1       2/15/2024 12:24 AM         10       5       2/14/2024 2:49 PM         11       4       2/14/2024 2:42 PM         12       3       2/14/2024 2:02 PM         13       3       2/14/2024 12:44 PM         14       3       2/17/2024 8:45 PM         15       1       2/17/2024 2:43 PM         16       3       2/17/2024 7:02 AM         17       2       2/6/2024 11:49 AM         18       3       2/5/2024 7:03 PM         19       1       2/5/2024 4:17 PM	4	3			2/15/2024 8:01 PM
7       3       2/15/2024 2:54 PM         8       2       2/15/2024 2:15 AM         9       1       2/15/2024 12:24 AM         10       5       2/14/2024 2:49 PM         11       4       2/14/2024 2:42 PM         12       3       2/14/2024 12:44 PM         13       3       2/12/2024 8:45 PM         14       3       2/12/2024 2:43 PM         15       1       2/7/2024 7:02 AM         16       3       2/17/2024 7:02 AM         17       2       2/6/2024 11:49 AM         18       3       2/5/2024 7:03 PM         19       1       2/5/2024 4:17 PM	5	3			2/15/2024 7:56 PM
8       2         9       1         10       5         11       4         12       3         13       3         14       3         15       1         16       3         17       2         18       3         19       1	6	2			2/15/2024 4:54 PM
9       1       2/15/2024 12:24 AM         10       5       2/14/2024 2:49 PM         11       4       2/14/2024 2:42 PM         12       3       2/14/2024 2:02 PM         13       3       2/14/2024 12:44 PM         14       3       2/12/2024 8:45 PM         15       1       2/7/2024 2:43 PM         16       3       2/7/2024 7:02 AM         17       2       2/6/2024 11:49 AM         18       3       2/5/2024 7:03 PM         19       1       2/5/2024 4:17 PM	7	3			2/15/2024 2:54 PM
10       5         11       4         12       3         13       3         14       3         15       1         16       3         17       2         18       3         19       1	8	2			2/15/2024 2:15 AM
11       4       2/14/2024 2:42 PM         12       3       2/14/2024 2:02 PM         13       3       2/14/2024 12:44 PM         14       3       2/12/2024 8:45 PM         15       1       2/7/2024 2:43 PM         16       3       2/7/2024 7:02 AM         17       2       2/6/2024 11:49 AM         18       3       2/5/2024 7:03 PM         19       1       2/5/2024 4:17 PM	9	1			2/15/2024 12:24 AM
12       3         13       3         14       3         15       1         16       3         17       2         18       3         19       1         2/5/2024 4:17 PM         2/5/2024 4:17 PM	10	5			2/14/2024 2:49 PM
13       3         14       3         15       1         16       3         17       2         18       3         19       1         2/5/2024 4:17 PM         2/1/2024 12:44 PM         2/1/2024 2:43 PM         2/7/2024 7:02 AM         2/6/2024 11:49 AM         2/5/2024 7:03 PM         2/5/2024 4:17 PM	11	4			2/14/2024 2:42 PM
14       3       2/12/2024 8:45 PM         15       1       2/7/2024 2:43 PM         16       3       2/7/2024 7:02 AM         17       2       2/6/2024 11:49 AM         18       3       2/5/2024 7:03 PM         19       1       2/5/2024 4:17 PM	12	3			2/14/2024 2:02 PM
15       1       2/7/2024 2:43 PM         16       3       2/7/2024 7:02 AM         17       2       2/6/2024 11:49 AM         18       3       2/5/2024 7:03 PM         19       1       2/5/2024 4:17 PM	13	3			2/14/2024 12:44 PM
16       3       2/7/2024 7:02 AM         17       2       2/6/2024 11:49 AM         18       3       2/5/2024 7:03 PM         19       1       2/5/2024 4:17 PM	14	3			2/12/2024 8:45 PM
17     2       18     3       19     1       2/6/2024 11:49 AM       2/5/2024 7:03 PM       2/5/2024 4:17 PM	15	1			2/7/2024 2:43 PM
18     3       19     1       2/5/2024 7:03 PM       2/5/2024 4:17 PM	16	3			2/7/2024 7:02 AM
19 1 2/5/2024 4:17 PM	17	2			2/6/2024 11:49 AM
	18	3			2/5/2024 7:03 PM
20 5 2/5/2024 8:19 AM	19	1			2/5/2024 4:17 PM
	20	5			2/5/2024 8:19 AM

21	5	2/5/2024 8:16 AM
22	2	2/5/2024 6:09 AM
23	3	2/4/2024 9:30 PM
24	3	2/4/2024 8:18 PM
25	4	2/4/2024 8:17 PM
26	3	2/4/2024 4:51 PM
27	5	2/4/2024 4:46 PM
28	3	2/4/2024 3:38 PM
29	3	2/4/2024 3:24 PM
30	1	2/4/2024 3:09 PM
31	5	2/4/2024 3:07 PM
32	3	2/4/2024 2:33 PM
33	3	2/4/2024 2:24 PM
34	3	2/4/2024 1:54 PM
35	3	2/4/2024 1:05 PM
36	1	2/4/2024 12:43 PM
37	3	2/4/2024 12:13 PM
38	5	2/4/2024 12:12 PM
39	1	2/4/2024 11:38 AM
40	3	2/4/2024 11:09 AM
41	3	2/4/2024 10:59 AM
42	4	2/4/2024 10:36 AM
43	3	2/4/2024 10:20 AM
44	3	2/4/2024 10:05 AM
45	3	2/4/2024 9:59 AM
46	2	2/4/2024 9:57 AM
47	3	2/4/2024 9:56 AM
48	1	2/4/2024 9:50 AM
49	3	2/4/2024 9:43 AM
50	1	2/4/2024 9:39 AM
51	1	2/4/2024 9:39 AM
52	3	2/4/2024 9:32 AM
53	1	2/4/2024 9:30 AM
54	1	2/3/2024 2:47 PM
55	3	1/29/2024 4:29 PM
56	3	1/20/2024 9:14 PM
57	1	1/18/2024 8:15 PM
58	1	1/17/2024 9:01 AM

		4/4=/000 4 0 0= 444
59	3	1/17/2024 8:27 AM
60	3	1/11/2024 9:52 PM
61	1	1/8/2024 8:22 AM
62	2	1/7/2024 7:49 PM
63	4	1/7/2024 9:44 AM
64	3	1/5/2024 4:48 PM
65	5	12/30/2023 8:52 PM
66	1	12/29/2023 2:31 PM
67	1	12/18/2023 11:34 AM
68	3	12/14/2023 7:13 PM
69	5	12/2/2023 2:49 PM
70	5	12/1/2023 9:11 PM
71	1	11/27/2023 12:20 PM
72	1	11/25/2023 10:14 AM
73	3	11/20/2023 7:29 PM
74	4	11/13/2023 8:17 PM
75	3	11/1/2023 10:06 AM
76	2	10/31/2023 5:24 PM
77	3	10/31/2023 2:23 PM
78	3	10/30/2023 5:23 PM
79	1	10/29/2023 3:49 PM
80	4	10/28/2023 4:58 PM
81	2	10/28/2023 1:17 PM
82	3	10/28/2023 8:19 AM
83	3	10/27/2023 6:58 PM
84	2	10/27/2023 5:42 PM
85	4	10/26/2023 9:49 PM
86	1	10/26/2023 9:02 PM
87	5	10/26/2023 5:56 PM
88	4	10/26/2023 4:05 PM
89	3	10/13/2023 10:50 PM
90	1	10/9/2023 7:40 PM
91	3	10/5/2023 6:08 PM
92	3	9/29/2023 2:03 PM
93	3	9/29/2023 11:37 AM
94	1	9/28/2023 3:50 PM
95	5	9/28/2023 12:57 PM
96	4	9/28/2023 11:13 AM

97	3	9/28/2023 9:49 AM
98	3	9/28/2023 9:24 AM
99	3	9/27/2023 9:48 PM
100	3	9/27/2023 9:33 PM
101	3	9/27/2023 7:45 PM
102	5	9/27/2023 7:25 PM
103	3	9/27/2023 6:18 PM
104	3	9/27/2023 5:22 PM
105	3	9/27/2023 5:17 PM
106	1	9/27/2023 4:40 PM
107	3	9/27/2023 4:37 PM
108	1	9/27/2023 3:42 PM
109	3	9/27/2023 3:24 PM
110	3	9/27/2023 3:04 PM
111	3	9/27/2023 3:03 PM
112	1	9/27/2023 2:58 PM
113	3	9/27/2023 2:41 PM
114	1	9/25/2023 11:22 AM
115	3	9/24/2023 8:50 PM
116	3	9/23/2023 8:09 AM
117	1	9/22/2023 9:56 AM
118	3	9/20/2023 1:36 PM
119	4	9/20/2023 11:10 AM
120	4	9/19/2023 10:25 AM
121	3	9/19/2023 8:03 AM
122	3	9/18/2023 5:30 PM
123	3	9/18/2023 2:44 PM
124	2	9/18/2023 1:20 PM
125	5	9/16/2023 5:58 PM
126	1	9/16/2023 12:45 PM
127	3	9/16/2023 8:08 AM
128	3	9/15/2023 10:20 PM
129	3	9/15/2023 8:06 PM
130	2	9/15/2023 4:26 PM
131	3	9/15/2023 9:29 AM
132	5	9/12/2023 4:34 PM
133	3	9/12/2023 9:39 AM
134	1	9/12/2023 8:58 AM

135	1	9/10/2023 3:34 PM
136	3	9/9/2023 8:38 PM
137	1	9/8/2023 10:53 PM
138	3	9/8/2023 1:24 PM
139	3	9/8/2023 8:57 AM
140	3	9/8/2023 8:29 AM
141	4	9/8/2023 8:17 AM
142	5	9/8/2023 8:02 AM
143	3	9/8/2023 7:52 AM
144	3	9/8/2023 7:44 AM
145	4	9/8/2023 7:02 AM
146	3	9/8/2023 5:14 AM
147	1	9/7/2023 1:23 PM
148	1	8/29/2023 8:17 AM
149	3	8/28/2023 2:24 PM
150	3	8/28/2023 1:41 PM
151	3	8/23/2023 12:34 PM
152	3	8/23/2023 5:45 AM
153	3	8/19/2023 12:27 PM
154	3	8/16/2023 6:27 PM
155	5	8/16/2023 2:59 PM
156	1	8/14/2023 8:33 AM
157	3	8/8/2023 7:24 PM
158	2	8/7/2023 11:23 PM
159	4	8/7/2023 12:55 PM
160	1	8/5/2023 11:43 AM
161	5	8/3/2023 2:05 PM
162	3	7/31/2023 7:02 PM
163	3	7/31/2023 4:09 PM
164	1	7/29/2023 10:09 AM
165	3	7/28/2023 12:05 AM
166	5	7/27/2023 1:16 PM
167	3	7/27/2023 1:15 PM
168	3	7/27/2023 1:10 PM
169	3	7/27/2023 1:09 PM
170	3	7/27/2023 11:57 AM
171	5	7/26/2023 1:00 PM
172	1	7/21/2023 3:17 PM

173	4	7/20/2023 7:27 PM
174	2	7/20/2023 7:21 PM
175	1	7/19/2023 7:31 AM
176	3	7/18/2023 7:27 AM
177	3	7/17/2023 1:20 PM
178	5	7/16/2023 8:09 PM
179	5	7/16/2023 7:41 PM
180	3	7/15/2023 7:49 AM
181	1	7/14/2023 9:09 PM
182	3	7/14/2023 7:35 PM
183	5	7/14/2023 12:01 PM
184	3	7/14/2023 10:52 AM
185	3	7/14/2023 7:59 AM
186	1	7/13/2023 8:17 PM
187	1	7/13/2023 1:41 PM
188	3	7/13/2023 1:28 PM
189	4	7/13/2023 9:32 AM
190	1	7/12/2023 8:57 PM
191	4	7/12/2023 7:16 PM
192	3	7/12/2023 2:22 PM
193	2	7/12/2023 2:21 PM
194	5	7/12/2023 1:47 PM
195	1	7/12/2023 12:49 PM
196	2	7/12/2023 10:43 AM
197	2	7/12/2023 9:59 AM
198	1	7/12/2023 9:31 AM
199	4	7/12/2023 9:00 AM
200	1	7/12/2023 8:41 AM
201	1	7/12/2023 8:39 AM
202	4	7/12/2023 8:15 AM
203	3	7/12/2023 8:01 AM
204	3	7/11/2023 9:59 PM
205	2	7/11/2023 9:38 PM
206	5	7/11/2023 8:09 PM
207	4	7/11/2023 7:46 PM
208	5	7/11/2023 6:03 PM
209	3	7/11/2023 5:54 PM
210	1	7/11/2023 5:54 PM

211	1	7/11/2023 5:16 PM
212	1	7/11/2023 4:43 PM
213	3	7/11/2023 4:40 PM
214	5	7/11/2023 4:32 PM
215	1	7/11/2023 4:23 PM
216	2	7/11/2023 4:14 PM
217	2	7/11/2023 3:23 PM
218	3	7/11/2023 2:54 PM
219	1	7/11/2023 2:42 PM
220	3	7/11/2023 2:18 PM
221	1	7/11/2023 1:58 PM
222	1	7/11/2023 1:51 PM
223	3	7/11/2023 1:40 PM
224	1	7/11/2023 1:02 PM
225	5	7/11/2023 1:01 PM
226	5	7/11/2023 12:41 PM
227	4	7/11/2023 12:17 PM
228	4	7/11/2023 12:07 PM
229	1	7/11/2023 11:45 AM
230	3	7/11/2023 11:44 AM
231	3	7/11/2023 11:11 AM
232	3	7/11/2023 11:00 AM
233	5	7/11/2023 10:57 AM
234	4	7/11/2023 10:47 AM
235	4	7/11/2023 10:31 AM
236	5	7/11/2023 10:16 AM
237	1	7/11/2023 10:07 AM
238	3	7/11/2023 9:55 AM
239	3	7/11/2023 9:43 AM
240	4	7/11/2023 9:42 AM
241	3	7/11/2023 9:42 AM
242	3	7/11/2023 9:30 AM
243	3	7/11/2023 9:24 AM
244	3	7/11/2023 9:17 AM
245	1	7/11/2023 9:10 AM
246	1	7/11/2023 8:57 AM
247	1	7/11/2023 8:53 AM
248	4	7/11/2023 8:52 AM

249	1	7/11/2023 8:50 AM
250	3	7/11/2023 8:46 AM
251	1	7/11/2023 8:45 AM
252	4	7/11/2023 8:44 AM
253	2	7/11/2023 8:44 AM
254	1	7/11/2023 8:44 AM
255	4	7/11/2023 8:42 AM
256	3	7/11/2023 8:39 AM
257	3	7/11/2023 8:38 AM
258	2	7/11/2023 8:36 AM
259	3	7/11/2023 8:33 AM
260	4	7/11/2023 8:32 AM
261	1	7/11/2023 8:32 AM
262	3	7/11/2023 8:31 AM
263	4	7/11/2023 8:31 AM
264	4	7/11/2023 8:30 AM
265	4	7/11/2023 8:26 AM
266	3	7/11/2023 8:24 AM
267	3	7/11/2023 8:24 AM
268	3	7/11/2023 8:23 AM
269	4	7/7/2023 3:16 PM
270	4	7/5/2023 8:44 PM
271	2	7/5/2023 7:55 PM
272	2	7/2/2023 10:02 PM
273	3	6/30/2023 8:56 AM
274	3	6/30/2023 7:20 AM
275	5	6/29/2023 8:08 PM
276	1	6/29/2023 5:01 PM
277	2	6/29/2023 3:14 PM
278	3	6/29/2023 1:52 PM
279	3	6/29/2023 12:57 PM
280	4	6/29/2023 12:47 PM
281	1	6/29/2023 12:39 PM
282	1	6/29/2023 12:36 PM
283	3	6/28/2023 1:40 PM
284	1	6/28/2023 12:00 AM
285	1	6/27/2023 11:03 PM
286	5	6/27/2023 10:24 PM

287	2	6/27/2023 6:59 PM
288	3	6/27/2023 5:59 AM
289	4	6/27/2023 5:13 AM
290	3	6/26/2023 9:34 PM
291	4	6/26/2023 9:26 PM
292	2	6/26/2023 8:56 PM
293	4	6/26/2023 8:00 PM
294	3	6/26/2023 6:52 PM
295	3	6/26/2023 5:22 PM
296	2	6/26/2023 4:58 PM
297	3	6/26/2023 4:17 PM
298	5	6/26/2023 4:07 PM
299	3	6/26/2023 1:39 PM

## Q44 Please note any additional recreational trends or facilities you feel are needed in the Township.

Answered: 62 Skipped: 369

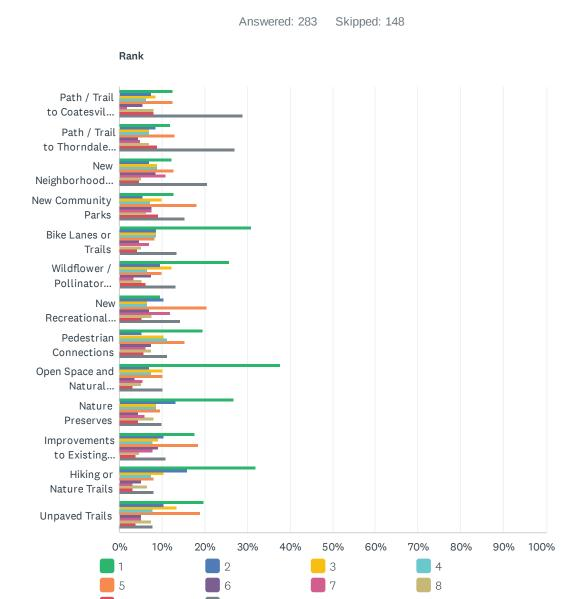
#	RESPONSES	DATE
1	a few outdoor fitness stations within the park along the trails maybe a sign with information about the history of the land before it was a park (ex: farm, chainsaw business, bomb shelter) or types for trees, plants and wildlife within the park	2/12/2024 8:45 PM
2	More social interaction programs for isolated seniors and those seniors without families or support group.	2/5/2024 4:17 PM
3	You need a way to bring income to the township. A small 9 hole golf course would allow you to charge players a fee to play and would create income. Everything should not be free. You make everything free you'll see a problem in the crime rate.	2/5/2024 8:16 AM
4	I feel some basketball courts, a couple of tennis courts (with a practice backboard) would be great. Basketball courts were part of the original plan as I recall.	2/4/2024 8:18 PM
5	Woodlands, gardens.	2/4/2024 4:51 PM
6	Why do we need these things suppose to be rural two not a city. There is the Y and other clubs golf courses if people want those activities. Being on a fixed income I don't want tax dollars going for pickle ball or other u needed things if people want a puckel ball court they can pay to have installed or a fee charged to use why do all residents have to pay increase in taxes for 10% of residents to use.	2/4/2024 3:41 PM
7	basketball leagues for seniors	2/4/2024 3:07 PM
8	What we need is a park on the east side of the towns, where the population continues to grow.	2/3/2024 2:47 PM
9	fitness course	1/20/2024 9:14 PM
10	Basketball courts	1/18/2024 8:15 PM
11	In-line hockey rink that can be flooded in the winter.	1/17/2024 9:01 AM
12	Hockey or skating rink would be nice! Also, a connected trail system between communities and parks.	1/17/2024 8:27 AM
13	Stargazing!! More music events! What is happening with South Brandywine Schoolwould make a great rec center!!	1/11/2024 9:52 PM
14	Dog park at east fallowfield park	1/4/2024 10:46 PM
15	Recreational activities that cause a downward trend in taxation will be beneficial. It is unnecessary to look for ways to increase expenditures with new facilities that will benefit the few, when decreased taxation will benefit all.	11/27/2023 12:20 PM
16	The playground at EF park is outdated and not well suited for younger children. It's too high and dangerous. We also need more equipment like Shadyside Park has	11/1/2023 10:06 AM
17	My highest priority is preservation of natural areas that can be accessed by the public, and where they are connected to one another. As far as I know the only natural area that is protected by the township and accessible is East Fallowfield Community Park. It would be a much nicer place to live if we had other such natural area passive recreation parks. I hope the Township has this on their radar.	10/31/2023 2:23 PM
18	Swimming pool	10/27/2023 6:58 PM
19	much better accessibility to park and kayak on the west branch of the brandywine. Also hiking and walking along that lovely stretch that is often trashed. Need to stop coateville city trash from washing into the creek. we kayak there and there is nowhere to park a car for drop off or	10/26/2023 9:02 PM

pickup, even though the stretch is included in statewide kayak water guides and rating difficult-a great attraction to kayakers, canoers, fishers, and hikers and there is little access.

	-a great attraction to kayakers, carbers, fishers, and filkers and there is little access.	
20	Nothing more. There are more than enough options close by.	10/9/2023 7:40 PM
21	Tennis courts	9/29/2023 2:03 PM
22	The existing park is not located for all residents, it is bias toward the huge development closest to South Coatesville which is not ideal for my neighborhood	9/27/2023 7:18 PM
23	I think we have pretty good space already, we just need to be able to access it without driving to it a safe place to walk and bike along Strasburg Road.	9/27/2023 2:58 PM
24	Bikers and walkers need somewhere to go other than the blind curves in east fallowfield. Sometimes it is danergous just to drive down Mortonville or S Caln having to swerve out of the lane of travel into oncoming traffic to avoid these individuals. There should be plenty of sidewalks and neighborhoods for these groups to use as well as parks. It has only gotten worse over the last five years	9/27/2023 2:43 PM
25	When considering pickle ball, the noise is an issue, whether it is a trend that will last (injury) vs investment needed to support. Anything for teens should be seen through the lens that they are not interacting b/c of screen time, and new rec is going to change that.	9/20/2023 1:36 PM
26	Overall, more bike lanes and parks are needed. hiking and biking Trails would be great and don't need to be paved. Water access by the modena yard site would be ideal for kayaking.	9/19/2023 10:25 AM
27	Dog park	9/9/2023 8:38 PM
28	Please keep East Fallowfield rural country living Those looking for continuous activities should elect to live in more populous area. Taxes are becoming over whelming in this area. The community park is adequate do not need parks game areas all thru the township. Schools provide sports for children. No interest in sidewalks street lights why I moved to the country.	9/8/2023 10:53 PM
29	huge community swimming pool with toddler pool	9/8/2023 8:29 AM
30	Basketball courts, tennis courts	9/8/2023 5:14 AM
31	I think you need to just focus on what you already have and keep in that safe for the people that want to use it because clearly you're stuff can't keep it clean and presentable as it is	9/1/2023 7:50 PM
32	No stealing of private property, eradicate developers	8/29/2023 8:17 AM
33	Most people in the township have yards or ability to play at home, maintaining equipment and/or specialty sports facilities/fields are a huge expense. Just because we don't have it, doesn't mean we need it.	8/28/2023 1:41 PM
34	Walking hiking trails connecting to other trails and open spaces please.	8/19/2023 12:27 PM
35	need shade over the playground equipment, the midday sun makes it nearly impossible for kids to slide of sit on equipment during the summer months	8/8/2023 7:24 PM
36	East Fallowfield needs a swimming pool for our township residents	7/31/2023 7:02 PM
37	Love the yard games idea. Cross generational. Family activities & doesn't require \$\$\$.	7/29/2023 10:09 AM
38	Tennis ?	7/27/2023 1:15 PM
39	Please stop all this. No need to add anything more to this township; taxes are high enough AND already we are looking at an unneeded new Township Building.	7/19/2023 7:31 AM
40	Open Dog park	7/14/2023 7:59 AM
41	Connected biking trails	7/12/2023 9:59 AM
42	Prefer East Fallowfield states a rural area amusement not needed only increases taxes which are already getting unattainable for residents. If you want all kind of faculties should stay in a city area	7/12/2023 8:39 AM
43	Outdoor swimming pool	7/12/2023 8:01 AM
44	Community pool	7/11/2023 4:40 PM

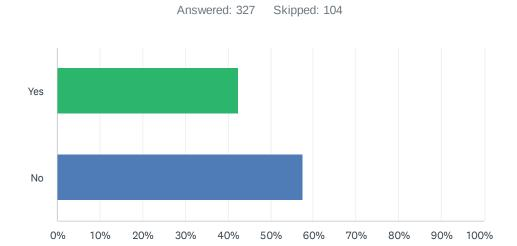
45	Lets purchased the East Fallowfield Elementary School for more office space and recreation area. And by the way the residents of East Fallowfield Twp at that TIME built the school.	7/11/2023 4:23 PM
46	Off road atv and dirtbike tracks. There are dirt bikers that go up and down the streets illegally because they have no where to enjoy their hobby.	7/11/2023 4:14 PM
47	None that haven't been listed here repeatedly	7/11/2023 12:17 PM
48	A park for all ages of children to play in Brook Crossing. Child play in the streets.	7/11/2023 9:30 AM
49	Tennis , baseball ,soft ball,soccer, field hockey, lacrosse	7/11/2023 9:17 AM
50	Stop catering to families only - you have older residents that want to enjoy the outdoors without being bothered by the noise and chaos!	7/11/2023 8:57 AM
51	More hiking, kayaking	7/11/2023 8:44 AM
52	Woodedtrails	7/11/2023 8:39 AM
53	Swimming pool	7/11/2023 8:36 AM
54	Dog park, ideally two fenced in spaces with one large square area (.75 acres) and one smaller square area (.25 acres) that are consistently mowed and stocked with doggie bags. The entrance should include a gate to a small enclosure with another gate to get into the park (should need to go through two gates to get in and out to avoid dogs getting loose). Any obstacle course like toys you're willing to throw in would be great too. I believe the large open field between Doe Run Rd, Buck Run Rd and Strasburg Rd is ideally suited for a simple gravel parking area and dog park.	7/11/2023 8:32 AM
55	Swimming pool Volleyball court Basketball court	7/11/2023 8:31 AM
56	Enclosed Dog Park	7/7/2023 3:16 PM
57	ADA playground, canopy over play area, weed free surface on playground, new swings and more of them, including an ADA swing and more ADA eguipment. Also would love to have fitness stations along the paved trails.	6/29/2023 8:08 PM
58	The recreation of fishing is hugely popular among young children, teens and adults. The pond at the park is in dismal shape and needs to be cleaned, so that people may enjoy that aspect of the park and not to mention that our wildlife may continue to rely on the pond as a water source.	6/29/2023 3:14 PM
59	Would like to see a fenced in dog park and the Township needs a new building.	6/29/2023 12:57 PM
60	Tennis courts that are actually open to play on.	6/28/2023 12:00 AM
61	Keep the township family friendly do not make it city like	6/26/2023 8:56 PM
62	Bike trails	6/26/2023 8:00 PM

# Q45 Please rank the top 10 priorities that you feel East Fallowfield Township should focus on in the parks and open space plan. (1 = High Priority, 10 = Low Priority)



Rank											
	1	2	3	4	5	6	7	8	9	10	TOTAL
Path / Trail to Coatesville Station	12.50% 25	7.50% 15	8.50% 17	6.50% 13	12.50% 25	5.50% 11	2.00%	8.00% 16	8.00% 16	29.00% 58	200
Path / Trail to Thorndale Station	12.00% 24	8.50% 17	7.00% 14	7.00% 14	13.00% 26	4.50% 9	5.00% 10	7.00% 14	9.00% 18	27.00% 54	200
New Neighborhood Parks	12.26% 26	7.08% 15	8.96% 19	8.96% 19	12.74% 27	8.49% 18	10.85% 23	5.19% 11	4.72% 10	20.75% 44	212
New Community Parks	12.73% 28	5.45% 12	10.00% 22	7.27% 16	18.18% 40	7.73% 17	7.73% 17	6.36% 14	9.09%	15.45% 34	220
Bike Lanes or Trails	30.96% 74	8.79% 21	8.79% 21	8.79% 21	8.37% 20	4.60% 11	7.11% 17	5.02% 12	4.18% 10	13.39% 32	239
Wildflower / Pollinator Meadows	25.73% 62	9.54%	12.45% 30	6.64%	9.96% 24	7.47% 18	3.32%	5.39% 13	6.22% 15	13.28% 32	241
New Recreational Programming	9.52% 20	10.48% 22	6.67% 14	6.67% 14	20.48%	7.14% 15	11.90% 25	7.62% 16	5.24% 11	14.29% 30	210
Pedestrian Connections	19.65% 45	5.24% 12	10.48% 24	11.35% 26	15.28% 35	7.42% 17	6.11% 14	7.42% 17	5.68%	11.35% 26	229
Open Space and Natural Resources Preservation	37.65% 96	7.06%	10.20%	7.45% 19	10.20%	3.53%	5.49% 14	5.10%	3.14%	10.20% 26	255
Nature Preserves	26.80% 67	13.20% 33	8.80% 22	8.80% 22	9.60% 24	4.40% 11	6.00% 15	8.00% 20	4.40% 11	10.00% 25	250
Improvements to Existing Facilities	17.75% 41	10.39% 24	9.09% 21	7.79% 18	18.61% 43	9.09%	7.79% 18	4.76% 11	3.90%	10.82% 25	231
Hiking or Nature Trails	31.91% 82	15.95% 41	10.51% 27	7.39% 19	8.17% 21	5.06% 13	3.11%	6.61% 17	3.11%	8.17% 21	257
Unpaved Trails	19.91% 46	10.39% 24	13.42% 31	7.79% 18	19.05% 44	5.19% 12	5.19% 12	7.36% 17	3.90%	7.79% 18	231

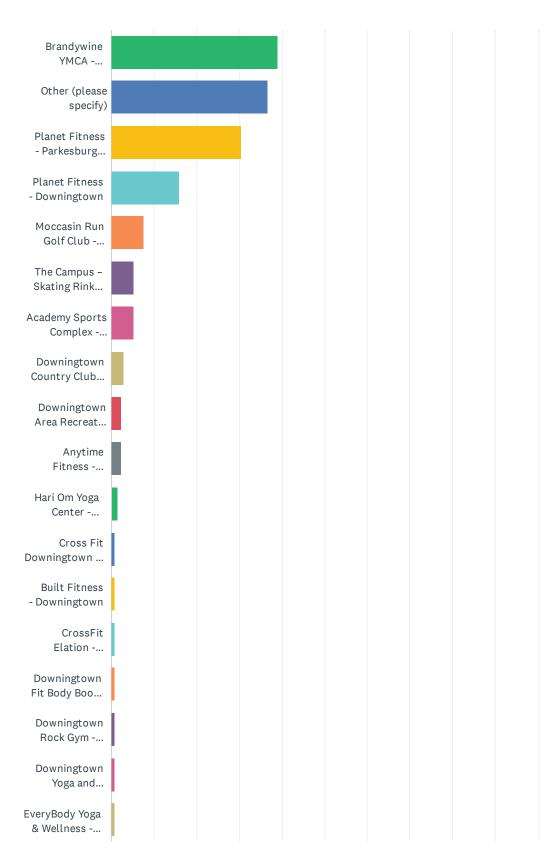
# Q46 Do you visit private gyms or workout centers for fitness or recreational purposes?



ANSWER CHOICES	RESPONSES	
Yes	42.51%	139
No	57.49%	188
TOTAL		327

### Q47 Which private recreational providers do you or members of your household belong to and / or utilize? (Please check all that apply)







ANSWER CHOICES	RESPONSES	i
Brandywine YMCA - Coatesville	38.93%	51
Other (please specify)	36.64%	48
Planet Fitness - Parkesburg Shopping Center	30.53%	40
Planet Fitness - Downingtown	16.03%	21
Moccasin Run Golf Club - Atglen	7.63%	10
The Campus – Skating Rink - Downingtown	5.34%	7
Academy Sports Complex - Thorndale	5.34%	7
Downingtown Country Club - Downingtown	3.05%	4
Downingtown Area Recreation Consortium	2.29%	3
Anytime Fitness - Thorndale	2.29%	3
Hari Om Yoga Center - Downingtown	1.53%	2
Cross Fit Downingtown - Coatesville	0.76%	1
Built Fitness - Downingtown	0.76%	1
CrossFit Elation - Downingtown	0.76%	1
Downingtown Fit Body Boot Camp - Downingtown	0.76%	1
Downingtown Rock Gym - Downingtown	0.76%	1
Downingtown Yoga and Meditation Center - Svaroopa Vidya Ashram - Downingtown	0.76%	1
EveryBody Yoga & Wellness - Downingtown	0.76%	1
Marino's Fitness - Downingtown	0.76%	1
Society Boxing and Fitness - Downingtown	0.76%	1
Odyssey Karate - Thorndale	0.76%	1
Ash Park Pool - Coatesville	0.00%	0
Pilates Body Center, Inc Coatesville	0.00%	0
Align Fitness Downingtown LLC - Downingtown	0.00%	0
Applecross Pool and Gym - Downingtown	0.00%	0
Cross Fit Rock Solid - Downingtown	0.00%	0
David Fuller Karate - Downingtown	0.00%	0
Total Respondents: 131		

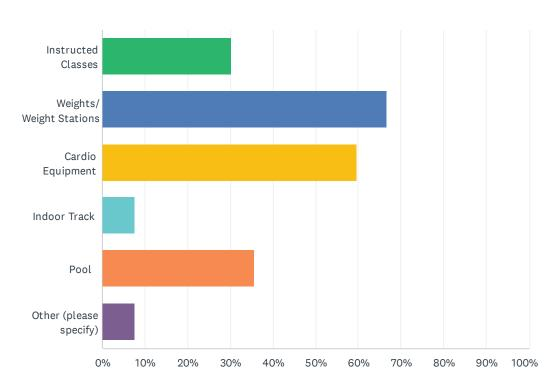
#	OTHER (PLEASE SPECIFY)	DATE
1	Orange lotus yoga and fitness	2/19/2024 7:27 AM
2	Honeybrook Golf; F45 Lionville	2/17/2024 12:49 PM
3	Maxx Fitness	2/6/2024 11:50 AM
4	Summit	2/5/2024 8:16 AM

5	Gage strength training	2/5/2024 6:10 AM
6	Senior Softball in Downingtown at United Sports	2/4/2024 9:33 PM
7	Lionville YMCA	2/4/2024 4:52 PM
8	Thorndale fitness	2/4/2024 3:39 PM
9	Personal trainer	2/4/2024 11:00 AM
10	united sports WC	2/4/2024 10:35 AM
11	Coatesville Country Club, Alpha Flight	2/4/2024 9:33 AM
12	Club pilates	1/18/2024 8:16 PM
13	Coatesville Country Club	1/17/2024 8:28 AM
14	United sports	1/7/2024 7:51 PM
15	LA Fitness Downingtown	12/29/2023 2:33 PM
16	LA Fitness Downingtown	10/13/2023 10:51 PM
17	Minch Park-Parkesburg for Pickle ball	9/28/2023 12:58 PM
18	Kennett YMCA	9/27/2023 7:19 PM
19	LA Fitness, Downingtown	9/27/2023 4:38 PM
20	USTC	9/27/2023 3:43 PM
21	personal teainet	9/27/2023 3:00 PM
22	Planet Fitness Parkesburg	9/27/2023 2:59 PM
23	La Fitness	9/18/2023 5:32 PM
24	United Sports	9/18/2023 1:21 PM
25	work gym	9/15/2023 8:07 PM
26	YMCA	9/9/2023 8:39 PM
27	Nunya	9/1/2023 7:50 PM
28	Planet Fitness - Parkesburg	8/28/2023 1:42 PM
29	LA Fitness Downingtown	7/26/2023 1:01 PM
30	West Bradford youth	7/19/2023 7:32 AM
31	United sports, iCore	7/18/2023 7:28 AM
32	Coatesville Country Club	7/12/2023 10:00 AM
33	ACAC west chester	7/12/2023 8:41 AM
34	Yoga parkesburg	7/12/2023 8:40 AM
35	VA hospital	7/11/2023 8:45 AM
36	Coatesville Country Club, Coatesville; Ice Line, West Chester; LA Fitness, Downingtown	7/11/2023 8:34 AM
37	YMCA Kennett Square	7/11/2023 8:32 AM
38	Aloha Flight, Coatesville Country Club	7/11/2023 8:31 AM
39	Planet Fitness Parkesburg	7/11/2023 8:28 AM
40	Ascend Flow Arts Aerial Acrobatics in Wilmington	7/11/2023 8:25 AM
41	Anytime Fitness in Hockessin DE	7/7/2023 3:17 PM
42	YMCA	6/30/2023 7:21 AM

43	Hockessin Athletic Center	6/29/2023 12:49 PM
44	Planet fitness parksburg	6/29/2023 12:37 PM
45	United Sports	6/26/2023 9:36 PM
46	Jennersville ymca	6/26/2023 8:56 PM
47	F45 Lionville; Honeybrook Golf Course	6/26/2023 6:53 PM
48	shorty muscle gym	6/26/2023 1:40 PM

### Q48 What do you primarily take advantage of at private recreational providers?





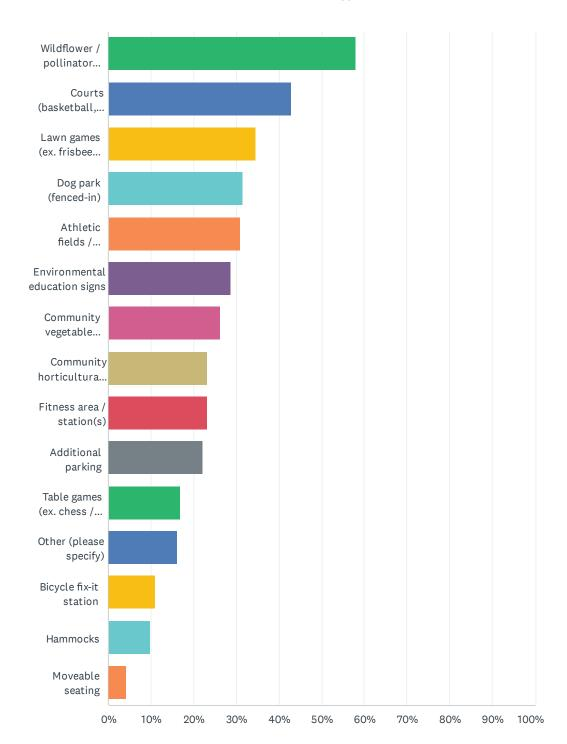
ANSWER CHOICES	RESPONSES	
Instructed Classes	30.23%	39
Weights/ Weight Stations	66.67%	86
Cardio Equipment	59.69%	77
Indoor Track	7.75%	10
Pool	35.66%	46
Other (please specify)	7.75%	10
Total Respondents: 129		

#	OTHER (PLEASE SPECIFY)	DATE
1	indoor soccer fields	10/27/2023 6:59 PM
2	Pickle ball courts inside/ outside	9/28/2023 12:58 PM
3	Sports/exercise	9/27/2023 3:43 PM
4	Self-defense	9/1/2023 7:50 PM
5	Pickleball	7/27/2023 1:16 PM
6	Golf	7/12/2023 10:00 AM
7	Yoga	7/12/2023 8:40 AM

8	Walking trails	7/11/2023 9:56 AM
9	yoga	7/11/2023 8:32 AM
10	Golf	7/11/2023 8:31 AM

# Q49 What facilities should be added at East Fallowfield Township Park? (Please check all that apply)



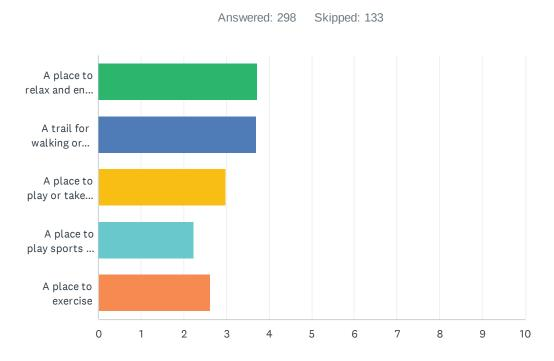


ANSWE	R CHOICES	RESPONSES	
Wildflow	er / pollinator meadow	58.05%	173
Courts (b	pasketball, tennis, pickleball, etc.)	42.95%	128
Lawn gai	mes (ex. frisbee / cornhole)	34.56%	103
Dog park	(fenced-in)	31.54%	94
Athletic 1	rields / multipurpose fields (baseball, soccer, football, etc.)	30.87%	92
Environn	nental education signs	28.86%	86
Commun	ity vegetable garden	26.17%	78
	ity horticultural garden	23.15%	69
	area / station(s)	23.15%	69
	al parking	22.15%	66
		16.78%	50
	mes (ex. chess / checkers)		
Other (pl	ease specify)	16.11%	48
Bicycle f	ix-it station	11.07%	33
Hammoo	ks	9.73%	29
Moveable	e seating	4.36%	13
Total Res	spondents: 298		
#	OTHER (PLEASE SPECIFY)	DATE	
1	No pickleball	2/15/2024 12:26 AM	Л
2	History of land and township	2/12/2024 8:51 PM	
3	Rest Rooms	2/7/2024 2:46 PM	
4	benches, seating	2/4/2024 8:20 PM	
5	shade trees!!!!!!!	2/4/2024 4:54 PM	
6	Swimming pool	1/18/2024 8:19 PM	
7	Hockey rink	1/17/2024 10:01 AM	Л
8	Nothing, stop spending our tax dollars	1/8/2024 8:26 AM	
9	made suggestion several times to allow parking in lower field(Strasburg, 82) to allow people who want to walk, walk dogs to park there	12/14/2023 7:17 PM	Л
10	Nothing.	11/27/2023 12:21 F	M
11	New playground equipment	11/1/2023 10:08 AM	Л
12	I would really like to see the forest at EFCP have a management plan. It is a very nice woodlot ecologically-speaking but is slowly being invaded by non-native plants that will continue to degrade the woodland over time. Some of this would be fairly easy to do with a volunteer group. I have extensive experience with ecological management, and would be able to advise on this, or help run a small volunteer crew. The issues are mainly Oriental Bittersweet vines that are impacting trees, as well as a number of asian woody shrubs that are commonly found in the area. It is a small woodlot, and would not be a monstrous undertaking to work on reducing these introduced invasive plants.	10/31/2023 2:30 PM	Л
13	lap pool	10/27/2023 7:07 PM	Л

14	better maps and signage for the trails and better security and safety	10/26/2023 9:11 PM
15	None	10/9/2023 7:42 PM
16	More areas of shade	9/27/2023 7:48 PM
17	NoneI don't use it because it is for the neighborhood directly adjacent to it and South Coatesville residents	9/27/2023 7:21 PM
18	We all have these things at home if we want them, being a more rural township and not a city.	9/27/2023 3:05 PM
19	biking and hiking trails	9/19/2023 10:28 AM
20	Paved trails to school. Have scouts do env. Eagle Sco	9/18/2023 5:48 PM
21	huge community swimming pool with toddler pool	9/8/2023 8:31 AM
22	Get rid of all the trash, hookers, and druggies first	9/1/2023 7:51 PM
23	Instead of worrying about parks, eradicate the developments that have destroyed the environment	8/29/2023 8:26 AM
24	I like the Park the way it is	8/28/2023 1:46 PM
25	Walking Hiking trails	8/19/2023 12:29 PM
26	water feature- meditation -silent area	8/8/2023 7:27 PM
27	SPLASH PAD	8/7/2023 11:25 PM
28	Restroom access/unlocked	8/5/2023 11:48 AM
29	More bathrooms	7/31/2023 4:12 PM
30	Disc Golf	7/26/2023 1:02 PM
31	Nothing more; dog park? good griefespecially not needed	7/19/2023 7:36 AM
32	Fit trail around the park	7/18/2023 7:29 AM
33	Improvements to the pond / Dennis Run	7/14/2023 12:04 PM
34	I think the current state of the park should be preserved as much as possible. Adding more facilities seems unnecessary.	7/12/2023 10:00 AM
35	Majority of homes have land can place your own garden swing sets hammocks or do lawn games please keep us rural my tax dollars do not need to provide amusement for people	7/12/2023 8:45 AM
36	Longer bike trail1	7/11/2023 10:00 PM
37	The Twp is spending money now if you increase any of these facilities need more money a lot of seniors are living in East Fallowfield Twp Need	7/11/2023 4:34 PM
38	Dirt bike and atv off road track so kids stop driving illegally in the streets	7/11/2023 4:16 PM
39	splash pad	7/11/2023 3:25 PM
40	Splash pad —pool area!	7/11/2023 10:18 AM
41	To much emphasis is put in the park but everyone has to drive there. Let's connect out community and outside communities together via paved trails off the road or along the road	7/11/2023 9:58 AM
42	POOL	7/11/2023 9:43 AM
43	More benches more shaded areas water/ drinking area for both people and dogs	7/11/2023 9:38 AM
44	N/A	7/11/2023 8:47 AM
45	Pool	7/11/2023 8:37 AM
46	Disc golf	7/11/2023 8:30 AM
47	Maintain the pond to healthy standard	6/29/2023 3:18 PM
48	Pool / water play area	6/26/2023 9:37 PM

East Fallowfield Open Space, Recreation & Environmental Resources Plan Update	

# Q50 Rank, 1 through 5, the recreational experience you currently enjoy or would like from East Fallowfield Township Park in order of preference, 1 being your most preferred quality:



	1	2	3	4	5	TOTAL	SCORE
A place to relax and enjoy the outdoors and nature	36.74%	24.24%	21.21%	10.98%	6.82%	264	2.72
	97	64	56	29	18	264	3.73
A trail for walking or jogging	31.88%	34.06%	16.30%	10.14%	7.61%		
	88	94	45	28	21	276	3.72
A place to play or take children to play	24.40%	15.60%	17.60%	18.40%	24.00%		
	61	39	44	46	60	250	2.98
A place to play sports and participate in active recreation	10.53%	9.02%	14.29%	24.81%	41.35%		
	28	24	38	66	110	266	2.23
A place to exercise	6.45%	16.13%	29.03%	30.24%	18.15%		
	16	40	72	75	45	248	2.63

# Q51 What concerns might you have about improvements to East Fallowfield Township Park?

Answered: 116 Skipped: 315

.,		
#	RESPONSES	DATE
1	I do not want to see this township end up overpopulated like Downingtown.	2/17/2024 12:50 PM
2	Congestion and Noise	2/15/2024 2:18 AM
3	Keep it quiet please	2/15/2024 12:26 AM
4	cost; that equal and equitable opportunities are being offered and not just catered to those that are privileged	2/12/2024 8:51 PM
5	Too much in a tight space.	2/5/2024 7:05 PM
6	I like the natural field that's there in the park section. It's low maintenance and can be used for pickup games, individuals to go practice, teams to practice on, people to play with their dogs or just to fly a kite. (I see people using for all of these) I'd hate to see that go. Don't want the park too crowded with more stuff. I don't like that the field that's currently mowed for Weaver is livestock grass instead of a true pollinator/wildflower meadow. I feel like we were told it would be a wild league with mowed paths for walking, but it's mowed more than it should be and seems of benefit to Weaver and not to the residents or our birds and insects. (I apologize if it's not the Weavers who get the grass. I was told that's who it is that benefits.)	2/4/2024 8:27 PM
7	Keep bathroom facilities open for public use. Clean up pond trash. Ensure adequate parking.	2/4/2024 4:54 PM
8	Cost to increase taxes. Taxes are so high probably will have to move. Do not u derstand why activities needed for minority of residents that would use and all of EF has to pay for personally do not use park or attend any of the functions and don't have any neighbors or friends that use but we all get increase in tax to pay for charge a fee to cover whatever people want for the people who want it	2/4/2024 3:45 PM
9	Do not sacrifice nature for sports fields.	2/4/2024 2:35 PM
10	Maintain the beauty of the environment in place while adding recreational activities like tennis and basketball courts	2/4/2024 11:06 AM
11	Not large enough for some things we would like to see and if there were a lot more things to do it might get too crowded	2/4/2024 10:02 AM
12	Safety	2/4/2024 9:59 AM
13	Increased taxes. Taxes are severly high in East Fallowfield, especially for seniors. We cannot afford additional tax burdens.	2/4/2024 9:50 AM
14	I would love to see walking trails from the new elementary school being built to the park. In addition, walking trails to the park along neighboring roads would benefit residents.	2/4/2024 9:35 AM
15	The park is fine. It is very nice. But we need a park in the eastern part of the township.	2/3/2024 2:50 PM
16	I don't want the woods, streams, fields or trails reduced for other purposes. It's wonderful to have open space to walk and observe nature and lots of people enjoy it every day.	2/2/2024 6:40 AM
17	The cost of improvement and effect on taxes.	1/18/2024 8:19 PM
18	You already have enough in the twp. How about you leave what open space you have left alone and stop building unnecessary crap that's only going to cost us tax payers more money to maintain.	1/8/2024 8:26 AM
19	Not taking full advantage of what was previously planned years ago	1/7/2024 7:52 PM
20	I would love to have more safe access to trails and parks. Safer ways to ride my bike on the streets.	12/29/2023 2:34 PM

21	Better recycling program	12/2/2023 2:51 PM
22	Include ADA playground Continue as daylight-only park	12/1/2023 9:14 PM
23	Cost of improvements and ongoing maintenance.	11/27/2023 12:21 PM
24	More shade around walking trails would be nice	11/20/2023 7:31 PM
25	Again the playground should be fixed or a new playground for younger children 2 and younger and also the current one is too high and big for toddlers	11/1/2023 10:08 AM
26	My concerns are ecological management of the woodlands so that it does not become degraded by introduced invasive plants. I would also be interested in any trail improvements. Regarding surveying biodiversity there, I have established EF Park as an eBird Hotspot where birdlife seen at the park has been collated. It can be viewed here: https://ebird.org/hotspot/L6371525.	10/31/2023 2:30 PM
27	Impact on taxes, staffing, historic places being left to erode along with past projects	10/28/2023 1:20 PM
28	Pickelball courts are too loudplease do not add them Dog parks cause dramaplease do not add it Sidewalks are not part of East Fallowfield's Rural communitykeep it rural. Homeowners should not have to agree to "paths" on their property. What people need, is to learn how to swim!	10/27/2023 7:07 PM
29	In your last question you combine sports and active recreation in the same phrase, but they are not necessarily the same thing, surveys should never combine multiple answers into one phrase. So I listed 5 for that one but it is only a 5 because of sports, but active outdoor recreation is a 1 for that onebad survey design! I worry about your question earlier where you ask people to list "10" to mean least interest and "1" for most and people often confuse those. Very early in your survey you have the FIRST response say strongly agree then the next question the FIRST response is strongly disagree. I hope you read over your answers carefully because you are going to have some response error! The biggest concern I have for East Fallowfield is to take care of the Brandywine creek. It is full of trash constantly that floats down from Coatesville esp. after rains. That creek is a gem, and north of Coatesville is a lovely nature space. In East Fallowfield it is block by endless private property and it is hard for people to access it. It is such a darn shame the township didn't invest in access to the creek for public use. My family loves to use the water to hike and fish and kayak and it is just totally blocked off from public use. There is no logical place to park for kayak or canoe drop off or pick up and little access. Such a darn SHAME. And the Brandywine Greenway association is working to try to make a greenway all along the lovely Brandywine Creek branches and the river. SOOOO wish E. Fallowfield would get in on that!	10/26/2023 9:11 PM
30	Nine. It is fine as is.	10/9/2023 7:42 PM
31	Increased motor vehicle traffic	10/5/2023 6:11 PM
32	Whatever improvements are made need to be done with no or minimal increases in taxes.	9/29/2023 11:40 AM
33	What's there hasn't been maintained.	9/28/2023 3:55 PM
34	Cost and affect on taxes	9/28/2023 1:00 PM
35	Tax increases	9/28/2023 9:51 AM
36	Forget the park. Fix the roads!!!!!	9/27/2023 9:49 PM
37	Cost and benefit to residents beyond the adjacent neighborhood	9/27/2023 7:21 PM
38	safe trails for walking	9/27/2023 6:20 PM
39	The "accusable" fishing area was a great idea but due to it being at the bottom of a steep hill someone with a wheelchair would have a hard time getting near it. Improvements need to take into consideration ALL users. People with limited mobility can have trouble just transferring from a vehicle to their chair on gravel. Wheelchairs don't move well in dirt, gravel and grass. Any improvements should take these issues into consideration.	9/27/2023 5:26 PM
40	Over crowding. A hangout for crowds.	9/27/2023 4:24 PM
41	It doesn't need to get too big.	9/27/2023 3:45 PM

42	Imminent domain trying to take by force substantial sections of property from current residents or businesses would be highly frowned upon in our township. The precedent was set in Coatesville for local government to lose that fight in our area, so it's not even worth the township supervisors considering, in my opinion.	9/27/2023 3:05 PM
43	Consistent maintenance of the parks and equipment	9/27/2023 3:04 PM
44	Infringing on the beauty of the natural landscape. Development of an open area becoming a hangout for teens. Teens should have their own center.	9/22/2023 10:06 AM
45	Already noted before.	9/20/2023 1:39 PM
46	that resources might be better spent on a new park	9/19/2023 10:28 AM
47	Have scouts do environmental and other projects for their Eagle Scout requirements	9/18/2023 5:48 PM
48	Need more sports courts and fields	9/15/2023 10:23 PM
49	taxes	9/15/2023 8:08 PM
50	I believe that taxpayer money should NOT go to any substantial upgrades to EFTP. Please do not add anything substantial to the park, it is quite beautiful now and especially not an amphitheater.	9/12/2023 9:05 AM
51	Cost to taxpayers.	9/8/2023 10:58 PM
52	Becoming crowded	9/8/2023 1:26 PM
53	We don't need more pavement and bike lanes in a lot of the areas.we need to maintain the existing roads that have massive erosion and other problems. Many roads are along streams and adding walking/ biking would add additional stress to the environment. East fallowfield is not Exton or even Downingtown. Some of your questions are misleading with the way activities are characterized and difficult to answer the way they are grouped.	9/8/2023 8:07 AM
54	The entire reason I moved here was to enjoy a country setting. While I appreciate wanting to make improvements, I feel that some people are trying to change what many people love about the area. Please preserve the rural feel of EF.	9/8/2023 6:43 AM
55	The East Fallowfield twp does not need to make any changes. We have a community park in place STOP taking natural land to meet the \$ business demands for outsiders and hiding behind the climate and equity agenda. THIS is a SCAM from our very own township members. Wow!	9/7/2023 1:29 PM
56	None. Keep your focus there and keep your claws off of privately owned lands	9/1/2023 7:51 PM
57	Stip stealing land for "open space" and eradicate developers who are are environmental and domestic terrorists who have destroyed East Fallowfield and the surrounding communities. Also you need to stop attacking farmers, Homesteaders and those who grow and raise their own food. Permits for such things, what a disgrace.	8/29/2023 8:26 AM
58	Costly to build/maintain and will only get use for a short time until the next trend comes around.	8/28/2023 1:46 PM
59	parking	8/23/2023 12:36 PM
60	Over crowding the park with too many athletic stations. Please no lights for the park. Leave the park as passive as possible. I enjoy the peace and quiet of the park. Consider the families who live adjacent to the park and the peace and quiet they deserve. Too many athletic stations will bring intruders upon the private property owners. This would cause more policing of the park. This park needs to be kept passive.	8/23/2023 5:56 AM
61	Feasibility for adding more trails and natural spaces for residents to enjoy!	8/19/2023 12:29 PM
62	I wouldn't like to "urbanize" the area. Many of us live in this area because its close to more urban areas, but still holds a rural feel.	8/16/2023 6:49 PM
63	Expense, not evenly available, not maintained	8/5/2023 11:48 AM
64	That they would eliminate the field walking paths that I frequently use to walk my dogs.	8/3/2023 2:07 PM
65	Cost of homeowners taxes, or other fees going higher.	7/31/2023 4:12 PM

66	Sports complex issues-traffic parking-use the middle school if possible for sports fields. Sports will take away from the simple "local park" feel. Keep it simple & let us enjoy the beauty of our township.	7/29/2023 10:14 AM
67	My usual statement begging that grounds maintenance, who do work incredibly hard to maintain roadsides throughout the township and the park, are given the opportunity to become well educated in best practices.	7/27/2023 1:22 PM
68	Please do NOT fill it up with athletic fields or courts. Keep it a natural peaceful outdoor space.	7/27/2023 1:21 PM
69	NO improvements are needed at the expense of taxpayers. In fact, this study is a waste of money. People either move here to enjoy what is here or do not move here at all! This township has been negatively affected by all the families moving into the developments and the current bunch of supervisors tend to think of our taxes as a wish potno fiduciary responsibility whatsoever.	7/19/2023 7:36 AM
70	we don't need more impervious surfaces that cause all kinds of environmental impact. many of the roads are in really bad shape and will only get worse with the extreme weather thats happening. that should be the focus for township money first	7/16/2023 7:46 PM
71	That the township buys more land.	7/16/2023 7:12 PM
72	n/a	7/15/2023 7:51 AM
73	Vandalism / graffiti and light pollution.	7/14/2023 12:04 PM
74	Construction disruptions and habitat destruction. Storm water runoff.	7/13/2023 8:19 PM
75	Overall budget and possible tax increase as a result	7/12/2023 8:58 PM
76	Raising taxes	7/12/2023 2:23 PM
77	Cost and ruining the overall country feel of the park. A big challenge to our township is not becoming the next downingtown which is over-developed and feels more like a city.	7/12/2023 10:00 AM
78	Traffic	7/12/2023 9:03 AM
79	Once again concerts should be if you go you pay majority of residents don't use so tax dollars should not be used park should just be rural natural to sit and enjoy child's play area perfect the way it is. Bathroom facility hood nothing else needed.	7/12/2023 8:45 AM
80	Better walking trails	7/11/2023 6:05 PM
81	Taxes will be raised.	7/11/2023 5:56 PM
82	As the park grows, where is the additional parking going to be	7/11/2023 4:54 PM
83	Needs for more money and with older residents our income will not be able to keep up	7/11/2023 4:34 PM
84	Please some excavate the land and remove the trees. Please build a dirtbike or atv track in- between the trees so kids get off the streets, stay safe, and you preserve nature.	7/11/2023 4:16 PM
85	the liability of a dog park. It would be nice but only if the visitors and their dogs are nice.	7/11/2023 3:25 PM
86	Not ADA accessible. There is a long hill to get to the flat part where activities are held. It's dangerous to navigate for handicapped people to come and go to to the park area and drag a chair. We just don't come to activities because of that	7/11/2023 2:47 PM
87	Security, parking, maintenance	7/11/2023 2:22 PM
88	Cost	7/11/2023 12:45 PM
89	costs and concerns for tax increases	7/11/2023 11:36 AM
90	Increased taxes	7/11/2023 11:01 AM
91	Loss of the "Natural feel" of the area!	7/11/2023 10:18 AM
92	Cost to maintain improvements. mowing, upkeep of sports dedicated spaces, safety features,	7/11/2023 9:46 AM
93	Cost, taxes, increased traffic, vandalism, hang out for teens	7/11/2023 9:44 AM
94	All places should be safe for all persons and especially safe for the children.	7/11/2023 9:39 AM

95	Non residents possibly coming to the park from other jurisdictions causing problems.	7/11/2023 9:28 AM
96	Again, all you focus on is kids and family - not why I'm even wasting my time	7/11/2023 8:58 AM
97	Crime	7/11/2023 8:55 AM
98	Increased traffic	7/11/2023 8:55 AM
99	I would like to see the park remain a passive park, where the community can relax. I would not like to see additional lights, evening activities or structured league games.	7/11/2023 8:53 AM
100	Avoid overloading	7/11/2023 8:47 AM
101	More traffic.	7/11/2023 8:46 AM
102	The rising cost of upkeep, should we be taking on more projects when we're having trouble keeping staff to provide the upkeep for the stuff we've already got. Vandalism.	7/11/2023 8:36 AM
103	More paved, accessible parking with clear signs to parking	7/11/2023 8:35 AM
104	Walking accessibility to get to park from nearby roads.	7/11/2023 8:33 AM
105	Lots of potential - interesting to see what comes out as top priority and what the timeframe for improvements will be.	7/7/2023 3:20 PM
106	Cost	7/5/2023 8:45 PM
107	The pond is un-fishable due to a large amount of accumulated debris.	6/29/2023 8:10 PM
108	Pave the gravel area when you are going from upper area towards the pond	6/29/2023 5:04 PM
109	The lake needs to be cleaned out.	6/29/2023 1:56 PM
110	Traffic and more people	6/29/2023 12:39 PM
111	With additional facilities might come the need for additional parking, expanded bathroom facilities (love the ones that got put in!), and many more people other than just locals that would come. That could also be a plus to local businesses and community building.	6/28/2023 12:05 AM
112	I don't want my taxes to go higher	6/27/2023 10:26 PM
113	Safety while exercising in the park. There are usually cars parked with people just sitting in their cars. This makes me feel unsafe.	6/26/2023 9:30 PM
114	I would like it to remain clean and safe . I don't want sidewalks I like trails and country atmosphere	6/26/2023 8:58 PM
115	Cost	6/26/2023 8:04 PM
116	It needs to stay a country, quiet place.	6/26/2023 6:55 PM

# Q52 If you have any additional comments or ideas, please provide them below.

Answered: 66 Skipped: 365

	PEOPONOTO	D.475
#	RESPONSES	DATE
1	The hay field on the south side of the park parallel to Strasberg rd should be converted to a wildflower/ prairie grass meadow with trails throughout. Having that space people can learn the importance of meadows for wildlife and from an ecological stand point and get to enjoy its beauty. Have weekly events at the park, for example, corn hole tournaments, community soccer games, community flag football games, etc. have people register to play and have a food truck and some music so people from the community can come hang out and spectate.	2/15/2024 5:15 PM
2	Street lights would be niceat least a few here and there.	2/14/2024 2:51 PM
3	make it safer for walking from communities like clearfield lane to the park on bike or walking	2/7/2024 7:05 AM
4	We are in desperate need of safe crosswalks and connecting trails to connect the neighborhoods along west Chester road to the Thorndale west Bradford area So many grants out there to make this happen. Look at east goshen	2/6/2024 11:54 AM
5	Signage for picking up dog poop!!!!	2/5/2024 7:06 PM
6	Add a way to bring money into the township funds.	2/5/2024 8:17 AM
7	I'd like to know if the original park plan is being scrapped. Sounds like it.	2/4/2024 8:28 PM
8	Impossible to walk near my home neighborhood. Busy roads with no shoulders. Lower speed limits on Strasburg Road and Youngsburg Road might mean safer road access for pedestrians.	2/4/2024 4:55 PM
9	I am more in favor of keeping unspoiled, natural areas.	2/4/2024 11:40 AM
10	The lawn space on the current park is very rough and bumpy	1/20/2024 9:23 PM
11	No.	1/18/2024 8:19 PM
12	Please take a look at the original plan for the park and gain ideas off of that. The park could be used for revenue source for the Twp if they had fields for sports use amongst other things	1/7/2024 7:55 PM
13	Thanks for reaching out to the community in order to assess its desires and preferences.	1/5/2024 4:51 PM
14	I would ideally LOVE a neighborhood pool to access for swimming lapswhether indoor or outdoor.	12/29/2023 2:35 PM
15	We need safe neighborhood connectivity in the east side of the township. going to the park is not always convenient or desirable. Bike paths, or bike lanes would be desirable. Crosswalks would be great. The neighborhoods on the west side of the township have a distinct advantage with accessing recreational opportunities. the east side is where the townships is growing. Money needs to be properly allocated to address safety issues and increase/encourage recreational opportunities for these residents.	12/18/2023 11:40 AM
16	We need a better recycling program. Township needs to have weekly recycling pickup.	12/2/2023 2:51 PM
17	Township should be discouraged from taking ownership of brownfield site on Mortonville Road For river access, the adjoining parcel 4706 00630000 should be considered (UPI 47-6-63)	12/1/2023 9:18 PM
18	My greatest concern is ongoing tax burden to the residents of EFT. The township management should be looking at ways to decrease or eliminate taxation instead of creating new expenditures through frivolous recreational projects.	11/27/2023 1:10 PM
19	Before anything is decided, let's take a look at the funding for the initiatives. I have over 34 years experience in the public sector in various roles and teaching public sector at various universities.	11/25/2023 10:16 AM
20	Layton Park includes a key for the tennis courts. You pay the township a fee and then get a	10/31/2023 5:27 PM


	key. This seems to help keep the courts in good condition and is well worth it.	
21	I moved to the Township from the Kennett Square area where I grew up. Kennett seems to have a nice network of trails connecting the town to parks, etc. I would love it if East Fallowfield moved towards acquiring more properties that were designated as passive recreational natural areas, that are connected by a trail network system, or roads that are safe to walk or bicycle between them. Perhaps connecting with parks at other nearby townships.	10/31/2023 2:33 PM
22	Educational signs for both native plants and animals and for historic sights	10/28/2023 1:21 PM
23	Have Coatesville School District work on the South Brandywine property. Plenty of fields in East Fallowfield that are under utilized.	10/27/2023 7:10 PM
24	I have a report that an East Fallowfield resident made a couple years ago documenting the trash in the West Branch Brandywine Creek from Modena to the Canoe Outfitters on Strasburg Road/at Strasburg Bridge, and I would love to share it with you if you want to email me at atthehollow@gmail.com. Also, another big problem is that the Strasburg bridge is so narrow you cannot bike or walk across it—so dangerous. I wish they had a sidewalk alongside that bridge. Thanks for working on these issues East Fallowfield. This area is a gem!	10/26/2023 9:13 PM
25	There is no need to spend money on improving the park or adding sidewalks or walking paths or bike lanes.	10/9/2023 7:42 PM
26	It would be useful to connect as many developments as possible, by way of trails and sidewalks, so that it would allow residents to walk or jog extended lengths, depending upon their interest and abilities. This is an interesting feature that I have observed in the suburbs of Canada.	9/29/2023 2:13 PM
27	Fix the roads!! Get sewer. Public water. Stormwater management	9/27/2023 9:50 PM
28	Pls consider year round restroom. Even if it's Porta potty in colder months.	9/27/2023 7:49 PM
29	Taking away any natural wooded areas will be a detriment to the township. There should be plans to use space that is already allocated to the township first before taking any eminent domain over someone's property.	9/27/2023 2:45 PM
30	Walking parks should have adequate parking. e.g. See East Goshen walking paths - very open with great parking and not near any developments. Perhaps a public restroom and/or water supply (fountain).	9/22/2023 10:14 AM
31	Becoming a link to the Rails to Trails group would be excellent. Would bring commerce to the area.	9/20/2023 1:40 PM
32	It would be great to create safe bike and walking routes that connect existing trails in and around EFT.	9/20/2023 11:14 AM
33	I would think that the plan for taxpayer's money to add any or all of these proposed projects would be an injustice to the people of the township. I would suggest lowering the school taxes and no more developments in the area.	9/12/2023 9:09 AM
34	Don't really understand the need for all the extras to the park keeping it simple is enjoyment	9/8/2023 11:00 PM
35	It would be lovely if there were more trees in the large hayfield or the other open areas of EF park, as it gets very hot walking in these areas, and most activity at the park is during warmer seasons.	9/8/2023 6:45 AM
36	I have concerns with then newly INSTALLED township manager telling me that they're talking about doing something with my property. I can't wait to publicize this if I need to.	9/1/2023 7:53 PM
37	Stop trying to steal private farms and landeradicate developers, get rid of all the developments that have destroyed this area and the environment. Open space was destroyed by government allowing those developers to rape the landthen government wants to charge a tax on storm water. Taxation is theft by the way	8/29/2023 9:11 AM
38	The summer concerts are great, wouldn't mind more things like that, outdoor movie nights etc. Putting in fields or courts for specific sports is not a good use of funds for this area. Keep it as natural as you can.	8/28/2023 1:48 PM
39	none	8/23/2023 12:36 PM
40	I am opposed to too many athletic stations in the park. Please keep this park in its passive	8/23/2023 5:58 AM

state. Respect the homeowners who live next to the park.

	state. Respect the nomeowners who live next to the park.	
41	I would not recommend sidewalks or pathways in residents front yards. Many of the residents of the township are elderly and would not be able to take care of the sidewalks and then would be responsible for the costs of maintaining them. People have chosen to live in a more rural area and I would like to see it maintained that way. We can add more to parks or township owned lands for trails, hiking/Biking/etc. but need to be aware that many people who want more trails, are also complaining about flooding due to rapid growth and decreased pervious ground covering. Adding more (whether its a trail, court, etc.) will continue to add to the problems. If residents have to jump through hoops and spend thousands of dollars for rain water surveys, then we should not be adding anything else to the township that would be an impervious covering. I do think that adding ball fields would be beneficial, they would have limited impact on rain water run off and would increase business for local restaurants and businesses increasing tax revenue slightly.	8/16/2023 6:56 PM
42	We really need a zero depth water park, it gets hot in the summer months and not everyone has access to a pool and running a water hose increases monthly water bill	8/8/2023 7:29 PM
43	Love the summer concerts	7/21/2023 3:20 PM
44	Increase number of Music in the Park Events, have a food truck event, bring back Park Day.	7/20/2023 7:29 PM
45	Do NOT add bike or walking trails along our roads. Maintain current open spaces. Improve the park if you must. Grant money for this nonsense is paid for by US the taxpayers. Why can't our leaders stop spending our money??????	7/19/2023 7:38 AM
46	Township should enter into an intergovernmental purchase from the CADS for East Fallowfield Elementary School for a township office to save an historical piece of our community rather than purchasing 20 acres for a munisipal campus.	7/16/2023 7:16 PM
47	n/a	7/15/2023 7:52 AM
48	Create a nature Preserve of the Township parcel # 47-2-20 with gravel parking lot and bike trail to connect future development in Caln Township, parcel # 39-4-123.3, Southdown Propeties, Inc. owner, to develop Hills At Thorndale Woods. They plan to have a trail very close to our above mentioned parcel. It would be nice to connect the 2, then a path exists to Thorndale Train Station from EFT.	7/14/2023 12:32 PM
49	I did some weeding at the east Fallowfield park around the children playground while there it needed slot of attention. I will continue to do so when I visit there. Hopefully it's helpful. The plant needed water badly	7/12/2023 12:55 PM
50	Hi guys - it's Denise at East Fallowfield Township. I actually filled out and submitted the survey a few weeks ago and I'm just testing it out right now to see if it lets me submit again. There were only two questions that were "required" to be filled out. I'm going to try to submit now thanks!	7/12/2023 10:11 AM
51	Please keep us rural do not want side walks street lights walking or biking paths so all can walk into any neighborhood. I do not want to live in city and all that want city life in a rural community should move to city. If you live the rural life come to E Fallowfield if not look into where you would be most happy	7/12/2023 8:47 AM
52	Some street lights in Doe Roe Farms area would be great.	7/11/2023 6:06 PM
53	Please make the park totally accessible for wheelchairs. A dog park would be a great addition.	7/11/2023 4:56 PM
54	Please contact me for information that you can not also put them in writing on your questionnaire.	7/11/2023 4:41 PM
55	Thank you for your work on this!	7/11/2023 3:26 PM
56	My interest in taking this survey was in the "Open Space" part of the title. There really needs to be a moratorium on new construction in East Fallowfield Township, and all of central and western Chester County. The infrastructure here just cannot handle all the new developements and apartment complexes that are popping up. Local governments may see it as dollar signs, but in the long run it will be very costly.	7/11/2023 12:17 PM
57	It is notice to know that the residents are being asked to provide answers of the day to day things that are needed were they live.	7/11/2023 9:46 AM

58	I feel that so many people take their kids to other townships to play sports and that township gets the money that could be given to out township I feel that youth sports would bring a lot of money in For the township and more people here to appreciate our beautiful township also I would love to see more businesses here but to be honest I feel it is hard to build a business here with people afraid of change!! We need change to make East Fallowfield better and up to the times	7/11/2023 9:24 AM
59	The township is moving in the wrong direction - the joy of being here was the wide open spaces, now it is all about kids and things for them to do - let the parents take them elsewhere to find activities leave this area alone!	7/11/2023 8:59 AM
60	East Fallowfield turning into a Exton-like environment.	7/11/2023 8:56 AM
61	In the past 20 years, 5 major housing developments have been built in a limited area near the eastern limits of EF. But no recreational facilities have been developed to serve the hundreds of people who live here. This side of the township needs to be the focus for new recreational development.	7/11/2023 8:51 AM
62	We moved from Berks County about 5 years ago. We are very pleased with the Parks and Recreation facilities in our area, much better than what we had in Berks	7/11/2023 8:41 AM
63	Dog park would be nice. Don't raise my taxes though.	7/11/2023 8:36 AM
64	Thank you!	7/7/2023 3:21 PM
65	The wooded trails need to be kept maintained with more wood chips. Also, a plan should be in place for flooding of the park area if/when that happens.	6/29/2023 3:20 PM
66	Brook Crossing and Branford Village has an access road dividing these communities. The access road should be extended to the East Fallowfield park walking paths. There is a flat area hidden in the park near 82 that could be a pickle ball or tennis court.	6/26/2023 8:08 PM

Modena Yard Site (Brownfield) Post-Removal Site Control Plan





#### Post-Removal Site Control Plan

Modena Yard Site
East Fallowfield Township
Chester County, Pennsylvania

October 2004 Revision 02

Prepared For Connell Limited Partnership

Andrew F. Diefendorf Senior Consultant

Daniel E. Oman, P.E. Project Manager

RMT, Inc. | Connell Limited Partnership Final Rev. 02 I: WPAAM\PJT-08-00743\17\R000074377-002.DOC



1143 Highland Drive, Suite B Ann Arbor, MI 48108-2237 Telephone (734) 971-7080 Fax (734) 971-9022



### **Post-Removal Site Control Plan**

Modena Yard Site
East Fallowfield Township
Chester County, Pennsylvania

October 2004 Revision 02

Prepared For Connell Limited Partnership

Andrew F. Diefendorf

Senior Consultant

Daniel E. Oman, P.E.

Project Manager





## **Table of Contents**

1.	Intro	duction	1	1
	1.1	Projec	t Background	1
	1.2		se	
2	Cita	\	nance Elements	. 2
2.				
	2.1		ap	
		2.1.1		
		2.1.2	Cap Inspection	3
		2.1.3	Cap Repairs	
		2.1.4	Mowing	
	2.2		on Controls	
		2.2.1	Construction	
		2.2.2	Inspection of Erosion and Sedimentation Controls	
		2.2.3	Erosion and Sedimentation Control Repairs and Measures	
	2.3	Access	s Road	
		2.3.1	Construction	
		2.3.2	Access Road Inspection	6
-		2.3.3	Access Road Repair and Maintenance	7
	2.4	Fencir	ng and Security	
		2.4.1	Construction	
		2.4.2	Fence Inspection	
		2.4.3	Fence Repairs	
	2.5	Culbe	ertson Property Inspection	7
3.	Insp	ection F	Reporting	8
	3.1	Sched	lule	8
	3.2		rt Contents	
4.	Casta	iro Heal	Restrictions	. Q
<b>71</b> .			·	
	4.1		ational Use	
	4.2		tural Limitations	
	4.3	-	bliance with ARARS	
	4.4	Addit	tional Due Care	9
5.	Refe	rences		10

List of Tables Table 2-1	Reclamation Seed Specification
List of Figures Figure 1 Figure 2	Inspection Report Form Site Inspection Plan

## Section 1 Introduction

#### 1.1 Project Background

The Modena Yard Site (Site) was formerly used as a scrap yard and railroad car dismantling facility and is located on an approximate 20-acre parcel situated in the Borough of Modena and East Fallowfield Township in Chester County, Pennsylvania. Luria Brothers operated the site from 1922 to 1984. Connell Limited Partnership (Connell) purchased Luria Brothers in March 1987.

The Pennsylvania Department of Environmental Resources (PADER, currently the Pennsylvania Department of Environmental Protection (PADEP)) and the United States Environmental Protection Agency (USEPA) performed inspections and sampling on the site in 1987, 1988, and 1998. Elevated levels of lead and polychlorinated biphenyls (PCBs) were detected in soil samples obtained from the Site. However, no other contaminants of concern were indicated on-site.

On September 29, 1999, the USEPA signed into effect the Administrative Order by Consent for Removal Response Action (AOC) for the Site (Docket No. III-99-029-DC). The parties to the AOC (USEPA 1999a) are the USEPA and Connell. Pursuant to the AOC, RMT prepared a Response Action Plan (RAP) detailing the response action to be taken at the Modena Site. Based on an Extent of Contamination Study performed by RMT, the RAP identified site remediation activities designed to eliminate the direct contact exposure pathway for soils exceeding clean criteria for PCBs and lead at the Site. These activities included the excavation and grading of contaminated soils and the installation of a 30-inch final cover consisting of a grading layer, geosynthetic clay liner (GCL), a soil layer, and a topsoil layer.

USEPA approved the RAP on April 19, 2001. On August 3, 2001, RMT commenced construction of the 30-inch final cover at the Modena Yard Site. Site construction activities were essentially completed by January 11, 2001. RMT completed some minor construction items and repairs in the spring of 2002 and demobilized from the site on April 26, 2002. The final site inspection was conducted on May 22, 2002.

#### 1.2 Purpose

This Post-Removal Site Control (PRSC) Plan was prepared in response to a request from USEPA to RMT on behalf of Connell, dated June 13, 2002 and modifications dated June 24, 2002 to

prepare a formal supplement to the RAP outlining plans to inspect, repair and maintain the site in the years following remediation. Specific elements of the site to be addressed include:

- The site cap
- Erosion control features
- The access road
- Site fencing
- Culbertson property

The details of each of these elements including the inspection frequency, reporting, and maintenance requirements, are outlined in the following sections of this plan. The inspections will be documented using a prepared reporting form (see Figure 1), a site inspection plan (see Figure 2) and photographs. The original PRSC was submitted to USEPA in July 2004. Revision 01 of the PRSC was prepared to respond to comments received by RMT in a letter dated September 15, 2004 from Michael Welsh, P.E., the Project Coordinator for USEPA.

### Section 2

### Site Maintenance Elements

#### 2.1 Site Cap

#### 2.1.1 Construction

The site cap is the primary environmental design feature at the Modena Yard Site. The cap consists of the following elements from bottom to top:

- Grading Layer: An approximate 6-inch thick grading layer was placed and compacted above the regraded waste material. The grading layer provides a smooth uniform surface to support the geosynthetic clay liner (GCL). The grading layer soil consists of processed material from quartzite screening operations obtained from County Line Quarry, Inc. in Wrightsville, PA.
- Geosynthetic Clay Liner (GCL): A GCL was placed above the grading layer to completely cover the underlying regraded waste material. Bentonite was also placed across the width of the overlap seam between the top and bottom of overlapping liner sheets.
- Cover Soil Layer: A two-foot layer of cover soil was placed above the GCL. The soil is a combination of general fill (non-granular) and topsoil. The material was obtained from a previously undeveloped construction site located in Downington at the northwest corner of the intersection of U.S. Route 30 and Pennsylvania Route 100. Mushroom soil was also used as an admix to the topsoil in select areas on site.
- Vegetative Cover: With the exception of the entrance, access roads, and erosion control areas, the cap has a grassed cover with one of the seed mixtures listed in Table 2-1.

#### 2.1.2 Cap Inspection

The site cap will be inspected semi-annually by a representative of RMT or other person designated by Connell. The capped area will be walked in a series of east-west traverses as shown on Figure 2. The inspector will note maintenance items on the reporting form as shown in Figure 1 including but not limited to:

- Bare spots or stressed vegetation requiring reseeding
- Erosion or gullying of the two-foot cover soil layer
- Erosion through, tearing, or other violation of the GCL

Any areas requiring repair will be flagged in the field and the location indicated on the inspection copy of the site plan. A photo-documentation log of any damaged areas will also be maintained.

#### 2.1.3 Cap Repairs

Any deficiencies in elements of the cap will be repaired within 60 days by patching or replacement of soil and/or GCL materials equivalent in design, performance, and installation to the original construction. Reseeding will use a seed mix similar to that in Table 2-1 as provided by United Horticultural Supply. Reseeding, mulching and fertilization will be accomplished within thirty days of soil placement, but no later than November 1st and no earlier than April 1st to allow for proper germination and maturation. Any patching of the GCL will involve a minimum six-inch overlap of GCL layers and placement of a bentonite seal between the laps.

Table 2-1
Reclamation Seed Specification<sup>1</sup>

20% Fancy Kentucky Bluegrass
30% Archer Perennial Ryegrass
25% Buccaneer Perennial Ryegrass
25% Phantom Perennial Ryegrass
Minimum Guaranteed Purity – 98%
Minimum Guaranteed Germination – 90%

Note 1: Seed to be applied at a rate of 5 pounds per 1,000 square feet

#### 2.1.4 Mowing

The vegetative cover at the site shall be mowed twice each year: once during the period between June 1 to June 30, and once during the period of September 30 to October 30. The objectives will be to control the growth of taproot vegetation and to maintain an environment for the healthy growth of the cover grasses. The fall mowing will be accomplished prior to the fall inspection to allow increased visibility of the soil conditions beneath the vegetation during inspection.

#### 2.2 Erosion Controls

#### 2.2.1 Construction

Erosion control features on site consist of shoreline protection along Brandywine Creek and drainage swales across and around the capped area:

- Shoreline Protection: Erosion controls along the toe of the slope that terminates into the Brandywine Creek consist of a Pyramat erosion control blanket and riprap. An 8-foot wide apron of Pyramat was laid and stapled along the slope of the embankment of Brandywine Creek. R-5 stone (8-inch to 12-inch material) was placed from the lower edge of the Pyramat toe of the slope into the Brandywine Creek. R-4 stone (4-inch to 8-inch material) was then placed behind the R-5 stone over the Pyramat such that at least 50% of the Pyramat was reinforced with riprap.
- Storm Water Drainage Swales: Two drainage swales were constructed at the Site to convey storm water runoff (see Figure 2). One swale is parallel to the north property line and is located in the eastern section of the Site). This swale conveys storm water from a 24 or 18 inch corrugated metal pipe (CMP) to the creek. The CMP conveys runoff from the north to south side of Mortonville Road. The swale is covered with geotextile fabric and lined with riprap. The second swale is located parallel to the west property line and conveys storm water from a culvert under Mortonville Road from the northwest corner of the site south to the creek.
- Buried Storm Drain (Culvert): Early in 2003, a post-removal inspection revealed a water boil beneath a capped area of the site caused by upwelling from a truncated and buried concrete-lined steel storm drain. In July 2003, a 60-foot long 24-inch diameter polyethylene drain pipe extension was coupled to the storm drain and installed to a discharge at Brandywine Creek. The pipe was backfilled, the GCL liner patched, and vegetative cover re-established over the pipe excavation.

#### 2.2.2 Inspection of Erosion and Sedimentation Controls

Erosion controls will be inspected semi-annually, simultaneous with the cap inspection, unless otherwise noted below. The inspector will photo-document and note maintenance items on the reporting form as shown in Figure 1 including but not limited to:

- Failures in the riprap pavement
- Damaged geotextile and Pyramat sections
- Areas of excessive soil erosion and or sediment loss or deposition
- Blockage of drainage swales or CMPs with debris or excess soil buildup
- Area of buried storm drain extension for evidence of upwelling from beneath cap (performed at least once annually during a rainfall or snow-melt event)

Any areas requiring repair will be flagged in the field and the location indicated the inspection copy of the site plan.

#### 2.2.3 Erosion and Sedimentation Control Repairs and Measures

The following deficiencies in elements of the erosion and sedimentation control system will be repaired within 60 days:

- Elements of the drainage swales or shoreline protection will be repaired within 60 days by patching or replacement of geotextile, riprap, or Pyramat materials equivalent in design, performance and installation to the original construction.
- Areas exhibiting excessive delivery of sediment from the cap surface to Brandywine Creek will be controlled by the installation of temporary silt fencing until cap repairs have been successfully accomplished and proper vegetation established.
- Any debris blocking CMPs or swales will be removed and disposed off site.
- Any area of upwelling of storm water in the vicinity of the buried storm drain will be excavated and repaired and the overlying liner and cover restored, as outlined in the first bullet of this subsection.

#### 2.3 Access Road

#### 2.3.1 Construction

Entrance to the site from Mortonville Road is controlled by the main entrance gate (see Figure 2). This entrance was stabilized using processed aggregate and dense graded aggregate meeting Pennsylvania Department of Transportation (PENNDOT) specifications. The site access road was constructed by placing geotextile fabric overlain by an approximate 8-inch thick lift of crushed aggregate (PENNDOT #3 Stone). An approximate 4-inch thick lift of dense graded aggregate base material (PENNDOT #2A Modified) was placed over the crushed aggregate to provide a stabilizing and leveling surface.

#### 2.3.2 Access Road Inspection

Simultaneous to inspection of the cap, the inspector will evaluate the access road for signs of erosion, differential settlement, and excessive roughness. Areas of erosion will be located on the site inspection plan, photo-documented, and noted on the inspection form for future repair.

#### 2.3.3 Access Road Repair and Maintenance

The access road will be maintained to allow site access and to limit the potential for the road to act as a surface-water runoff route. Any erosion of the access road, differential settlement, or excessive roughness will be repaired within 60 days of identification by the placement and grading of dense graded aggregate base material meeting the requirements of PENNDOT #2A, modified.

#### 2.4 Fencing and Security

#### 2.4.1 Construction

The perimeter chain-link fence was placed along the north and west property lines to provide permanent access control (see Figure 2).

#### 2.4.2 Fence Inspection

Simultaneous to each semi-annual inspection the inspector will walk the perimeter of the fence to identify signs of damage or breaches in security. Any breaches or damaged areas will be flagged and photo-documented, and the location noted on the site inspection plan. The gates will be checked for soundness and function and the presence of locks will be verified. The nature of any required repairs will be noted on the inspection report form.

The inspector will also look for any indication of unauthorized vehicular entry to the site. The inspector's will recommend in the inspection report any enhancements to security to stop unauthorized vehicular entry.

#### 2.4.3 Fence Repairs

All fence repairs will be initiated within 30 days.

#### 2.5 Culbertson Property Inspection

Some excavation of waste materials and the installation of a cap were performed on the eastern edge of the Culbertson property. Simultaneous to inspection of other site elements along the western portion of the site the inspector will observe the Culbertson property from the Modena Yard Site and will provide general observations about the condition of the cap. The inspector will also assess the condition of the three trees planted along the eastern boundary of the Culbertson property. Any deficiencies will be photo documented and noted on the reporting form (Figure 1). Any construction related repairs at the Culbertson property would require prior written approval from the landowner.

# Section 3 Inspection Reporting

#### 3.1 Schedule

Inspections will be carried out semi-annually; with a spring inspection being performed between March 31 and April 30 and a fall inspection being conducted between September 30 and October 31 after the site has been mowed. One of these inspections will be performed during a rainfall or snow-melt event to evaluate the proper functioning of the drainage swales and the existing storm drain beneath the cap. Within thirty days of the inspection, RMT will submit to the USEPA Region III on behalf of Connell a *Site Inspection Report*. These semi-annual inspections should occur for a period of no fewer than 5 years. At the end of 5 years, Connell may request that EPA reduce the frequency to one required inspection per year. If after 5 years, the frequency of inspections is reduced to once per year, any annual inspection should be conducted during a rainfall or snow-melt event to evaluate the proper functioning of the drainage swales and the existing storm drain beneath the cap.

#### 3.2 Report Contents

The report will be comprised of a brief summary letter of the inspection with a completed report form attached (see Figure 1), a hand marked site plan indicating the location of areas to be repaired, and a photographic log of site photos taken during the inspection. The base for the site plan will be a copy of the Site Inspection Plan exhibited herein as Figure 2. The contents of the Site Inspection Report will include inspection of those items listed in Section 2 with recommended actions for approval by USEPA. The report and will also summarize any corrective actions taken during the previous quarter.

# Section 4 Future Use Restrictions

#### 4.1 Recreational Use

In the event that USEPA removes restrictions for use of the property by Connell or any other party through agreement, lease or transfer of the property, the use of the property will be limited to recreational purposes and additional due care measures as outlined below will be required.

#### 4.2 Structural Limitations

Placement of permanent structures or grading to provide more level surfaces may not occur any closure than within one foot of the GCL cap. This essentially requires that leveling courses, foundation sub-bases, utilities, and other structural elements must be placed above the granular soil layer immediately above the GCL.

The top vegetative layer may be replaced with an optional vegetated layer to support grasses appropriate to a particular sports playing field needs, however the protective soil layer above the GCL should not be removed.

No structures or structural fill should be placed that will exacerbate runoff or result in erosion of the cap, or blockage of swales, drainage ways or culverts.

Placement of backstops, fencing and other features requiring installation of posts must be completed in fill material above the GCL, and in any event should not penetrate closer than within one foot of the GCL or Pyramat layers.

#### 4.3 Compliance with ARARS

Any construction or filling within the floodplain or floodway must comply with state and local standards. Prior to conducting any filling within the floodplain or floodway, approvals shall be obtained from the Borough of Modena and/or East Fallowfield Township.

#### 4.4 Additional Due Care

In the event that the GCL or Pyramat must be repaired or penetrated, the person(s) or contractor performing that work must have appropriate OSHA approved 40-hour hazardous worker training and be fully informed of the hazards presented by the contaminated materials buried beneath the cap. Transfer of the property or its use will not alleviate the user from the responsibility of conducting inspections and maintenance as provided within this plan.

# Section 5 References

- RMT 1999a, Response Action Plan, Modena Yard Site, Chester County, Pennsylvania, October 25, 1999.
- RMT 1999b, Response Action Plan (Revision 1), Modena Yard Site, Chester County, Pennsylvania, December 1, 1999.
- RMT 2000a, Site Characterization Report and Response Action Workplan, Modena Yard Site, Chester County, Pennsylvania, March 2000.
- RMT 2000b, Revisions to Site Characterization Report and Response Action Workplan, Modena Yard Site, Chester County, Pennsylvania, May 2000.
- RMT 2000c, Workplan Addendum No. 1 to Response Action Plan, Modena Yard Site, Chester County, Pennsylvania, June 27, 2000.
- RMT 2000d, Addendum No. 1 to Site Characterization Report and Response Action Work Plan, Modena Yard Site, Chester County, Pennsylvania, September 21, 2000.
- RMT 2000e, Workplan Addendum No. 2 to Response Action Plan, Modena Yard Site, Chester County, Pennsylvania, September 22, 2000
- RMT 2001a, Addendum No. 2 to Site Characterization Report and Response Action Work Plan, Modena Yard Site, Chester County, Pennsylvania, January 5, 2001.
- RMT 2001b, Revisions to Addendum No. 2 to Site Characterization Report and Response Action Work Plan, Modena Yard Site, Chester County, Pennsylvania, February 5, 2001.
- RMT 2001c, Amended Response Action Workplan for Cleanup Action, Modena Yard Site, Chester County, Pennsylvania, April, 2001.
- RMT 2001d, Erosion and Sedimentation Control Plan, Modena Yard Site, Chester County, Pennsylvania, July, 2001.
- RMT 2002, Cleanup Action Construction Final Report, Modena Yard Site, Chester County, Pennsylvania, July 2002.
- USEPA 1999a, Administrative Order of Consent, September 29, 1999.

- USEPA 2000a, Letter of Request for further delineation of extent of contamination, June 2, 2000.
- USEPA 2000b, Letter of Request for additional sampling on south and western portions on site, July 18, 2000
- USEPA 2000c, Letter of Approval for Workplan Addendum No. 1 to Response Action Plan, Modena Yard Site, Chester County, Pennsylvania, October 6, 2000.
- USEPA 2000d, Review Comment Response to RMT's June 14, 2000 response letter, July 18, 2000.
- USEPA 2000e, Approval Letter for Workplan Addendum No. 2 to Response Action Plan, Modena Yard Site, Chester County, Pennsylvania, October 6, 2000.
- USEPA 2001a, Review Comment Letter on Addendum No. 2 to Site Characterization Report and Response Action Workplan, Modena Yard Site, Chester County, January 30, 2001.
- USEPA 2001b, Letter of Approval for Addendum No. 2 to Site Characterization Report.
- USEPA 2004, Review Comment Letter on the Post-Removal Site Control (PRSC) Plan, Modena Yard Site, Chester County, Pennsylvania, September 15, 2004.

## Community Benchmarking Matrices

		Communit	Community Benchmarking	g - Existing Facil	- Existing Facilities (East Fallowfield 2020 Population)	wfield 2020 Pop	ulation)			
	East Fallowfield Township, Chester County (2020)	Upper Milford Township, Lehigh County (2020)	London Grove Township, Chester County (2020)	Providence Township, Lancaster County (2020)	North Coventry Township, Chester County (2020)	South Hanover Township, Dauphin County (2020)	Union Township, Hunterdon County, NJ (2020)	Benchmark Municipalities Average (2020)	East Fallowfield Difference from Average	East Fallowfield Difference from Maximum
Population	7,626	7,777	8,797	6,995	8,441	7,209	6,507	7,621	5	-1,171
Area (Sq. Miles)	15.61	18.01	17.25	20.01	13.65	11.40	20.63	16.83	-1.22	-5.02
2020 Pop. Density per Sq. Mile	489	432	510	350	618	632	315	476	12	-144
Number of Parks	1	5	1	1	4	9	3	3	-2	-5
Acres of Parkland	104.72	62.90	125.00	256.00	730.47	107.62	494.88	296.15	-191.43	-625.75
Facility										
Baseball / Softball / T-Ball	0	3	0	0	3	8	4	3	-3	8-
Playgrounds	1	3	1	0		7	1	3	-2	9-
Soccer	0	2	0	0			4	2		-5
Volleyball	0	5	0	0	1	0	0	1	-1	-5
Biking / Hiking Trail / Walking Track	1	5	1	1	2	3	2	2	-1	-4
Tennis	0	3	0	0		0	0	1	-1	-3
Multipurpose Field	0	1	0	0	3	1	0	1	-1	.3
Basketball	0	2	0	0	2	1	0	1	-1	-2
Pavilion / Rental Space	2	3	1	0	3	4	1	2	0	-2
Fishing	0	0	0	0	2	0	0	0	0	-2
Disc Golf	0	0	0				0	0		-1
Dog Park	0	0	1		0		0			-1
Boat/Raft Launch	0	0	0				0	0		-1
Community Garden	0	0	τ	0		0	0	0		-1
Football	0	0	0	0	0		0	0		0
Pool	0	0	0	0			0	0	0	0
Pickleball court	0	0	0	0				0		0
Tennis/Pickleball combo court	0	0	0	0	0	0	0	0	0	0
Skate Park	0	0	0	0			0	0		0
Street Hockey / Ice Skating	0	0	0	0	0	0	0	0	0	0
Amphitheater	0	0	0	0			0	0		0
Community Center	0	0	0	0	0		0	0		0
Recreation Center	0	0	0	0					0	0
Gaga Ball	0	0	0	0			0	0		0
Median Income (2021)	115,484	98,588	143,597	71,420	84,236	100,787	109,130	103,320	12,164	-28,113

		Communit	Community Benchmarking	g - Existing Facili	ities (East Fallo	- Existing Facilities (East Fallowfield 2045 Population)	ulation)			
	East Fallowfield Township, Chester	East Bradford Township, Chester	Willistown Township, Chester	Lower Swatara Township, Dauphin	Worcester Township,	Upper Leacock Township, Lancaster	Chesterfield Township,	Benchmark Municipalities	East Fallowfield Difference from	East Fallowfield Difference from
	County (2045)	County (2020)	County (2020)	County (2020)	Montgomery County (2020)		Burlington County, NJ (2020)	Average (2020)	Average	Maximum
Population	692'6	10,339	11,273	9,531	10,317	8,921	9,422	2)66	-198	-1,504
Area (Sq. Miles)	15.61	18.2	18.27	14.81	16.22	18.24	21.45	17.87	-2.26	-5.84
2045 Pop. Density per Sq. Mile	626	568	617	644	989	489	439	266	09	-18
Number of Parks	1	22	9	9	3	3	4	7	9-	-21
Acres of Parkland	104.72	1,478.60	292.66	49.50	100.61	21.79	107.28	341.74	-237.02	-1373.88
Facility										
Biking / Hiking Trail / Walking Track	1	17	1		5	2	4	9	-5	-16
Baseball / Softball	0	3	7		9	1	4	4	<b>7</b> -	9-
Playgrounds	1	1	3	2	2	2	2	3	-5	-9
Multipurpose Field	0	2	2		5	0	1	2	-5	-5
Basketball	0	1	1	4	2	3	1	2	-5	-4
Tennis	0	1	0		3		4	2	-5	-4
Fishing	0	5	0		0	0	0	1	-1	-5
Soccer	0	0	0		0		4	1	-1	-4
Pool	0	0	0		0		0	1	-1	-3
Tennis/Pickleball combo court	0	2	0		0	2	0	1	1-	-2
Community Garden	0	2	1		0		0	1	1-	-2
Volleyball	0	1			0		1	1	1-	-1
Boat/Raft Launch	0	2			0	0	0	0		-2
Disc Golf	0	1	0	0			0			-1
Gaga Ball	0	1			0	0	0	0		-1
Dog Park	0	0			0		1	0		-1
Amphitheater	0	1	0		0		0	0		-1
Football	0	0			0		0	0		0
Pickleball court	0	0			0		0	0		0
Skate Park	0	0	0		0	0	0	0		0
Street Hockey / Ice Skating	0	0	0		0		0	0		0
Community Center	0	0			0		0	0		0
Recreation Center	0	0	0		0	0	0	0		0
Pavilion / Rental Space	2	1					0	1	1	0
Median Income (2021)	115,484	136,957	144,926	81,880	140,063	608'99	120,515	115,233	251	-29,442